# STATISTICAL ANALYSIS CENTER



# 1988 CROME DO ALABAMA

STATE OF ALABAMA CRIMINAL JUSTICE INFORMATION CENTER LARRY WRIGHT

Director

# ALABAMA CRIMINAL JUSTICE INFORMATION CENTER

1

1988 CRIME IN ALABAMA

ALABAMA CRIMINAL JUSTICE INFORMATION CENTER LARRY WRIGHT DIRECTOR

#### CRIME IN ALABAMA

A summary of the nature and extent of the crimes reported by local criminal justice agencies in Alabama. This report is produced annually by the Alabama Criminal Justice Information Center (ACJIC).

Larry Wright, Director

#### ALABAMA CRIMINAL JUSTICE INFORMATION CENTER

Uniform Crime Reporting Division - Ron Holt, Manager

Quality Control Section: Data Entry:

Sheryl Edmonds Geneva Phillips Jan Power Betty Roberts Fred Rutland Naomi Wallace

Gayle Bowen Bobby Curenton Sara Garrison Cherie Howitz Sherry Meeks Cheryl Moore Edna Wheeler

Programming Support:

Tal Wright Linda Gulley Published By

The

ALABAMA CRIMINAL JUSTICE INFORMATION CENTER

Larry Wright, Director

Statistical Analysis Center Therese Ford, Director

> Publishing Assistant: Sheila Hughes

Printed By: Auburn University Print Service

à.

# ALABAMA CRIMINAL JUSTICE INFORMATION CENTER



#### A MESSAGE FROM THE DIRECTOR:

The 1988 Crine in Alabama report is the thirteenth annual report published by the Alabama Criminal Justice Information Center (ACJIC). This report concentrates on the major index offenses reported to the Uniform Crime Reporting program (UCR) by the state's law enforcement agencies for calendar year 1988.

The crime statistics presented in this report are compiled for the state, Alabama's nine Metropolitan Statistical Areas (MSA's), Sheriffs' Offices, Municipal Police Departments and Campus Police. UCR data deals with criminal activity in a specific geographical area rather than with law enforcement agencies' activities; therefore, it should not be used to evaluate or compare one agency with another. UCR is only one aspect of the activities and responsibilities of the law enforcement community.

We hope this report will provide a comprehensive picture of crime in our state during 1988. Requests for additional information may be directed to this office, 858 South Court Street, Montgomery, Alabama 36130; Telephone (205) 832-4930.

Sincerely,

Nerry and

Larry Wright

858 SOUTH COURT STREET Montgomery, Alabama 36130

832-4930

### DEDICATION

This report is dedicated to Alabama's law enforcement officers who protect and defend the citizens of this state.

In particular, we would like to honor the memory of Alabama's peace officers who lost their lives in the line of duty in 1988.

May 9, 1988

Bobby E. Rawlson Dale County Sheriff's Department

May 12, 1988

Steven Ticer Florence Police Department

September 17, 1988

Donald Cokeroft Jefferson County Sheriff's Department

# TABLE OF CONTENTS

LETTER FROM THE DIRECTOR DEDICATION PREFACE.....i COUNTY DATA.....101 METROPOLITAN STATISTICAL AREAS......116 APPENDIX A (Crime by County Report).....151 

# PREFACE

The 1988 Crime in Alabama report is intended to inform law enforcement officials and private citizens of criminal and law enforcement activity in Alabama. Since the UCR offense and arrest data are the basis of this report, it must be noted that other factors affecting crime are not measured by UCR, such as, age, sex, and race of the population, economic conditions of the area, transient population, culture, education, climate, attitudes of the victims toward crime and police, and crime reporting practices of the citizens. Therefore, it is difficult to draw conclusions or make valid comparisons between various jurisdictions by using only the crime and arrest data in this book. The data in this book are used for analyzing crime problems inherent in the criminal justice system and as a foundation for planning and budgeting.

Geographic areas covered in this report include the State of Alabama, Metropolitan Statistical Areas (MSA's), county and city strata. A 1988 Crime by County report is contained in Appendix A.

We would like to extend our appreciation to law enforcement agencies—sheriff's departments, municipal police departments, and campus police--for their cooperation in the UCR program.

i

### INTRODUCTION

In October of 1975, Act 872 passed both houses of the Alabama Legislature creating and establishing the Alabama Criminal Justice Information Center (ACJIC) which is commissioned to collect, store, retrieve, analyze, and disseminate criminal justice data. Inherent in ACJIC is a "uniform crime reporting system for the periodic collection and analysis of crimes reported to any and all criminal justice agencies within the state." (Act 872, Section 9, 1975)

With the passage of this bill, mandatory reporting was required of law enforcement agencies in Alabama. Prior to 1976, law enforcement agencies participated in the FBI's Uniform Crime Reporting Program (UCR) on a voluntary basis. Since mandatory submission, there has been a 185% increase in UCR reporting.

Alabama's UCR program functions in accordance with FBI standards of operation, i.e., a uniform data collection device and quality control procedures which provide viable crime statistics for accurate indication of crime and crime trends.

ACJIC implemented an incident-based reporting system as an alternative to UCR summary reporting in 1977. This Incident-Based Reporting (IBR) System also provides a self-contained internal recordkeeping system for the agency.

IBR is a voluntary system with 85% of Alabama's agencies participating. This reporting program is more detailed providing greater potential for services, analyses, and resource studies by both the individual agency's crime analysis units and ACJIC.

In 1986, ACJIC organized a 32-person UCR Committee to review the IBR report forms. This committee was made up of law enforcement personnel from small, medium and large police departments and sheriff's departments, computerized agencies, the FBI, and the Bureau of Justice Statistics (BJS). The committee reviewed and analyzed the ten year old forms and decided that enhancements were needed. The IBR report forms were re-designed with input from Alabama's local agencies.

Alabama's law enforcement agencies are supplied with monthly reporting forms, either UCR summary or IBR forms by ACJIC's Technical Assistance field staff who are also made available to the reporting agencies to help answer any questions which may arise regarding forms, crime classifications, and clearance data. The Technical Assistants are also responsible for training law enforcement personnel and maintaining the quality of information for output to the criminal justice system. When the UCR summaries or incident reports are returned to ACJIC, they are reviewed for accuracy by the quality control section of UCR. Then, the Alabama UCR program furnishes the contributing agencies and the FBI with monthly data for their verification and review process.

Alabama's law enforcement community can be proud of the progress made in the incident reporting program. Because of the support and dedication of our law enforcement Alabama is one of the states leading the way for a national IBR system.

## CRIME AND ARREST DATA

Valid crime data can provide a solid foundation for statistical analyses, management-oriented analyses and crime breakdowns. These analyses can then aid local police departments in laying out patrol districts, assigning patrol units, and designating community education programs.

Data used in this report are provided by the Uniform Crime Reporting section (UCR) of the Alabama Criminal Justice Information Center (ACJIC). ACJIC's UCR section is the depository for reported offenses and has the responsibility of collecting and disseminating crime data.

In 1988, approximately 300 agencies reported known offenses to Alabama's UCR; 92% of Alabama's law enforcement agencies submitted Incident Reports and 8% returned UCR Summaries.

Through a mandate of Congress, Arson is counted as a Part I Offense. So as not to distort crime trends in Total and Property Crime indices, Arson totals will not be included in these sections but will be included in a separate section following property crimes.

Crime data are obtained from the Part I Index of Offenses submitted by law enforcement agencies to Alabama's UCR program. These Part I Offenses are divided into Violent Crime and Property Crimes.

Violent Crimes include Homicide, Rape, Robbery, and Assault. These crimes are considered violent inasmuch as they are offenses perpetrated against a person(s) with a high risk or injury or death to the victim(s).

Property Crimes are comprised of Burglary, Larceny, Motor Vehicle Theft, and Arson\*. Property or Non-Violent Crimes lack the aspect of force and/or bodily harm to the victim(s).

Clearance and arrest data are also reported to Alabama's UCR. A crime is considered cleared, either by arrest or by exceptional means, when enough evidence is found to charge a suspect and take him/her into custody. It is conceivable that one arrest could clear several offenses or that several arrests could clear one offense. The <u>clearance rate</u> is achieved by taking the number of clearances over the number of crimes reported,

> CLEARANCES = CLEARANCE RATE REPORTED CRIME

\*A separate section on Arson will be included in this report.

This report is a composite picture of crime and law enforcement activity in Alabama for 1988. It provides a breakdown for the State, the State's nine Metropolitan Statistical Areas (MSA's) and localities participating in the UCR program.

The report concentrates on the Index Crime of the FBI's Part I Offenses and offers tabular and narrative formats for comparisons, trends, rates, and percent changes.

# DEFINITION OF TERMS

- Adult the UCR system defines adults as 18 years of age and over.
- Arrest a measure of law enforcement activity by which an individual is detained in legal custody.
- Arson willful or malicious burning with or without intent to defraud, includes attempts. (Through a Congressional mandate, 1979 was the first year arson was counted as a Part I offense.) Arson is divided into the following categories:

#### Structural

Single occupancy residential - houses, townhouses, duplexes, etc. Other residential - apartments, tenements, hotels, motels, dormitories, boarding houses, etc. Storage - barns, garages, warehouses, etc. Industrial/manufacturing. Other commercial - stores, restaurants, offices, etc. Community/public - churches, jails, schools, colleges, hospitals, etc. All other structures - outbuildings, monuments, buildings under construction, etc.

#### Mobile

Motor vehicles - automobiles, trucks, buses, motorcycles, etc. Other mobile property - trailers, recreational vehicles, airplanes, boats, etc. Other - crops, timber, fences, signs, etc.

- Assault the unlawful attack by one person upon another for the purpose of inflicting severe bodily injury, including attempts. Attempted homicide is listed as an assault.
- Burglary unlawful entry of a structure to commit a felony or theft.
- Central city a city with at least 50,000 residents.

City strata - a breakdown of cities according to population.

| Clearance -                 | a measure of law enforcement activity which shows that<br>a crime has been solved for crime reporting purposes<br>either by the arrest of a suspect or by exceptional<br>means. Exceptional means provides a solution to a<br>crime when there is enough evidence to place a formal<br>charge against an offender, but some element beyond law<br>enforcement control precludes an actual arrest. It is<br>possible for one arrest to clear more than one offense. |
|-----------------------------|--|
| Clearance rate -            | the clearance rate is achieved by taking the number of clearances over the number of crimes reported.  |
| Crime rate -                | a measure of criminal activity which shows the number of crimes reported per 100,000 residents.  |
| Criminal<br>activity -      | measured by reported crimes, trends, rates.  |
| Forcible<br>entry -         | offenses in which force of any kind is used to unlawfully<br>enter a structure for the purpose of committing a theft<br>or felony.   |
| Hierarchy<br>of             |  |
| Offenses -                  | whenever more than one offense is committed<br>simultaneously, the most severe offense is reported to<br>UCR. The exception is arson which is always reported<br>along with the most serious offense.  |
| Homicide -                  | the willful killing of another as based on police investigation.   |
| Incident-Based<br>Reporting |  |
| System -                    | a voluntary crime reporting system developed by ACJIC as an alternative to the UCR Summary.  |
| Juveniles -                 | the UCR system defines juveniles as males and females 17 years of age and younger.   |
| Larceny -                   | unlawful taking or stealing of property or articles<br>without the use of force, violence or fraud, i.e., pocket<br>picking, purse snatching, shoplifting, theft from coin-<br>operated machines, etc.   |

Law enforcement activity - police activity as measured by clearances and arrests. Minimal injury personal injury involving abrasions, minor lacerations requiring no more than usual first-aid treatment. Motor vehicles - automobiles, trucks, buses, motorcycles, etc. Motor vehicle unlawful taking or stealing of a motor vehicle, including theft attempts. Nonresidence - any structure used for purposes other than a residence. Part I Index a category of UCR offenses deemed more serious and/or Crimes most frequent. The Part I Index Crimes include homicide, rape, robbery, aggravated assault, burglary, larceny, motor vehicle theft, and arson. Part IT Offenses - a category of UCR offenses which include: Other assaults - non-aggravated assaults. Forgery and counterfeiting - making, altering, uttering, or possessing with intent to defraud, anything false which is made to appear true, includes attempts. Fraud - fraudulent conversion and obtaining money or property by false pretenses. Embezzlement - misappropriation or misapplication of money or property entrusted to one's care, custody, or control. Stolen property - buying, receiving, and possessing stolen property, includes attempts. Vandalism - willful or malicious destruction, injury, disfigurement or defacement of property without the consent of the owner or person having custody or control.

#### Part II Offenses (cont'd)

<u>Weapons</u> - all violations of regulations or statutes controlling the carrying, using, possessing, furnishing and manufacturing of deadly weapons or silencers, includes attempts.

Prostitution and commercialized vice - sex offenses of a commercial nature.

Sex offenses (other than rape, prostitution, and commercialized vice) - statutory rape, offenses against chastity, common decency, morals, etc.

<u>Narcotic drug laws</u> - offenses relating to narcotics, i.e., possession, sale, use, growing and manufacturing of narcotic drugs.

<u>Gambling</u> - promoting, permitting, or engaging in illegal gambling.

Offenses against the family and children - non-support, neglect, desertion, or abuse of family and children.

Driving under the influence - driving or operating any motor vehicle or common carrier while drunk or under the influence of liquor or narcotics.

Liquor laws - violations of state or local liquor laws.

Drunkenness - drunkenness or intoxication.

Disorderly conduct - breach of the peace.

Vagrancy - begging, loitering, etc.

All other offenses - all violations of state or local laws, excepting categories mentioned above, Part I Offenses, and traffic violations. Including, but not limited to bigamy, blackmail, bribery, contempt of court, discrimination, perjury, possession and/or sale of obscene material, quarantine violations, etc.

#### Property

- Crimes (non-violent crimes) index crimes which lack the aspect of force and/or bodily harm to the victim(s). Included in this category are burglary, larceny, motor vehicle theft, and arson.
- Recovery finding stolen property. It should be noted that a recovered article does not clear a crime, although the owner is reunited with his property a crime was committed and a suspect must be taken into custody to clear the offense.

Reported

Crimes - crimes reported to law enforcement officials.

NOTE: In this report, only those offenses which prove to be actual offenses are used. Those cases which have been deemed <u>unfounded</u> are excluded from the crime totals. (It should be mentioned that a change in reporting on the part of victims can effect an increase or a decrease for certain crimes.)

- Residence any dwelling structure used for human habitation.
- Robbery stealing or taking anything from the care, custody, or control of a person, in his presence, by force or by threat of force, including attempts. Robbery is broken down into seven categories:
  - Highway robberies occurring on the streets, in alleys, outside of structures.
  - Commercial house hotels, motels, lodging houses, loan companies.
  - Gas or service stations sell gasoline and related products.
  - \* **Convenience stores** neighborhood stores which specialize in the sale of consumable items.
  - Residence robberies occurring in a dwelling or on the premises.
  - \* Banking establishments banks, savings & loan institutions, credit unions, etc.
  - Miscellaneous churches, temples, schools, union halls, government buildings, public transit systems, etc.

| Serious                                   |   |
|---|---|
| injury -                                  | personal injury is considered serious if there<br>are broken bones, internal injuries, or if<br>stitches are required.  |
| SMSA -                                    | (Standard Metropolitan Statistical Area) - a county or<br>contiguous counties which contain at least one city of<br>50,000 inhabitants or more, or "twin cities" with a<br>combined population of at least 50,000.  |
| Uniform<br>Crime                          |   |
| Reports -                                 | standardized reporting forms used by law<br>enforcement officials to report criminal activity<br>within their jurisdiction.   |
| Uniform<br>Crime<br>Reporting<br>System - | is the depository of the Uniform Crime Reports<br>and Incident Reporting forms and provides for the<br>collection and dissemination of crime data.  |
| Unlawful                                  |   |
| entry -                                   | involves no force and is achieved by use of an<br>unlocked door or window. The element of trespass<br>is essential.   |
| Urbanized<br>areas —                      | incorporated or unincorporated places of 2500 or more inhabitants.  |
| Violent<br>Crimes -                       | index crimes which are offenses perpetrated<br>against a person (or persons) with a high risk of<br>injury or death to the victim. Crimes included<br>in this category are homicide, rape, robbery, and<br>assault. |

# TOTAL INDEX CRIME

Total Index Crime is comprised of the Part I Offenses: Homicide, Rape, Robbery, Assault, Burglary, Larceny, Motor Vehicle Theft, and Arson.\* Both offense and arrest data are collected for Part I crime.

#### \* \* \* \* \* \* \* \* \*

#### ALABAMA CRIME - 1988 SUMMARY OFFENSE DATA

\*There were 177,309 crimes reported in 1988, a .3% increase over 1987.

\*The crime rate for the state was 4296.3 per 100,000 inhabitants.

\*On a daily average, there were 486 Part I offenses reported.

\*The total property value stolen in 1988 was \$146,562,837; 31% was recovered.

\*There were 322 Law Enforcement Officers assaulted in 1988. On the average, almost one officer was assaulted per day in 1988. <u>30%</u> received serious injuries and 70% received minimal or no injuries.

<sup>\*</sup>In order to keep crime statistics meaningful, Arson data will not be included in Part I totals or Property Crime totals. A separate section on Arson is included in this report.

RATE/100,000 PERCENT NUMBER OF PERCENT YEAR OFFENSES CHANGE POPULATION CHANGE OFFENSES -48 152919 -48 3995.6 1984 TOTAL -28 156241 +2% 3915.8 1985 4167.1 +6% 1986 168711 +8% +78 +5% 4444.8 1987 176865 4296.3 -38 +.38 177309 1988 -5% -5% 3554.2 1984 136024 PROPERTY -38 1985 138132 +28 3462.0 +68 3623.3 +5% 1986 146695 +78 1987 154656 +5% 3886.7 -38 3768.7 1988 155535 +18 441.4 +48 16895 +48 1984 VIOLENT 453.9 +38 +78 1985 18109 543.8 +20% 22016 +22% 1986 1987 22209 +18 558.1 +38 -5% 527.6 1988 21774 -28 9.6 +28 +28 1984 367 HOMICIDE 9.7 +18 389 +6% 1985 398 +38 9.8 +18 1986 -38 9.5 1987 378 -58 -38 9.3 1988 382 +18 49.3 +78 1984 982 +78 RAPE \* 1070 +98 51.6 +5% 1985 1986 1122 +5% 53.3 +38 +18 1109 -18 53.6 1987 54.1 +18 1988 1161 +5% 99.1 -28 3791 -28 ROBBERY 1984 105.2 +6% 4196 +118 1985 1986 4451 +6% 109.9 +48 +3% 4510 +18 113.3 1987 111.2 -28 1988 4588 +28 +6% +6% 307.2 11755 ASSAULT 1984 312.1 +28 12454 +6% 1985 +278 1986 16045 +29% 396.3 407.4 +38 1987 16212 +18 379.0 -78 1988 15643 -48 -68 39237 -68 1025.2 1984 BURGLARY 1985 40981 +48 1027.1 08 +118 1127.0 +10% 1986 45629 1196.1 +6% 1987 47595 +48 1163.7 -38 48026 +5% 1988 -6% 2289.0 -6% 1984 87602 LARCENY -5% 2177.7 1985 86892 -18 2236.3 +38 90540 +48 1986 +98 +78 2427.1 96576 1987 2354.3 -38 97160 +18 1988 +28 240.0 1984 9185 +28 MVT +78 +12% 257.1 1985 10259 10526 +38 260.0 +18 1986 10485 263.5 +18 1987 -5% 250.8 1988 10349 -18

#### STATE OF ALABAMA CRIME TRENDS 1984 - 1988

\* RAPE RATES ARE BASED ON FEMALE POPULATION.

# MONTHLY TREND OF OFFENSES

| MONTH     | TOTAL | VIOLENT | PROPERTY |
|-----------|-------|---------|----------|
| JANUARY   | 14138 | 1593    | 12545    |
| FEBRUARY  | 13343 | 1554    | 11789    |
| MARCH     | 13642 | 1658    | 11984    |
| APRIL     | 12931 | 1792    | 11139    |
| MAY       | 13897 | 1853    | 12044    |
| JUNE      | 14868 | 2012    | 12856    |
| JULY      | 16658 | 2200    | 14458    |
| AUGUST    | 17883 | 2188    | 15695    |
| SEPTEMBER | 16260 | 2091    | 14169    |
| OCTOBER   | 14558 | 1673    | 12885    |
| NOVEMBER  | 14524 | 1528    | 12996    |
| DECEMBER  | 14607 | 1632    | 12975    |

#### OFFENSES & CLEARANCES

#### 

|          | OFFENSE | CLEARANCE | CLEARANCE RATE |
|----------|---------|-----------|----------------|
| TOTAL    | 177,309 | 44,997    | 25%            |
| Property | 155,535 | 33,234    | 21%            |
| Violent  | 21,774  | 11,763    | 548            |
| Homicide | 382     | 307       | 80%            |
| Rape     | 1,161   | 712       | 61%            |
| Robbery  | 4,588   | 1,614     | 35%            |
| Assault  | 15,643  | 9,130     | 58%            |
| Burglary | 48,026  | 8,002     | 178            |
| Larceny  | 97,160  | 22,832    | 23%            |
| MVT      | 10,349  | 2,400     | 23%            |

#### Clearance and Arrest Data

\*There were 44,997 clearances in 1988 providing a clearance rate of 25%.

\*A total of 29,263 persons were arrested for Part I offenses\*. Part I arrests made up 16% of all arrests in Alabama in 1988.

\*Juveniles made up 21% of the Part I arrests.

\*Males made up 76% of persons arrested for Part I offenses.

\*45% of those arrested for Part I offenses were white and 55% were black.

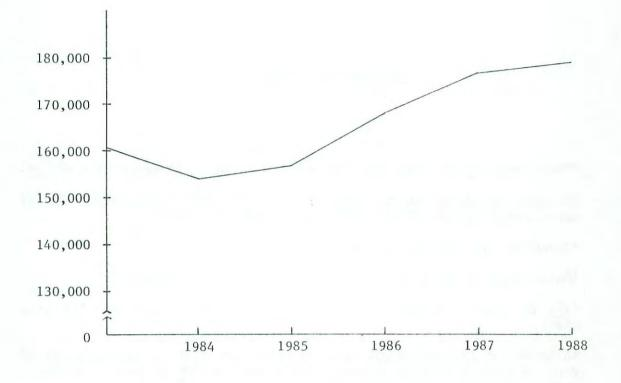
\*A total of <u>153,442</u> people were arrested for Part II offenses; <u>6%</u> of Part II arrests were juveniles. Males made up <u>82%</u> of Part II arrests. Whites made up <u>59%</u> and blacks, <u>41%</u> of Part II arrests.

\*A total of 9,430 persons were arrested for narcotic drug violations. 19% were for sale and 81% for possession. 96% were adult and 4% juvenile.

\*There were <u>59,367</u> persons arrested for alcohol violations: <u>43%</u> were arrested for driving under the influence; <u>19%</u> were arrested for liquor laws violations; and <u>38%</u> for public drunkenness. <u>96%</u> of the alcohol arrests were adults and <u>4%</u> were juveniles.

\*Does not include Arson arrests.

TOTAL CRIME 1984-1988



#### TOTAL CRIME TRENDS OFFENSE AND CLEARANCE DATA 1984 - 1988

| YEAR    | TOTAL<br>OFFENSES | CLEARANCE | CLEARANCE<br>RATE |
|---------|-------------------|-----------|-------------------|
| 1984    | 152,919           | 31,335    | 20%               |
| 1985    | 156,241           | 36,204    | 23%               |
| 1986    | 168,711           | 36,622    | 228               |
| 1987    | 176,865           | 36,668    | 218               |
| 1988    | 177,309           | 44,997    | 25%               |
| AVERAGE | 166,409.0         | 37,165.2  | 22%               |

TOTAL PART I ARRESTS BY AGE

| <b>TDE</b> 19 16            | 19 | -     |       |       | 2   | 23   | 87   | 34   | 38    | 44    | 4   | 24   | 58  | 64  | OVER |
|-----------------------------|----|-------|-------|-------|-----|------|------|------|-------|-------|-----|------|-----|-----|------|
|                             |    | 17    | 7     | 32    | 10  | 11   | 48   | 58   | 24    | 28    | 15  | 80   | 4   | 8   | 9    |
| KWPE 67 30                  | 37 | 28    | 31    | 23    | 24  | 25   | 107  | 103  | 52    | 47    | 20  | 14   | 6   | 3   | 4    |
| R0083ERY 116 86             | 63 | 62    | 47    | 88    | 59  | . 72 | 238  | 169  | 65    | 38    | 14  | 13   | 3   | 0   | 4    |
| ASSAULT 190 147 187         |    | 158 1 | 184 ] | 163 2 | 203 | 197  | 876  | 686  | 495   | 355 2 | 223 | 138. | 86  | 67  | 11   |
| BURGLARY 1056 419 298       |    | 275 2 | 223 ] | 194 2 | 200 | 164  | 676  | 423  | 178 1 | 112   | 30  | 19   | 14  | 4   | 6    |
| LARCENY 4356 1174 926       |    | 752 6 | 675 ( | 679 6 | 639 | 567  | 2522 | 1865 | 1207  | 715 4 | 445 | 293  | 219 | 173 | 224  |
| NOTOR VENTICLE THEFT 197 77 | 67 | 49    | 60    | 50    | 50  | 26   | 188  | 93   | 62    | 42    | 25  | 17   | 8   | 9   | 4    |
| ARSON 20 0                  | 0  | 1     | 0     | 0     | 0   | 2    | 9    | 1    | 1     | e     | 0   | 2    | 1   | 1   | 1    |

# PART I ARREST TRENDS



# PROPERTY CRIME

Property Crime is comprised of Burglary, Larceny, Motor Vehicle Theft, and Arson.\* These crimes are designated as non-violent crimes because they lack the aspect of force and/or bodily harm to the victim(s).

\* \* \* \* \* \* \*

Property Crime Summary 1988

\*In 1988, there were <u>155,535</u> property crimes reported. This is a <u>1%</u> increase over 1987. Property crime makes up <u>88%</u> of the total Index offenses.

\*The property crime rate was 3768.7 per 100,000 inhabitants.

\*On the average there were 426.1 property crimes reported per day.

\*A total of 33,234 property crimes were cleared in 1988 for a 21% clearance rate.

\*In 1988, 22,746 people were arrested for property crimes: 75% were adults; 45% were white; and 73% were males.

\*Total property value stolen in 1988 was \$146,562,837; 31% was recovered.

<sup>\*</sup>Arson totals are not included in Property Crime totals. A separate section on Arson is included in this report.

#### ACTUAL OFFENSES AND VALUE STOLEN/DAMAGED STATE OF ALABAMA 1988

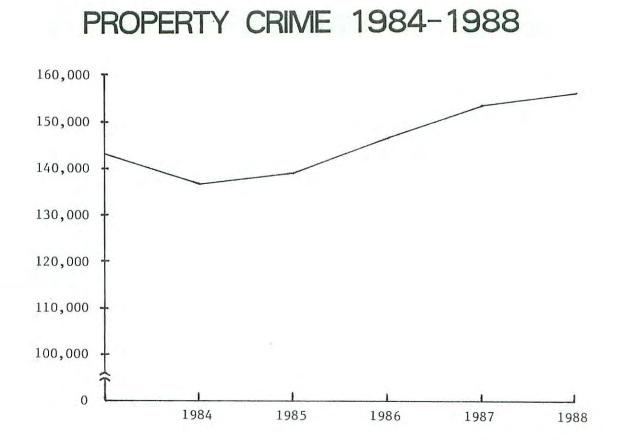
| TYPE OF OFFENSE            | ACTUAL<br>OFFENSE | VALUE<br>STOLEN/DAMAGE | AVERAGE/    |
|----------------------------|-------------------|------------------------|-------------|
| ROBBERY                    |                   |                        |             |
| Highway                    | 1,611             | \$725 741              | CAEC 70     |
| Commercial House           | 877               | \$735,741<br>334,557   | \$456.70    |
| Service Station            | 201               |                        | 381.48      |
| Convenience Store          | 596               | 74,507                 | 370.68      |
| Residence                  | 601               | 119,157                | 199.93      |
| Bank                       | 66                | 350,839                | 583.76      |
| Miscellaneous              | 636               | 613,411                | 9,294.11    |
| MISCEITANEOUS              | 030               | 260,427                | 409.48      |
| TOTAL                      | 4,588             | \$2,488,639            | \$542.42    |
| BURGLARY                   |                   |                        |             |
| RESIDENCE                  |                   |                        |             |
| Night                      | 9,581             | \$6,451,753            | \$673.39    |
| Day                        | 17,894            | 17,200,607             | 961.25      |
| Unknown                    | 1,691             | 1,612,951              | 953.84      |
| NON-RESIDENCE              |                   |                        |             |
| Night                      | 9,620             | 5,786,740              | 601.53      |
| Day                        | 7,388             | 5,375,112              | 727.55      |
| Unknown                    | 1,852             | 1,328,691              | 717.44      |
| TOTAL                      | 48,026            | \$37,755,854           | \$786.15    |
| LARCENY                    |                   |                        |             |
| Over \$200                 | 33,132            | \$35,253,683           | \$1,064.04  |
| \$50 to \$200              | 24,903            | 2,735,844              | 109.86      |
| Under \$50                 | 39,125            | 594,526                | 15.20       |
|                            | 5571.25           | 5547520                | 13.20       |
| TOTAL                      | 97,160            | \$38,584,053           | \$397.11    |
| MOTOR VEHICLE THEFT        | 10,349            | \$67,566,764           | \$6,528.82  |
| ARSON                      |                   |                        |             |
| STRUCTURAL UNITS           |                   |                        |             |
| Single Occupancy Residence | 375               | \$3,989,230            | \$10,637.95 |
| Other Residence            | 72                | 1,021,785              | 14,191.46   |
| Storage                    | 38                | 386,760                | 10,177.89   |
| Industrial/Manufacturing   | 15                | 170,700                | 11,380.00   |
| Other Commercial           | 68                | 4,684,996              | 68,897.00   |
| Community/Public           | 24                | 693,643                | 28,901.79   |
| All Other Structures       | 12                | 715,714                | 59,642.83   |
| Mobile Property            |                   |                        |             |
| Motor Vehicles             | 276               | 922,300                | 3,341.67    |
| Other Mobile Property      | 46                | 157,540                | 3,424.78    |
| Total Other                | 41                | 75,322                 | 1,837.12    |
| TOTAL                      | 967               | \$12,817,990           | \$13,255.42 |

| TYPE PROPERTY           | VALUE STOLEN  | VALUE RECOVERED | % RECOVERED |
|-------------------------|---------------|-----------------|-------------|
| Currency                | \$7,991,959   | \$526,398       | 78          |
| Jewelry                 | 12,336,911    | 1,327,840       | 11%         |
| Clothing, Furs          | 2,825,489     | 799,545         | 28%         |
| Locally Stolen Vehicles | 67,784,084    | 36,996,983      | 55%         |
| Office Equipment        | 855,388       | 126,278         | 15%         |
| Electronics             | 13,891,819    | 1,044,198       | 88          |
| Firearms                | 2,910,854     | 319,421         | 11%         |
| Household Goods         | 5,105,726     | 427,812         | 88          |
| Consumable Goods        | 1,104,136     | 141,440         | 13%         |
| Livestock               | 307,523       | 155,734         | 51%         |
| Miscellaneous           | 31,448,948    | 3,826,902       | 128         |
| TOTAL                   | \$146,562,837 | \$45,692,551    | 31%         |

#### VALUE OF PROPERTY STOLEN & RECOVERED

# MONTHLY TREND OF PROPERTY CRIME

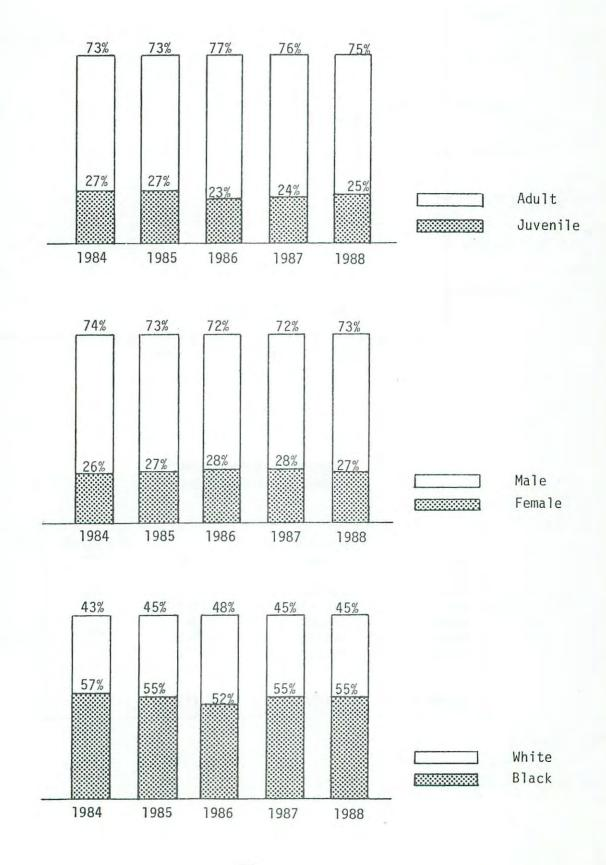
| MONTH     | BURGLARY | LARCENY | AUTO |
|-----------|----------|---------|------|
| JANUARY   | 4126     | 7431    | 988  |
| FEBRUARY  | 3814     | 7200    | 775  |
| MARCH     | 3655     | 7603    | 726  |
| APRIL     | 3251     | 7174    | 714  |
| MAY       | 3527     | 7686    | 831  |
| JUNE      | 3767     | 8313    | 776  |
| JULY      | 4252     | 9292    | 914  |
| AUGUST    | 4661     | 9961    | 1073 |
| SEPTEMBER | 4452     | 8794    | 923  |
| OCTOBER   | 4059     | 7886    | 940  |
| NOVEMBER  | 4090     | 8054    | 852  |
| DECEMBER  | 4372     | 7766    | 837  |



#### PROPERTY CRIME TRENDS OFFENSE AND CLEARANCE DATA 1984 - 1988

| YEAR    | PROPERTY<br>CRIMES | CLEARANCE | CLEARANCE<br>RATE |
|---------|--------------------|-----------|-------------------|
| 1984    | 136,024            | 23,239    | 17%               |
| 1985    | 138,132            | 27,262    | 20%               |
| 1986    | 146,695            | 26,682    | 18%               |
| 1987    | 154,656            | 26,815    | 178               |
| 1988    | 155,535            | 33,234    | 21%               |
| AVERAGE | 146,208.4          | 27,446.4  | 19%               |

# PROPERTY CRIME ARREST TRENDS



# VIOLENT CRIME

Violent Crime is comprised of Homicide, Rape, Robbery, and Assault. These crimes are designated as Violent Crimes because they are offenses perpetrated against a person (or persons) with a high risk of injury or death to the victim.

\* \* \* \* \* \*

#### Violent Crime Summary 1988

\*There were 21,774 Violent Crimes reported in 1988, a 2% decrease over 1987. Violent crime makes up 13% of the total Index offenses.

\*The violent crime rate was 527.6 per 100,000 inhabitants.

\*On the average, there were 59.7 violent crimes reported per day.

\*There were 11,763 violent crimes cleared in 1988 for a 54% clearance rate.

\*In 1988, <u>6,517</u> people were arrested for Violent Crimes: <u>94%</u> were adults; <u>44%</u> were white; and, <u>86%</u> were male.

# MONTHLY TREND OF VIOLENT CRIME

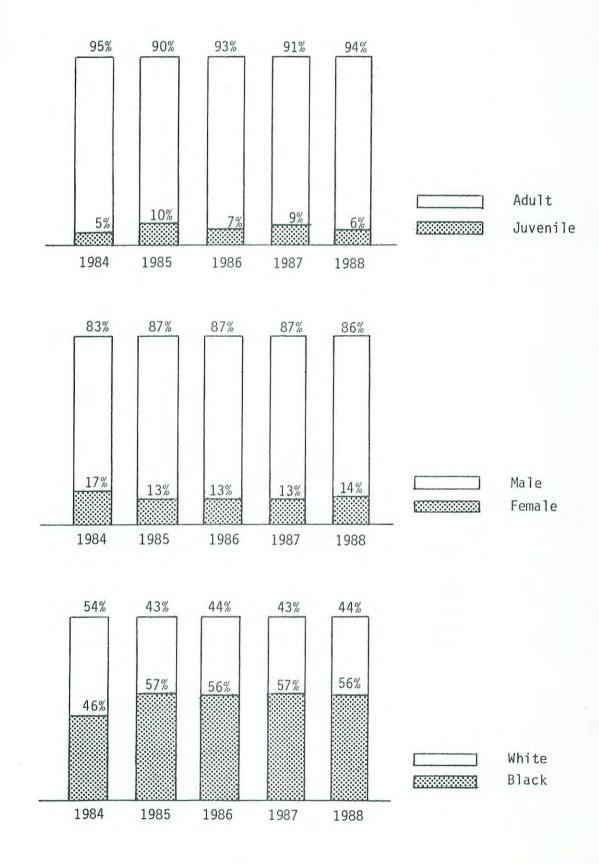
| MONTH     | HOMICIDE | RAPE | ROBBERY | ASSAULT |
|-----------|----------|------|---------|---------|
| JANUARY   | 22       | 83   | 398     | 1090    |
| FEBRUARY  | 28       | 68   | 375     | 1083    |
| MARCH     | 34       | 101  | 340     | 1183    |
| APRIL     | 31.      | 90   | 328     | 1343    |
| MAY       | 28       | 110  | 340     | 1375    |
| JUNE      | 27       | 109  | 321     | 1555    |
| JULY      | 38       | 1.35 | 349     | 1678    |
| AUGUST    | 37       | 120  | 416     | 1615    |
| SEPTEMBER | 41       | 113  | 460     | 1477    |
| OCTOBER   | 35       | 82   | 367     | 1189    |
| NOVEMBER  | 29       | 79   | 430     | 990     |
| DECEMBER  | 32       | 71   | 464     | 1065    |

VIOLENT CRIME 1984–1988

#### VIOLENT CRIME TRENDS OFFENSE AND CLEARANCE DATA 1984-1988

| YEAR    | VIOLENT<br>CRIMES | CLEARANCE | CLEARANCE<br>RATE |
|---------|-------------------|-----------|-------------------|
| 1984    | 16,895            | 8,096     | 478               |
| 1985    | 18,109            | 8,942     | 49%               |
| 1986    | 22,016            | 9,940     | 45%               |
| 1987    | 22,209            | 9,853     | 44%               |
| 1988    | 21,774            | 11,763    | 54%               |
| AVERAGE | 20,200.6          | 9,718.8   | 48%               |

## VIOLENT CRIME ARREST TRENDS



### HOMICIDE

Murder and non-negligent manslaughter is the willful (non-negligent) killing of one human being by another. Not included in the count for this offense classification are deaths caused by negligence, suicide, accident, justifiable homicides which are the killings of felons by law enforcement officers in the line of duty or by private citizens; and, attempts to murder or assaults to murder, which are scored as aggravated assaults.

\* \* \* \* \* \*

\*There were <u>382</u> homicides in Alabama in 1988 producing a <u>1%</u> increase over 1987.

\*The homicide rate was 9.3 per 100,000 inhabitants.

\*There was an average of 1.0 homicide per day.

\*307 homicides were cleared for an 80% clearance rate.

\*There were 330 persons arrested for homicide: 6% were juvenile; 81% were males; and, 37% were white.

\*The age group with the greatest number of homicide victims was 20-30, comprising 34% of the homicide victims.

\*60% had black victims and black offenders; 25% had white victims and white offenders, 3% black victim and white offender, 3% white victim and black offender, in 9%, the offender was unknown.

\*Handguns resulted in 55% of all homicides.

\*80% of homicide victims were related to or acquainted with the offender. 10% of the victims were killed by strangers and in 10%, the offender was unknown.

\*49% of the homicides were a result of an argument.

\*11% of the homicides resulted during the commission of a felony.

\*5 children died as a result of child abuse, 3 males and 2 females. They ranged in age from infant to 7 years. Three were killed by a parent, one was killed by an acquaintance and one was killed by the mother's boyfriend.

#### HOMICIDE 1988

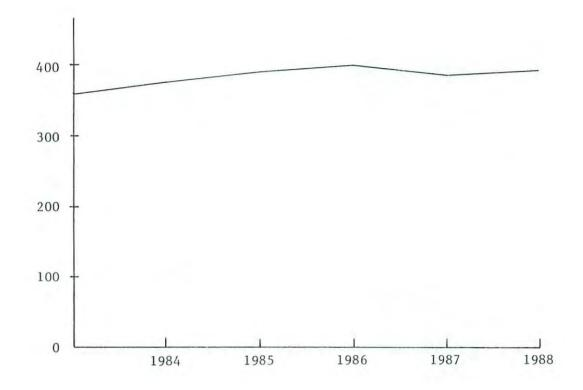
#### SEX/RACE OF VICTIMS AND OFFENDERS

|                 |               | and the second | OFF              | ENDER           |                 |                    |         |                |
|-----------------|---------------|----------------|------------------|-----------------|-----------------|--------------------|---------|----------------|
| VICTIM          | White<br>Male | Black<br>Male  | Oriental<br>Male | White<br>Female | Black<br>Female | Oriental<br>Female | Unknown | % By<br>Victim |
| White Male      | 47            | 7              | 0                | 15              | 0               | 0                  | 7       | 20%            |
| Black Male      | 8             | 154            | 0                | 1               | 36              | 0                  | 16      | 56%            |
| Oriental Male   | 0             | 0              | 1                | 0               | 0               | 0                  | 0       | .5%            |
| White Female    | 30            | 4              | 0                | 4               | 0               | 0                  | 4       | 118            |
| Black Female    | 1             | 33             | 0                | 0               | 5               | 0                  | 8       | 12%            |
| Oriental Female | 0             | 0              | 1                | 0               | 0               | 0                  | 0       | .58            |
| % By Offender   | 23%           | 52%            | 18               | 5%              | 10%             | 0                  | 98      | 100%           |

| HOM | CIDE | DATA  |  |
|-----|------|---|--|
|     |      | WEAPON<br>Hands, feet<br>Knife/Cutting Inst.<br>Handgun<br>Rifle<br>Shotgun<br>Other            | 7<br>69<br>210<br>13<br>52<br>31<br>382  |
|     |      | RELATIONSHIP TO VICTIM<br>Acquaintance<br>Relative*<br>Stranger<br>Unknown                      | 206<br>98<br>38<br>40<br>382             |
|     |      | CIRCUMSTANCES<br>Argument<br>Felony<br>Homicide/Suicide<br>Dealing in Drugs<br>Other<br>Unknown | 188<br>41<br>14<br>22<br>95<br>22<br>382 |

\*Relative includes those related by blood or legal ties.

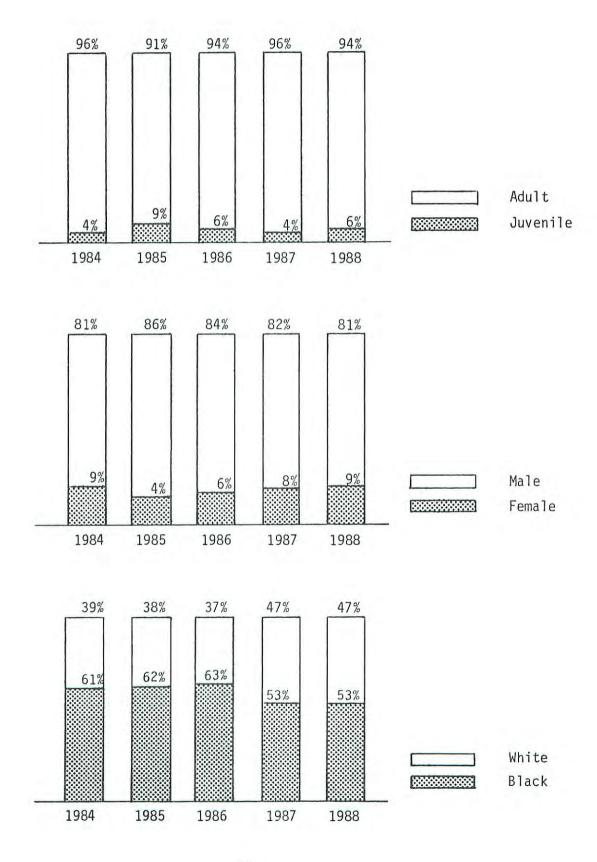
# HOMICIDE 1984-1988



#### HOMICIDE TRENDS OFFENSE AND CLEARANCE DATA 1984-1988

| YEAR    | OFFENSE | CLEARANCE | CLEARANCE<br>RATE |
|---------|---------|-----------|-------------------|
| 1984    | 367     | 293       | 80%               |
| 1985    | 389     | 314       | 81%               |
| 1986    | 398     | 352       | 888               |
| 1987    | 378     | 285       | 75%               |
| 1988    | 382     | 307       | 80%               |
| AVERAGE | 382.8   | 310.2     | 81%               |

# HOMICIDE ARREST TRENDS



### RAPE

Rape is the carnal knowledge of a <u>female</u> through force or the threat of force, includes attempts.\*\*

\* \* \* \* \* \*

\*1,161 rapes were reported in Alabama in 1988. This is a 5% increase over 1987.

\*The rape rate was 54.1 per 100,000 females.

\*712 rapes were cleared for a 61% clearance rate.

\*On the average, there were 3.2 rapes reported per day in 1988.

\*624 males were arrested for rape with <u>11%</u> being juveniles.

\*Black males made up 52% of rape arrests.

\*27.7 is the average age of the rape offender with a range from 11 to 89 years.

\*23.9 is the average age of the rape victim with a range from 1 to 92 years.

\*43% of the rape victims in Alabama were white females; 57% were black females.

\*In <u>65%</u> of the rapes, the victim and offender knew or were related to each other; in <u>27%</u> the victim and offender were strangers; and in <u>8%</u> the relationship was unknown.

\*29% of the rapes involved a white victim and white offender; 13%, a white victim and black offender; 55%, a black victim and black offender; 1%, a black victim and white offender. In 2%, the race of the offender was unknown or other.

\*In 72% of the rapes, hand, fists and/or verbal threats were used to exert force upon a victim.

\*36% of the rapes occurred in the victim's residence.

\*30% of the rapes reported resulted in additional injuries.

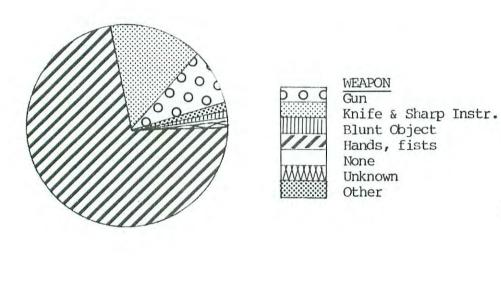
| VICTIM            | Unknown | White<br>Male | Black<br>Male | Other | Total<br>by Vi      |      |
|-------------------|---------|---------------|---------------|-------|---------------------|------|
| White Female      | 7       | 331           | 150           | 12    | 500                 | 43%  |
| Black Female      | 2       | 12            | 639           | 7     | 660                 | 57%  |
| Oriental Female   | 0       | 1             | 0             | 0     | 1                   |      |
| Total by Offender | 9       | 344           | 789           | 19    | 1,161               | 100% |
| % by Offender     | 18      | 30%           | 68%           | 18    | Charles a star illi |      |

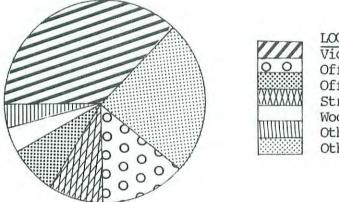
#### 1988 RAPE DATA VICTIM/OFFENDER BREAKDOWN BY RACE

#### 1988 RAPE DATA RELATIONSHIP OF VICTIM TO OFFENDER

| RELATIONSHIP         | NUMBER | 8 OF TOTAL |
|----------------------|--------|------------|
| Relative             | 150    | 13%        |
| Acquaintance         | 606    | 52%        |
| Stranger             | 314    | 2.78       |
| Relationship Unknown | 91     | 88         |
| TOTAL                | 1,161  | 100%       |

## RAPE DATA





| LOCATION  |           |      |
|-----------|-----------|------|
| Victim Re | sidence   | 423  |
| Offender  | Residence | 160  |
| Offender  | Vehicle   | 96   |
| Street/Al | ley       | 107  |
| Wooded Ar | ea        | 42   |
| Other Res | idence    | 49   |
| Other     |           | 284  |
|           |           | 1161 |

\*Relative includes those related by blood or legal ties.

## ROBBERY

Robbery is the stealing or taking anything of value from the care, custody, or control of a person, in his presence, by force or by threat of force, includes attempts.

\* \* \* \* \* \*

\*There were 4,588 robberies reported in 1988, a 2% increase over 1987.

\*The robbery rate was 111.2 per 100,000 inhabitants.

\*On the average, there were 12.6 robberies reported per day in 1988.

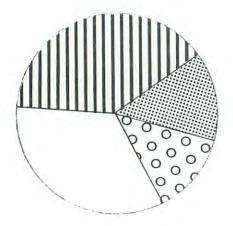
\*A total value of \$2,488,639 was stolen in robberies in 1988 producing an average per incident of \$542.42.

\*There were 1,614 robberies cleared for a 35% clearance rate.

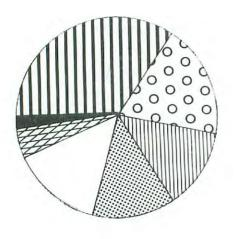
\*1137 persons were arrested for robbery: 10% were juveniles; 25% were white; and, 91% were males.

\*In 40% of the robberies a firearm was used; 33% were strong arm; in 14% a knife or cutting instrument was used; and in 13% other dangerous weapons were used.

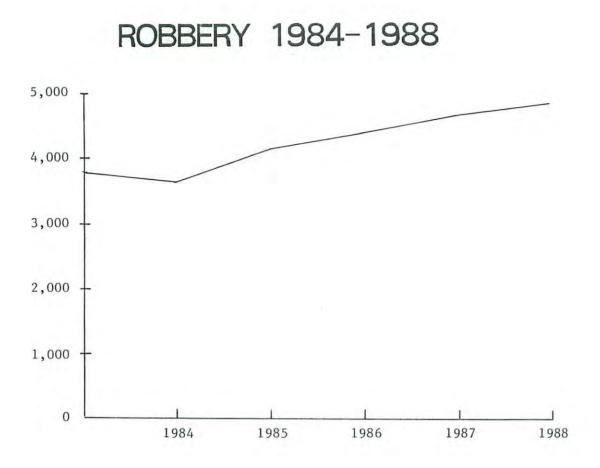
# ROBBERY DATA



| CLITT | WEAPON       |      |
|-------|--------------|------|
|       | Firearm      | 1836 |
|       | Knife        | 637  |
| 0_0   | Other        | 588  |
|       | Hands, fists | 1527 |
|       |              | 4588 |



|           | PREMISE TYPE      |      |
|-----------|-------------------|------|
| ЩЦ        | Highway           | 1611 |
| 00        | Commercial        | 877  |
| $\otimes$ | Gas Station       | 201  |
|           | Convenience Store | 596  |
|           | Residence         | 601  |
|           | Bank              | 66   |
|           | Miscellaneous     | 636  |
|           |                   | 4588 |

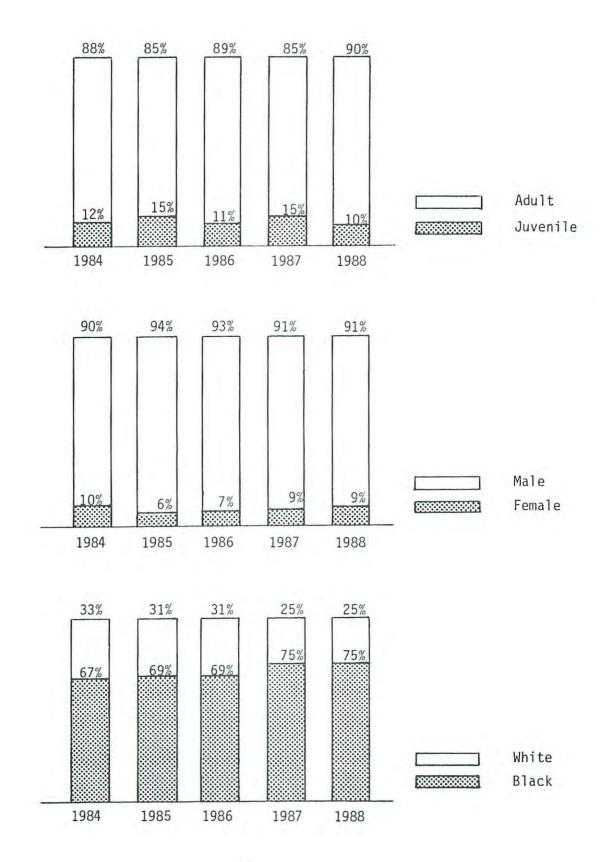


| ROBBI   | ERY ( | CRIME | TREN  | DS   |
|---------|-------|-------|-------|------|
| OFFENSE | AND   | CLEAR | RANCE | DATA |
|         | 198   | 4-198 | 8     |      |

| YEAR    | OFFENSE | CLEARANCE | CLEARANCE<br>RATE |
|---------|---------|-----------|-------------------|
| 1984    | 3,791   | 1,154     | 30%               |
| 1985    | 4,196   | 1,214     | 29%               |
| 1986    | 4,451   | 1,261     | 28%               |
| 1987    | 4,510   | 1,307     | 29%               |
| 1988    | 4,588   | 1,614     | 35%               |
| AVERAGE | 4,307.2 | 1,310.0   | 30%               |

ROBBERY ARREST TRENDS

.41



### ASSAULT

•

Assault is the unlawful attack by one person upon another for the purpose of inflicting severe bodily injury, includes attempts.

\* \* \* \* \* \* \* \*

\*There were 15,643 aggravated assaults reported in 1988 for a 4% decrease over 1987.

\*There were 379.0 assaults per 100,000 inhabitants.

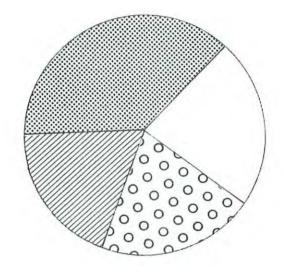
\*9,130 assaults were cleared for a 58% clearance rate.

\*On the average, there were  $\underline{42.9}$  assaults reported per day.

\*4,426 people were arrested for aggravated assault in 1988: <u>4%</u> were juvenile, <u>84%</u> were male and <u>49%</u> were white.

\*38% of the assaults were a result of other dangerous weapons; 20% knife; 22% firearms; and, 20% hands & fists.

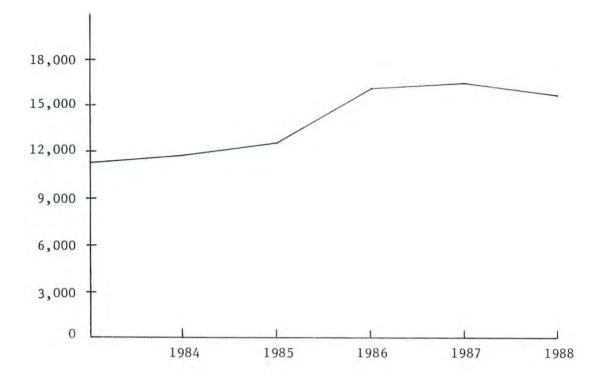
# ASSAULT DATA



|   | WEAPONS |       |
|---|---------|-------|
| 1   | Firearm | 3508  |
| 000   | Knife   | 3183  |
|   | Other   | 5904  |
| VIIIIA  | Hands   | 3048  |
| <u>una la la</u> |         | 15643 |

44

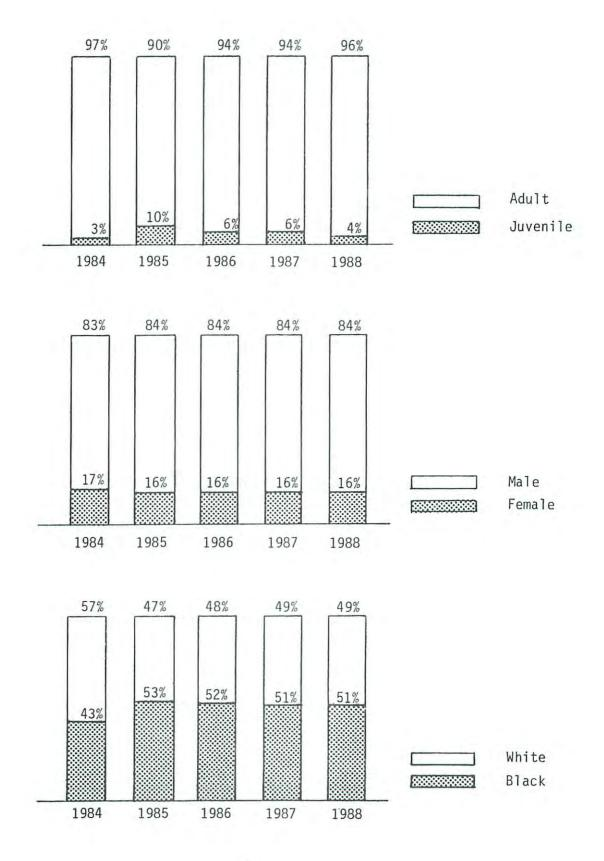
ASSAULT 1984-1988



#### ASSAULT TRENDS OFFENSE AND CLEARANCE DATA 1984-1988

| YEAR    | OFFENSE  | CLEARANCE | CLEARANCE<br>RATE |
|---------|----------|-----------|-------------------|
| 1984    | 11,755   | 6,045     | 51%               |
| 1985    | 12,454   | 6,745     | 548               |
| 1986    | 16,045   | 7,697     | 48%               |
| 1987    | 16,212   | 7,655     | 478               |
| 1988    | 15,643   | 9,130     | 58%               |
| AVERAGE | 14,421.8 | 7,454.4   | 52%               |

# ASSAULT ARREST TRENDS



### BURGLARY

Burglary is the unlawful entry of a structure to commit a felony or a theft. Includes forcible entry, unlawful entry and attempted forcible entry.

\* \* \* \* \* \*

\*There were <u>48,026</u> burglaries reported in 1988, <u>1%</u> increase over <u>1987</u>.

\*There were <u>1,163.7</u> burglaries per 100,000 inhabitants.

\*8,002 burglaries were cleared for a 17% clearance rate.

\*On the average, there were 131.6 burglaries reported per day.

\*4,294 persons were arrested for burglary: 25% juveniles; 94% males; and, 49% white.

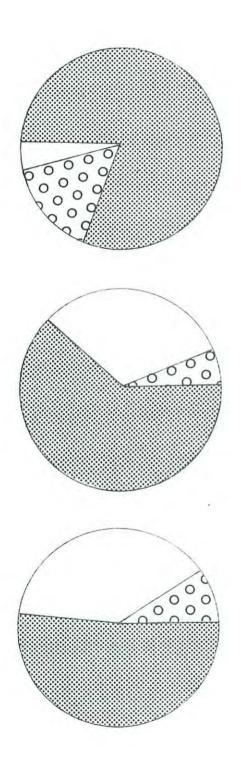
\*81% of the burglaries were forcible entry, 15% were unlawful entries, and 4% were attempted forcible entry.

\*There were 29,166 residential burglaries with 33% being night; 61% day; and 6% unknown.

\*A total dollar value of residential burglaries was \$25,265,311.00 for an average of \$866.26 per incident.

\*There were <u>18,860</u> non-residential burglaries with <u>51%</u> being night; <u>39%</u> day; and <u>10%</u> unknown. A total dollar value of <u>\$12,490,543</u> was reported for an average of <u>\$662.28</u> per incident.

## BURGLARY DATA



#### BURGLARY BY TYPE

|     | Forcible Entry     | 38696 |
|-----|--------------------|-------|
| 000 | Unlawful Entry     | 7418  |
|     | Attempted Forcible |       |
|     | Entry              | 1912  |
|     |                    | 48026 |

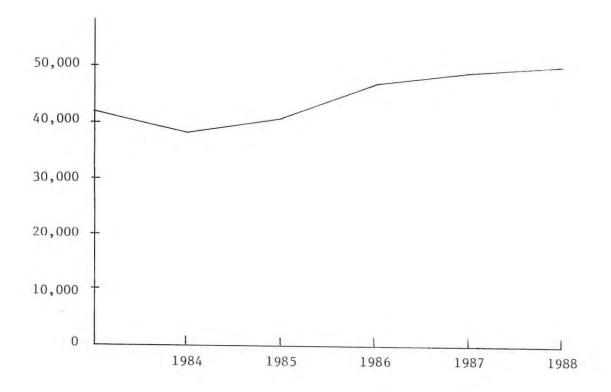
#### RESIDENTIAL BURGLARY

|     | Night   | 9581  |
|-----|---------|-------|
|     | Day     | 17894 |
| 000 | Unknown | 1691  |
|     |         | 29166 |

#### NON-RESIDENTIAL BURGLARY

|     | Night   | 9620  |
|-----|---------|-------|
|     | Day     | 7388  |
| 000 | Unknown | 1852  |
|     |         | 18860 |

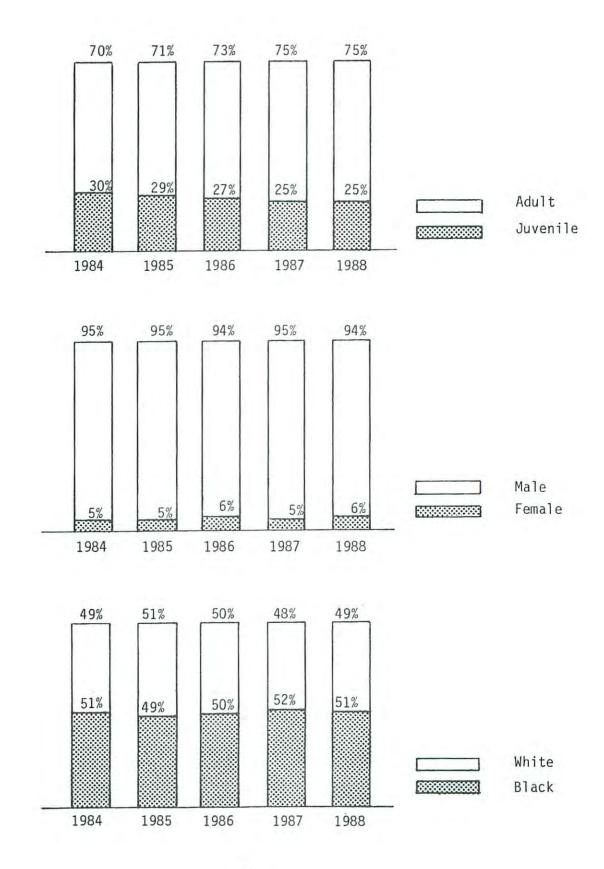
BURGLARY 1984-1988



| BU      | RGLA | RY TRENDS |      |
|---------|------|-----------|------|
| OFFENSE | AND  | CLEARANCE | DATA |
|         | 198  | 4-1988    |      |

| YEAR    | OFFENSE  | CLEARANCE | CLEARANCE<br>RATE |
|---------|----------|-----------|-------------------|
| 1984    | 39,237   | 5,514     | 148               |
| 1985    | 40,981   | 6,306     | 15%               |
| 1986    | 45,629   | 5,791     | 13%               |
| 1987    | 47,595   | 5,716     | 12%               |
| 1988    | 48,026   | 8,002     | 17%               |
| AVERAGE | 44,293.6 | 6,265.8   | 148               |

## BURGLARY ARREST TRENDS



### LARCENY

Larceny is the unlawful taking or stealing of property or articles without the use of force, violence and fraud.

\* \* \* \* \* \*

\*97,160 larcenies were reported in 1988 for a 1% increase over 1987.

\*The larceny rate was 2354.2 per 100,000 inhabitants.

 $^{*\underline{22,832}}_{rate.}$  larcenies were cleared for a  $\underline{23\$}$  clearance

\*On the average, there were 266.2 larcenies reported per day.

\*There were 17,431 persons arrested for larceny in 1988: 25% were juveniles; 67% were males, and 43% were white.

 $^{*\underline{11\$}}$  of the larcenies were thefts of motor vehicle parts and accessories.

\*Larcenies resulted in \$38,584,053 of value stolen for an average per incident of \$397.12.

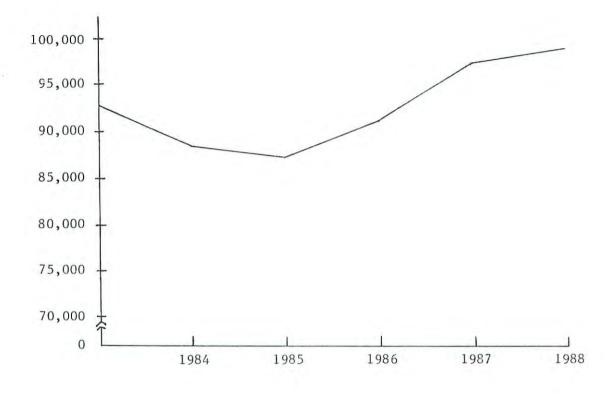
|                       | 1900   |                 |                      |
|-----------------------|--------|-----------------|----------------------|
| TYPE OF<br>LARCENY    | NUMBER | VALUE<br>STOLEN | AVERAGE/<br>INCIDENT |
| Pocket-picking        | 192    | \$ 39,246       | \$ 204.41            |
| Purse-snatching       | 849    | 221,416         | 260.80               |
| Shoplifting           | 14,213 | 1,078,905       | 75.91                |
| From Motor Vehicle    | 20,529 | 7,290,677       | 355.14               |
| Motor Vehicle Parts   | 10,847 | 3,405,266       | 313.94               |
| Bicycles              | 3,103  | 479,416         | 154.50               |
| From Buildings        | 13,140 | 8,493,655       | 646.40               |
| From Coin-Op Machines | 866    | 82,924          | 95.76                |
| All Other             | 33,421 | 17,492,548      | 523.40               |
| TOTAL LARCENIES       | 97,160 | \$38,584,053    | \$ 397.12            |

LARCENY BY TYPE 1988

#### LARCENY BY VALUE STOLEN 1988

| LARCENY   | NUMBER | VALUE<br>STOLEN | AVERAGE/<br>INCIDENT |
|---|--------|-----------------|----------------------|
| Over \$200  | 33,132 | \$35,253,683    | \$1,064.04           |
| \$50 - \$200  | 24,903 | 2,735,844       | 109.86               |
| Under \$50  | 39,125 | 594,526         | 15.20                |
| TOTAL LARCENIES   | 97,160 | \$38,584,053    | \$ 397.12            |
| the second se |        |                 |                      |

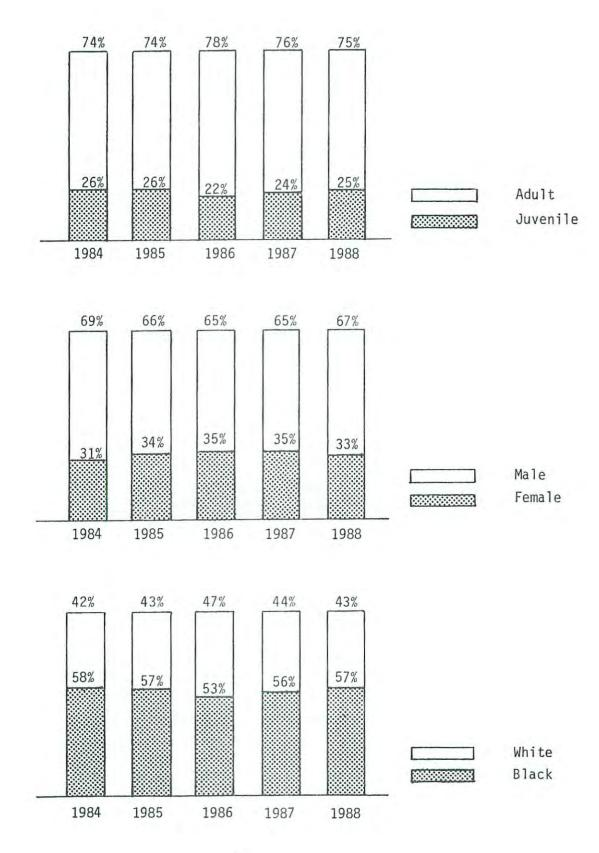
# LARCENY 1984-1988



#### LARCENY TRENDS OFFENSE AND CLEARANCE DATA 1984–1988

| YEAR    | OFFENSE | CLEARANCE | CLEARANCE<br>RATE |
|---------|---------|-----------|-------------------|
| 1984    | 87,602  | 15,792    | 18%               |
| 1985    | 86,892  | 18,758    | 228               |
| 1986    | 90,540  | 18,702    | 21%               |
| 1987    | 96,576  | 19,142    | 20%               |
| 1988    | 97,160  | 22,832    | 23%               |
| AVERAGE | 91,754  | 19,045.2  | 21%               |

## LARCENY ARREST TRENDS



## MOTOR VEHICLE THEFT

Motor Vehicle Theft is the unlawful taking or stealing of a motor vehicle, includes attempts.

\* \* \* \* \* \*

\*There were 10,349 motor vehicle thefts reported for a 1% decrease over 1987.

\*The motor vehicle theft rate\* for Alabama in 1988 was 308.1 thefts for every 100,000 registered vehicles.

\*A total of 2,400 motor vehicle thefts were cleared for a clearance rate of 23%.

\*On the average, there were  $\underline{28.4}$  motor vehicles stolen per day.

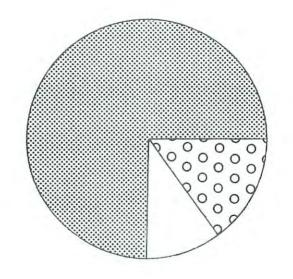
\*A total of <u>1021</u> people were arrested in 1988 for motor vehicle theft: <u>19%</u> were juveniles; <u>87%</u> were males; and, <u>57%</u> were white. <u>42%</u> of the juveniles arrested were below the legal driving age of 16.

\*The dollar value resulting from locally stolen motor vehicles was \$67,784,084. The value recovered was \$36,996,983 or 55%.

.

\*Motor Vehicle Theft rate is based on the number of vehicles registered by the Motor Vehicle and License Division in 1988, which was 3,359,492.

# MOTOR VEHICLE THEFT DATA



| (TTTTTTTTTT | MVT BY TYPE   |        |  |
|-------------|---------------|--------|--|
|             | Automobiles   | 7,793  |  |
| 000         | Trucks, buses | 1,561  |  |
|             | Other         | 995    |  |
|             |               | 10,349 |  |

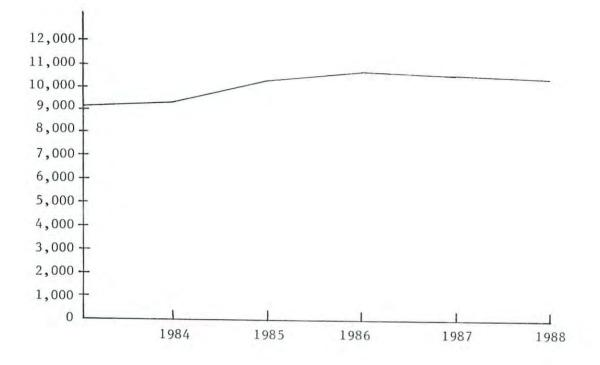
#### STATE OF ALABAMA

#### MOTOR VEHICLE RECOVERED

#### 1988

| RECOVERIES                          | STOLEN<br>LOCALLY | STOLEN IN<br>OTHER JURISDICTIONS |
|-------------------------------------|-------------------|----------------------------------|
| Recovered Locally                   | 4,721             | 1,646                            |
| Recovered in Other<br>Jurisdictions | 1,803             |                                  |
| TOTAL                               | 6,524             | 1,646                            |

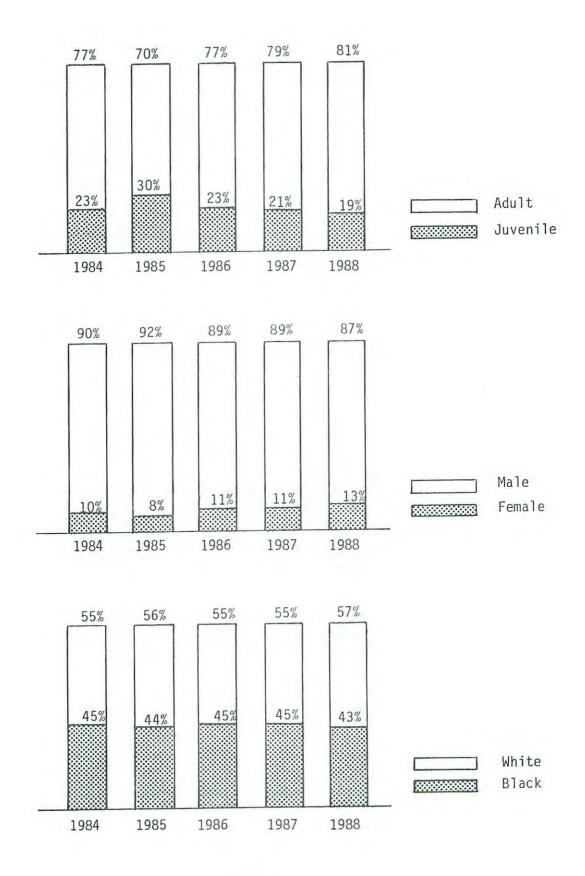
# MOTOR VEHICLE THEFT 1984-1988



#### MOTOR VEHICLE THEFT TRENDS OFFENSE AND CLEARANCE DATA 1984-1988

| YEAR    | VIOLENT<br>CRIMES | CLEARANCE | CLEARANCE<br>RATE |
|---------|-------------------|-----------|-------------------|
| 1984    | 9,185             | 1,933     | 21%               |
| 1985    | 10,259            | 2,198     | 218               |
| 1986    | 10,526            | 2,189     | 218               |
| 1987    | 10,485            | 1,957     | 198               |
| 1988    | 10,349            | 2,400     | 23%               |
| AVERAGE | 10,160.8          | 2,135.4   | 218               |

# MOTOR VEHICLE ARREST TRENDS



### ARSON

Arson is the willful or malicious burning with or without intent to defraud, includes attempts. It should be noted that the hierarchy rule does not apply to arson, meaning that any offense(s) committed in conjunction with arson results in the most serious offense, as well as the arson incident, being reported to UCR.

#### \* \* \* \* \* \*

\*A total of <u>967</u> arsons were reported in 1988. This is a <u>4%</u> decrease over 1987. <u>62%</u> were structural arsons, <u>33%</u> were motor vehicles and other Mobile property, and <u>5%</u> were other.

\*There were 164 arsons cleared in 1988 for a 178 clearance rate.

\*On the average, there were 2.6 arsons reported per day.

\*There were <u>40</u> people arrested for arson: <u>50%</u> were juveniles; <u>93%</u> were males; and, 33% were white.

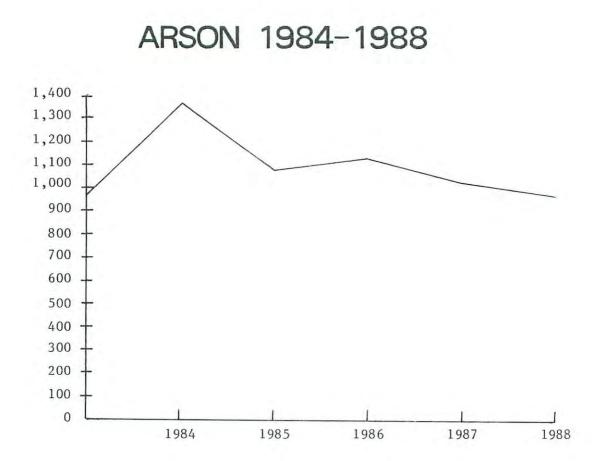
\*In 13% of the structural arsons, the building was uninhabited or not normally in use.

\*The total value of property damaged or destroyed by arson amounted to \$12,817,990. Structural arsons amounted to \$11,662,828 for an average of \$19,309 per incident. Arson of Mobile property amounted to \$1,079,840 in damages for an average of \$3,354 per incident. Arson of "other" property effected \$75,322in damages for an average of \$1,837 per incident.

#### 1988 ARSON DATA

|        | 1  | 2  | 3  | 4   | 5   | 6   | 7   | 8                                    |
|--------|--|--|--|---|---|---|---|--------------------------------------|
|        | PROPERTY CLASSIFICATION  | Offenses Reported<br>or Known to Police<br>(Include Unfounded<br>and Attempts) | Unfounded, i.e.<br>False or Baseless<br>Complaints | Number of<br>Actual Offenses<br>(Column 2 Minus<br>Column 3<br>(Include Attempts) | Total Offenses Cleared<br>by Arrest or<br>Exceptional Means<br>(Include Column 6) | Number of<br>Clearances<br>Involving Only<br>Persons Under<br>18 Years of Age | Offenses Where<br>Structures<br>Uninhabited<br>Abandoned, or not<br>Normally in Use | Estimated Value o<br>Property Damage |
|        | <ul> <li>A. Single Occupancy Residential:<br/>Houses, Townhouses, Duplexes, etc.</li> </ul>                        | 381  | 6  | 375   | 83  | 20  | 95  | \$ 3,989,230                         |
| ST     | B. Other Residential:<br>Apartments, Tenements, Flats, Hotels, Motels, Inns,<br>Dormitories, Boarding Houses, etc. | 72   |  | 72  | 12  | 1   | 10  | \$<br>1,021,785                      |
| R      | C. Storage:<br>Barns, Garages, Warehouses, etc.  | 38   |  | 38  | 5   | 3   | 7   | \$ 386,760                           |
| C      | D. Industrial/Manufacturing  | 15   |  | 15  | 2   |   |   | \$<br>170,700                        |
| T<br>U | E. Other Commercial:<br>Stores, Restaurants, Offices, etc.   | 68   |  | 68  | 8   | 2   | 7   | \$ 4,684,996                         |
| RA     | F. Community/Public:<br>Churches, Jails, Schools, Colleges, Hospitals, etc.  | 24   |  | 24  | 17  | 7   | 2   | \$ 693,643                           |
| L      | G. All Other Structure:<br>Out Buildings, Monuments, Buildings Under<br>Construction, etc.                         | 12   |  | 12  | 2   | 1   |   | \$ 715,714                           |
|        | TOTAL STRUCTURE  | 610  | 6  | 604   | 129   | 34  | 121   | \$<br>11,662,828                     |
| M      | H. Motor Vehicles:<br>Automobiles, Trucks, Buses, Motorcycles, etc.:<br>UCR Definition                             | 277  | 1  | 276   | 17  | 1   |   | \$ 922,300                           |
| B      | I. Other Mobile Property:<br>Trailers, Recreational Vehicles, Airplanes, Boats, etc.                               | 46   |  | 46  | 12  |   |   | \$ 157,540                           |
| LE     | TOTAL MOBILE   | 323  | 1  | 322   | 29  | 1   |   | \$ 1,079,840                         |
|        | J. TOTAL OTHER<br>Crops, Timber, Fences, Signs, etc.   | 41   |  | 41  | 6   |   |   | \$ 75,322                            |
| GRA    | ND TOTAL   | 974  | 7  | 967   | 164   | 35  | 121   | \$ 12,817,990                        |

60



#### ARSON TRENDS OFFENSE AND CLEARANCE DATA 1984–1988

| YEAR    | OFFENSE | CLEARANCE | CLEARANCE<br>RATE |
|---------|---------|-----------|-------------------|
| 1984    | 1,357   | 243       | 18%               |
| 1985    | 1,081   | 170       | 16%               |
| 1986    | 1,108   | 215       | 19%               |
| 1987    | 1,010   | 175       | 17%               |
| 1988    | 967     | 164       | 17%               |
| AVERAGE | 1,104.6 | 193.4     | 18%               |

## CITY DATA

Alabama's cities will include incorporated and unincorporated areas grouped by population strata.

#### ALABAMA CITY STRATA

| STRATA            | NUMBER IN<br>STRATA | % OF<br>STATE'S POP.* | % OF STATE'S<br>INDEX OF OFFENSES* |
|-------------------|---------------------|-----------------------|------------------------------------|
| More than 250,000 | 1                   | 78                    | 15%                                |
| 50,000 - 250,000  | 5                   | 178                   | 32%                                |
| 25,000 - 50,000   | 10                  | 9%                    | 15%                                |
| 10,000 - 25,000   | 27                  | 1.0%                  | 13%                                |
| 5,000 - 10,000    | 43                  | 88                    | 78                                 |
| 1,000 - 5,000     | 105                 | 78                    | 48                                 |
| Less than 1,000   | 19                  | <1%                   | .18                                |
|                   |                     |                       |                                    |

The tables on the following pages group cities according to population and list city names alphabetically. The percent change is the increase or decrease in reported crime over 1987. The numbers in parentheses indicate the number of months the agency reported to UCR if less than twelve months.

This report does not try to account for factors which contribute to the number and type of crime in a particular area, i.e., age, sex, race of population, transients, climate, employment, etc. Any effort to make crime comparisons between one area and another should be limited in scope and acknowledge the existence of these various factors impacting the incidence of crime.

\*Percentages do not add up to 100% because the Sheriff's jurisdictions are not included here.

HOMI RAPE ROBB ASSLT BURG LARC MVT

CITIES GREATER THAN 250,000

| BIRMINGHAM | 0010200 | 1988:    | 92  | 246  | 1292 | 1789 | 6783 | 13235 | 2960 |
|------------|---------|----------|-----|------|------|------|------|-------|------|
| (283,237)  |         | 1987:    | 84  | 311  | 1591 | 1546 | 7250 | 13726 | 3288 |
|            |         | % Change | 10% | -21% | -19% | 16%  | -68  | -48   | -10% |

CITIES 50,000 - 250,000

| DOTHAN<br>(53,882)      | 0380100 | 1988:<br>1987:<br>% Change | 5<br>1<br>400%  | 14<br>12<br>17%  | 67<br>35<br>91%   | 442<br>251<br>76%   | 1025<br>944<br>9%    | 3417<br>2818<br>21%  | 127<br>93<br>37%   |
|-------------------------|---------|----------------------------|-----------------|------------------|-------------------|---------------------|----------------------|----------------------|--------------------|
| HUNTSVILLE<br>(163,618) | 0470100 | 1988:<br>1987:<br>% Change | 15<br>16<br>-6% | 83<br>68<br>22%  | 225<br>213<br>6%  | 587<br>464<br>27%   | 2447<br>2217<br>10%  | 9999<br>9219<br>8%   | 512<br>540<br>-5%  |
| MOBILE<br>(211,206)     | 0020100 | 1988:<br>1987:<br>% Change | 40<br>32<br>25% | 131<br>124<br>6% | 954<br>775<br>23% | 2367<br>2038<br>16% | 9872<br>9429<br>5%   | 8167<br>8280<br>-1%  | 980<br>942<br>4%   |
| MONTGOMERY<br>(194,460) | 0030100 | 1988:<br>1987:<br>% Change | 25<br>22<br>14% | 59<br>16<br>269% | 191<br>179<br>7%  | 181<br>112<br>62%   | 2340<br>1939<br>21%  | 7241<br>7268<br>-0%  | 588<br>570<br>3%   |
| TUSCALOOSA<br>(76,153)  | 0630100 | 1988:<br>1987:<br>% Change | 4<br>9<br>-56%  | 28<br>44<br>-36% | 97<br>128<br>-24% | 311<br>865<br>-64%  | 1061<br>1398<br>-24% | 2460<br>3326<br>-26% | 159<br>324<br>-51% |

CITIES 25,000 - 50,000

| ANNISTON  | 0110100 | 1988:    | 7    | 33   | 115  | 441  | 879  | 1886 | 160  |  |
|-----------|---------|----------|------|------|------|------|------|------|------|--|
| (29,350)  |         | 1987:    | 8    | 26   | 124  | 524  | 864  | 1754 | 124  |  |
| 100000    |         | % Change | -13% | 27%  | -78  | -16% | 28   | 88   | 29%  |  |
| AUBURN    | 0430100 | 1988:    | 3    | 8    | 21   | 89   | 345  | 1525 | 52   |  |
| (30,302)  |         | 1987:    | 1    | 6    | 8    | 183  | 324  | 1261 | 70   |  |
|           |         | % Change | 200% | 33%  | 1638 | -51% | 68   | 218  | -26% |  |
| BESSEMER  | 0010100 | 1988:    | 11   | 18   | 125  | 222  | 751  | 1541 | 161  |  |
| (32,395)  |         | 1987:    | 11   | 23   | 88   | 236  | 610  | 1336 | 165  |  |
| 2012/2012 |         | % Change | 60   | -22% | 42%  | -68  | 23%  | 15%  | -2%  |  |
| DECATUR   | 0520100 | 1988:    | 4    | 10   | 71   | 124  | 660  | 2231 | 176  |  |
| (45,989)  |         | 1987:    | 3    | 7    | 30   | 184  | 735  | 1984 | 171  |  |
| 10000     |         | % Change | 33%  | 43%  | 137% | -33% | -10% | 12%  | 38   |  |
| FLORENCE  | 0410100 | 1988:    | 3    | 9    | 31   | 118  | 376  | 1401 | 130  |  |
| (36,136)  |         | 1987:    | 3    | 10   | 18   | 128  | 350  | 1461 | 129  |  |
|           |         | % Change | 0%   | -10% | 72%  | -8%  | 78   | -4%  | 18   |  |
|           |         |          |      |      |      |      |      |      |      |  |

HOMI RAPE ROBB ASSLT BURG LARC MVT

| GADSDEN<br>(45,888) | 0310200 | 1988:(11)<br>1987: | 6<br>4 | 33<br>24 | 44<br>59 | 275<br>327 | 474<br>525 | 1417<br>1646 | 165<br>184 |  |
|---------------------|---------|--------------------|--------|----------|----------|------------|------------|--------------|------------|--|
|                     |         | % Change           | 50%    | 38%      | -25%     | -16%       | -10%       | -14%         | -108       |  |
| HOOVER              | 0011200 | 1988:              | 0      | 4        | 27       | 33         | 266        | 1039         | 140        |  |
| (30,493)            |         | 1987:              | 0      | 4        | 22       | 53         | 325        | 1046         | 145        |  |
|                     |         | % Change:          | -      | 0%       | 23%      | -38%       | -18%       | -18          | -38        |  |
| PHENIX CITY         | 0570100 | 1988:              | 5      | 17       | 44       | 275        | 493        | 1140         | 127        |  |
| (28,550)            |         | 1987:              | 3      | 11       | 29       | 287        | 395        | 1040         | 101        |  |
|                     |         | % Change           | 678    | 55%      | 52%      | -4%        | 25%        | 10%          | 26%        |  |
| PRICHARD            | 0020200 | 1988:              | 4      | 34       | 176      | 526        | 1199       | 1287         | 197        |  |
| (40,337)            |         | 1987:              | 7      | 37       | 166      | 754        | 1299       | 1489         | 161        |  |
|                     |         | & Change           | -438   | -88      | 68       | -30%       | -88        | -14%         | 228        |  |
| SELMA               | 0270100 | 1988:              | 3      | 25       | 63       | 551        | 663        | 1174         | 54         |  |
| (26,191)            |         | 1987:              | 3      | 14       | 59       | 749        | 524        | 1402         | 66         |  |
|                     |         | % Change           | 08     | 79%      | 78       | -26%       | 27%        | -16%         | -18%       |  |
|                     |         |                    |        |          |          |            |            |              |            |  |

#### CITIES 25,000 - 50,000 (Continued)

#### CITIES 10,000 - 25,000

| ALABASTER<br>(13,371)                    | 0590400 | 1988:<br>1987: | 1     | 1    | 5<br>3 | 28<br>45 | 35<br>24 | 114<br>119 | 8<br>10 |
|--|---------|----------------|-------|------|--------|----------|----------|------------|---------|
| (13,3/1)                                 |         | % Change       | 08    | -    | 678    | -38%     | 46%      | -4%        | -20%    |
| ALBERTVILLE                              | 0500100 | 1988:          | 0     | 2    | 3      | 37       | 78       | 174        | 50      |
| (14,524)                                 |         | 1987:          | 2     | 1    | 2      | 53       | 76       | 212        | 36      |
|  |         | % Change       | -100% | 100% | 50%    | -30%     | 38       | -18%       | 39%     |
| ALEX CITY                                | 0620100 | 1988:          | 2     | 8    | 8      | 97       | 113      | 432        | 16      |
| (14,379)                                 |         | 1987: (6)      | 0     | 0    | 2      | 51       | 72       | 175        | 10      |
| 1. |         | % Change       | -     | -    | 300%   | 90%      | 578      | 147%       | 60%     |
| ANDALUSIA                                | 0230100 | 1988:          | 1     | 2    | 4      | 61       | 93       | 266        | 14      |
| (10,966)                                 |         | 1987: (10)     | 1     | 1    | 2      | 64       | 70       | 258        | 10      |
|  |         | % Change       | 08    | 100% | 100%   | -5%      | 33%      | 38         | 40%     |
| ATHENS                                   | 0440100 | 1988:          | 1     | 4    | 8      | 76       | 124      | 385        | 24      |
| (16,009)                                 |         | 1987:          | 0     | 2    | 2      | 73       | 87       | 305        | 24      |
|  |         | % Change       | -     | 100% | 300%   | 48       | 438      | 26%        | 08      |
| CULLMAN                                  | 0250100 | 1988:          | 0     | 1    | 4      | 38       | 118      | 349        | 43      |
| (12,769)                                 |         | 1987:          | 3     | 0    | 6      | 34       | 67       | 425        | 35      |
|  |         | % Change       | -100% | -    | -33%   | 12%      | 76%      | -18%       | 23%     |
| ENTERPRISE                               | 0190200 | 1988:          | 3     | 7    | 16     | 169      | 239      | 892        | 38      |
| (20,101)                                 |         | 1987:          | 0     | 12   | 18     | 107      | 295      | 1014       | 39      |
| and the second second                    |         | % Change       | -     | -42% | -118   | 58%      | -19%     | -12%       | -38     |

HOMI RAPE ROBB ASSLT BURG LARC MVT

| $\begin{array}{cccccccccccccccccccccccccccccccccccc$   |                |         | Carrier and |       |       |      |      |      |      |      |
|--|----------------|---------|-------------|-------|-------|------|------|------|------|------|
| % Change       0%       50%       75%       -11%       -4%       -2%       20         FAIRFTELD       0010400       1988:       3       10       75       121       238       662       13         (13,027)       1987:       0       9       66       90       261       677       10         % Change       -       11%       14%       34%       -9%       -2%       22         FORT PAYNE       0280100       1988:       0       3       6       62       100       326       3         (12,020)       0280100       1988:       0       4       8       25       75       349       4         % Change       0%       -25%       -25%       148%       33%       -7%       -1         HOMEWOOD       0011000       1988:       0       9       58       116       382       1381       16         (22,251)       011900       1988:       0       0       16       37       144       343       1         (16,748)       011900       1988:       0       0       16       37       144       343       1         (12,883)   |                | 0060100 |             | 1     | 3     |      |      |      |      | 12   |
| $\begin{array}{c} \mbox{FAIRFIELD} \\ \mbox{(13,027)} \\ \mbox{0110400} & 1988: & 3 & 10 & 75 & 121 & 238 & 662 & 13 \\ 1987: & 0 & 9 & 66 & 90 & 261 & 677 & 10 \\ & & Change & - & 118 & 148 & 348 & -98 & -28 & 22 \\ \hline \mbox{FORT PAYNE} \\ \mbox{(12,020)} \\ \mbox{0280100} & 1988: & 0 & 3 & 6 & 62 & 100 & 326 & 3 \\ 1987: & 0 & 4 & 8 & 25 & 75 & 349 & 4 \\ & & Change & 08 & -258 & -258 & 1488 & 338 & -78 & -1 \\ \hline \mbox{HOMEWOOD} \\ \mbox{021,2251} \\ \mbox{011000} & 1988: & 0 & 9 & 58 & 116 & 382 & 1381 & 16 \\ \mbox{(22,251)} \\ \mbox{0011000} & 1988: & 0 & 0 & 16 & 37 & 144 & 343 & 1 \\ \mbox{16,748} \\ \mbox{0011900} & 1988: & 0 & 0 & 16 & 37 & 144 & 343 & 1 \\ \mbox{16,748} \\ \mbox{0011900} & 1988: & 0 & 0 & 16 & 37 & 144 & 343 & 1 \\ \mbox{1987:} & 0 & 1 & 13 & 46 & 111 & 205 & 2 \\ & & & Change & 08 & -1008 & 238 & -208 & 308 & 678 & -1 \\ \hline \mbox{JASPER} \\ \mbox{(12,883)} \\ \mbox{0640100} & 1988: & 2 & 4 & 16 & 73 & 124 & 421 & 9 \\ \mbox{12,883} \\ \mbox{0640100} & 1988: & 2 & 4 & 16 & 73 & 124 & 421 & 9 \\ \mbox{1987:} & 4 & 3 & 16 & 60 & 201 & 361 & 9 \\ & & & & & & & & & & & & & & & & &$ | (12,988)       |         |             |       |       |      |      |      |      | 4    |
| (13,027)1987:<br>$1987:$<br>$0$ 09669026167710 $\&$ Change-11 $\&$ 14 $\&$ 34 $\&$ -9 $\&$ -2 $\&$ 2FORT PAYNE<br>(12,020)02801001988:<br>$1987:$<br>$0$ 036621003263(12,020)1987:<br>$1987:$<br>$1$ 04825753494 $\&$ Change<br>(22,251)00110001988:<br>$1987:$<br>$1$ 0958116382138116(16,748)00119001988:<br>$1987:$<br>$1987:$<br>$1987:$<br>$108016371443431(16,748)00119001988:1987:108016371443431(16,748)00119001988:1987:108016371443431(16,748)00119001988:1987:1987:1987:1080315802681MOUNITAIN BROOK(16,215)00103001988:1987:1987:1987:1987:108191111506653MORTHPORT(16,215)06302001988:1987:1987:111191111506653OPELIKA(24,947)04302001988:1987:1987:1111163615651115533OPELIKA(24,947)04302001988:1987:1987:1111163616651115533$  |                |         | % Change    | 08    | 50%   | 75%  | -118 | -4%  | -28  | 200% |
| $\begin{array}{cccccccccccccccccccccccccccccccccccc$   |                | 0010400 | 1988:       | 3     | 10    | 75   | 121  | 238  | 662  | 136  |
| % Change       -       11%       14%       34%       -9%       -2%       2         FORT PAYNE       0280100       1988:       0       3       6       62       100       326       3         (12,020)       0280100       1988:       0       4       8       25       75       349         % Change       0%       -25%       -25%       148%       33%       -7%       -1         HOMEWOOD       0011000       1988:       0       9       58       116       382       1381       16         (22,251)       011900       1988:       0       0       16       37       144       343       1         (16,748)       011900       1988:       0       0       16       37       144       343       1         (16,748)       011900       1988:       0       0       16       37       144       343       1         (14,748)       011900       1988:       0       0       16       37       144       343       1         (12,883)       0640100       1988:       2       4       16       73       124       421       9   | (13,027)       |         | 1987:       | 0     | 9     | 66   | 90   | 261  |      | 108  |
| (12,020)1987:<br>$1987:$<br>$0$ 0482575349<br>$33$<br>$-7$<br>$-1$ HOMEWOOD<br>(22,251)00110001988:<br>$1987:$<br>$1$ 0958116382138116(22,251)0110001988:<br>$8$ 0958116382138116(22,251)1987:<br>$8$ 1678124453119915HUEYTOWN<br>(16,748)00119001988:<br>$1987:$<br>$1987:$<br>$1987:$<br>$1987:$<br>$4$ 016371443431(16,748)00119001988:<br>$1987:$<br>$4$ 016371443431(16,748)06401001988:<br>$1987:$<br>$4$ 16602013619(12,883)06401001988:<br>$1987:$<br>$4$ 316602013619MOUNITAIN BROOK<br>(20,490)0103001988:<br>$1987:$<br>$1987:$<br>$1987:$<br>$1987:$<br>$0$ 315802681NORTHFORT<br>(16,215)06302001988:<br>$1988:$<br>$1987:$<br>$1987:$<br>$1987:$<br>$1987:$<br>$1987:$<br>$111191111506653OPELLIKA(24,947)04302001988:1987:1987:1111636156511155333OPELLIKA(24,947)04302001988:1987:1987:111112422449216651333OPELLIKA(24,947)04302001988:1987:1987:$  |                |         | % Change    | -     | 11%   | 14%  | 34%  | -9%  | -2%  | 26%  |
| $\begin{array}{cccccccccccccccccccccccccccccccccccc$   | FORT PAYNE     | 0280100 | 1988:       | 0     | 3     | 6    | 62   | 100  | 326  | 36   |
| $\begin{tabular}{ c c c c c c c c c c c c c c c c c c c$   | (12,020)       |         | 1987:       | 0     |       | 8    |      |      |      | 41   |
| $(22,251)$ 1987:1678124453119915 $\mathbb{K}$ Change -100%50%-26%-6%-16%15% $\mathbb{H}$ UEYTOWN00119001988:0016371443431 $(16,748)$ 1987:0113461112052 $\mathbb{K}$ Change0%-100%23%-20%30%67%-1JASPER06401001988:2416602013619 $(12,883)$ 06401001988:2416731244219 $(12,883)$ 06401001988:00315802681 $(20,490)$ 1987:00315802681 $(20,490)$ 1987:002161113051 $\mathbb{K}$ Change0%0%50%-6%-28%-12%-1NORTHPORT06302001988:01191111506653 $(16,215)$ 06302001988:01191111506653 $(24,947)$ 04302001988:1163615651115533 $(24,947)$ 04302001988:1163615651115533 $\mathbb{C}$ Change0%45%50%-30%4%-7%3   |                |         | % Change    | 0୫    | -25%  | -25% | 148% |      |      | -12% |
| $\begin{array}{cccccccccccccccccccccccccccccccccccc$   | HOMEWOOD       | 0011000 | 1988:       | 0     | 9     | 58   | 116  | 382  | 1381 | 161  |
| $\begin{array}{c ccccccccccccccccccccccccccccccccccc$  | (22,251)       |         | 1987:       | 1     |       |      |      |      |      | 153  |
| (16,748)1987:<br>$$$ Change011346111205<br>$23$$ 2JASPER<br>$(12,883)$ 06401001988:<br>$1987:$<br>$$$ 2416731244219 $(12,883)$ 1987:<br>$$$ 4316602013619 $(12,883)$ 1987:<br>$$$ 4316602013619 $(12,883)$ 1987:<br>$$$ 0315802681 $(20,490)$ 1988:<br>$$$ 00315802681 $(20,490)$ 1987:<br>$$$ 002161113051NORTHFORT<br>$(16,215)$ 06302001988:<br>$$$ 011911115066533OPELIKA<br>$(24,947)$ 04302001988:<br>$1987:$<br>$1987:$<br>$1987:$<br>$1 11$ 16361565111553<br>$1553$<br>$3$<br>$$$ Change31650%-30%4%-7%   |                |         | % Change    | -100% | 50%   | -26% | -68  | -16% |      | 5%   |
| $\begin{array}{cccccccccccccccccccccccccccccccccccc$   | HUEYTOWN       | 0011900 | 1988:       | 0     | 0     | 16   | 37   | 144  | 343  | 19   |
| JASPER<br>(12,883)06401001988:<br>1987:<br>$& 4$ 241673124421<br>$& 421$<br>$& 9$ 9MOUNTAIN BROOK<br>(20,490)00103001988:<br>1987:<br>$& 0$ 0315802681MOUNTAIN BROOK<br>(20,490)1988:<br>$& 987:$<br>$& 6630200$ 0315802681NORTHPORT<br>(16,215)06302001988:<br>$& 987:$<br>$& 6630200$ 11911115066533OPELIKA<br>(24,947)04302001988:<br>$& 1987:$<br>$& 1987:$<br>$& 1987:$<br>$& 111$ 16361565111553<br>$& 33$<br>$& 6639200$ 3  | (16,748)       |         | 1987:       |       |       | 13   | 46   | 111  |      | 23   |
| (12,883)1987:4316602013619 $\%$ Change-50%33%0%22%-38%17%MOUNTAIN BROOK00103001988:00315802681(20,490)1987:002161113051 $\%$ Change0%0%50%-6%-28%-12%-1NORTHPORT06302001988:01191111506653(16,215)06302001988:01191111506653 $\%$ Change0%-80%-5%-69%19%13%1OPELIKA04302001988:1163615651115533 $(24,947)$ 1987:1112422449216653% Change0%45%50%-30%4%-7%  |                |         | % Change    | 0୫    | -100% | 23%  | -20% | 30%  | 678  | -17% |
| $\begin{array}{c ccccccccccccccccccccccccccccccccccc$  |                | 0640100 | 1988:       | 2     | 4     | 16   | 73   | 124  | 421  | 95   |
| $\begin{array}{cccccccccccccccccccccccccccccccccccc$   | (12,883)       |         |             |       |       |      | 60   | 201  | 361  | 95   |
| (20,490)1987:<br>$$$ Change02161113051NORTHPORT<br>(16,215)06302001988:<br>1987:<br>$$$ Change01191111506653NORTHPORT<br>(16,215)06302001988:<br>1987:<br>$$$ Change01191111506653OPELIKA<br>(24,947)04302001988:<br>1987:<br>$$$ Change1163615651115533OPELIKA<br>$$$ Change0%45%50%-30%4%-7%   |                |         | % Change    | -50%  | 338   | 0%   | 22%  | -388 | 17%  | 08   |
| $\begin{array}{cccccccccccccccccccccccccccccccccccc$   | MOUNTAIN BROOK | 0010300 | 1988:       | 0     | 0     | 3    | 15   | 80   | 268  | 14   |
| NORTHPORT<br>(16,215)0630200 1988:<br>1987:<br>$\&$ Change0119111150665305203621265882 $\&$ Change0 $\&$ $-80$ $-5$ $-69$ 19%13%1OPELIKA<br>(24,947)04302001988:<br>1987:<br>$1$ 1163615651115533NORTHPORT<br>$1987$ :<br>$\&$ Change0 $\&$ 45%50% $-30$ 4% $-7$ %   | (20,490)       |         | 1987:       | 0     | 0     | 2    | 16   | 111  | 305  | 17   |
| (16,215)1987:<br>$$$ Change05203621265882 $$$ Change0 $$$ $-80$ $-5$ $-69$ 19 $$$ 13 $$$ 1OPELIKA<br>(24,947)04302001988:<br>1987:<br>$$$ 1163615651115533OPELIKA<br>(24,947)04302001988:<br>1987:<br>$$$ 112422449216653% Change0 $$$ 45 $$$ 50 $$$ $-30$ $$$ 4 $$$ $-7$ $$$  |                |         | % Change    | 08    | 08    | 50%  | -6%  | -28% | -12% | -18% |
| % Change       0%       -80%       -5%       -69%       19%       13%       1         OPELIKA       0430200       1988:       1       16       36       156       511       1553       3         (24,947)       1987:       1       11       24       224       492       1665       3         % Change       0%       45%       50%       -30%       4%       -7%   |                | 0630200 |             | 0     |       | 19   | 111  |      | 665  | 32   |
| OPELIKA         0430200 1988:         1         16         36         156         511         1553         3           (24,947)         1987:         1         11         24         224         492         1665         3           % Change         0%         45%         50%         -30%         4%         -7%   | (16,215)       |         | 1987:       |       |       | 20   | 362  | 126  | 588  | 27   |
| $\begin{array}{cccccccccccccccccccccccccccccccccccc$   |                |         | % Change    | 08    | -80%  | -5%  | -69% | 19%  | 138  | 19%  |
| % Change 0% 45% 50% −30% 4% −7%  |                | 0430200 |             | 1     | 16    | 36   | 156  | 511  | 1553 | 39   |
|  | (24,947)       |         |             |       |       | 24   | 224  | 492  | 1665 | 37   |
| OXFORD 0110500 1988. 0 1 9 96 122 270 4  |                |         | % Change    | 08    | 45%   | 50%  | -308 | 48   | -7%  | 5%   |
|  |                | 0110500 | 1988:       | 0     | 1     | 9    | 86   | 122  | 370  | 42   |
| (10,472) 1987: 0 1 12 71 83 386 3  | (10,472)       |         |             |       |       |      |      | 83   | 386  | 35   |
| % Change 0% 0% −25% 21% 47% −4% 2  |                |         | % Change    | 08    | 08    | -25% | 21%  | 478  | -48  | 20%  |
|  |                | 0260100 |             |       |       |      | 1.47 | 199  | 586  | 26   |
|  | (14,979)       |         |             |       |       | 18   | 157  | 147  | 605  | 34   |
|  |                |         | % Change    | -83%  | 100%  | 11%  | -68  | 35%  | -3%  | -24% |
| PRATIVILLE 0040100 1988: 0 3 24 158 195 649 5  |                | 0040100 |             |       | 3     | 24   | 158  | 195  | 649  | 52   |
|  | (21,047)       |         |             |       |       |      |      |      |      | 42   |
| 용 Change -100% 0% 300% 37% 5% 22% 2  |                |         | % Change    | -100% | 08    | 300% | 378  | 5%   | 228  | 24%  |

CITIES 10,000 - 25,000 (Continued)

| SARALAND<br>(10,619)       | 0020500 | 1988:<br>1987:<br>% Change         | 1<br>0<br>-      | 3<br>0<br>-     | 12<br>8<br>50%  | 21<br>42<br>-50%   | 131<br>90<br>46%  | 451<br>385<br>17%  | 6<br>18<br>-67%  |
|----------------------------|---------|------------------------------------|------------------|-----------------|-----------------|--------------------|-------------------|--------------------|------------------|
| SCOITSBORO<br>(14,164)     | 0390100 | 1988:<br>1987:<br>% Change         | 1<br>0<br>-      | 3<br>2<br>50%   | 7<br>9<br>−22೪  | 47<br>54<br>-13%   | 72<br>88<br>-18%  | 440<br>388<br>13%  | 39<br>37<br>5%   |
| SHEFFIELD (10,845)         | 0200100 | 1988:<br>1987:<br>% Change         | 0<br>3<br>-100%  | 3<br>1<br>200%  | 5<br>6<br>-17%  | 52<br>12<br>333%   | 93<br>141<br>-34% | 454<br>431<br>5%   | 25<br>31<br>-19% |
| SYLACAUGA (12,885)         | 0610100 | 1988:<br>1987:<br>% Change         | 1<br>1<br>0%     | 4<br>0<br>-     | 11<br>9<br>22%  | 41<br>39<br>5%     | 76<br>68<br>12%   | 363<br>375<br>-3%  | 17<br>18<br>-6%  |
| TALLADEGA<br>(19,607)      | 0610200 | 1988:<br>1987:<br>% Change         | 5<br>0<br>-      | 7<br>9<br>-22%  | 9<br>11<br>-18% | 159<br>86<br>85%   | 170<br>170<br>0%  | 504<br>457<br>10%  | 45<br>33<br>36%  |
| TROY<br>(12,904)           | 0550100 | 1988:<br>1987:<br>% Change         | 2<br>0<br>-      | 9<br>1<br>800%  | 17<br>3<br>467% | 113<br>164<br>-31% | 140<br>136<br>3%  | 499<br>563<br>-11% | 14<br>16<br>-13% |
| TUSKEGEE<br>(12,957)       | 0460100 | 1988:<br>1987:<br>% Change         | 0<br>2<br>-100%  | 13<br>6<br>117% | 15<br>14<br>7%  | 204<br>294<br>-31% | 440<br>458<br>-4% | 696<br>726<br>-4%  | 66<br>38<br>74%  |
| VESTAVIA HILLS<br>(17,497) | 0010900 | 1988:<br>1987:<br>% Change         | 0<br>1<br>-100%  | 2<br>1<br>100%  | 11<br>9<br>22%  | 12<br>16<br>-25%   | 126<br>120<br>5%  | 327<br>354<br>-8%  | 21<br>24<br>-13% |
| ES 5,000 - 10,00           | 00      |                                    |                  |                 |                 |                    |                   |                    |                  |
| ARAB<br>(6,727)            | 0500300 | 1988:<br>1987:<br>% Change         | 1<br>1<br>0%     | 0<br>0<br>0%    | 0<br>0<br>0웅    | 12<br>22<br>-45%   | 52<br>57<br>-9%   | 116<br>124<br>-6%  | 33<br>24<br>38%  |
| ATMORE<br>(8,682)          | 0300100 | 1988:(11)<br>1987:(11)<br>% Change |                  | 1<br>1<br>0%    | 10<br>3<br>233% | 48<br>61<br>-21%   | 112<br>95<br>18%  | 236<br>157<br>50%  | 12<br>7<br>71%   |
| ATTALLA<br>(7,546)         | 0310100 | 1988:<br>1987:<br>% Change         | 0<br>3<br>-100%  | 2<br>0<br>0ዓ    | 7<br>7<br>0ፄ    | 59<br>63<br>-6%    | 57<br>85<br>-33%  | 190<br>228<br>-17% | 16<br>2<br>700%  |
| BAY MINETTE<br>(8,066)     |         | 1988:<br>1987:<br>% Change         | 2<br>1<br>100% · | 0<br>1<br>-100% | 3<br>4<br>-25%  | 3<br>2<br>50%      | 27<br>37<br>-27%  | 97<br>123<br>-21%  | 8<br>11<br>-27%  |

| BOAZ<br>(6,920)       |         | 1988:<br>1987:<br>% Change     | 1<br>1<br>0%    | 2<br>3<br>-33% | 0<br>2<br>-100% | 30<br>41<br>-27%  | 79<br>47<br>68 <del>ዩ</del> | 226<br>188<br>20%  | 17<br>18<br>-68 |
|-----------------------|---------|--------------------------------|-----------------|----------------|-----------------|-------------------|-----------------------------|--------------------|-----------------|
| BREWION<br>(6,944)    |         | 1988: (9)<br>1987:<br>% Change | 0<br>0<br>0%    | 0<br>0<br>0%   | 0<br>1<br>-100% | 0<br>2<br>-100%   | 22<br>39<br>-44%            | 221<br>385<br>-43% | 1<br>9<br>-89%  |
| BRIGHTON<br>(5,038)   | 0011800 | 1988: (1)<br>1987:<br>% Change | 0<br>N/A        | 0<br>n/a       | 0<br>N/A        | 0<br>N/A          | 0<br>N/A                    | 1<br>N/A           | 0<br>N/A        |
| CHICKASAW<br>(7,409)  | 0020300 | 1988:<br>1987: (8)<br>% Change | N/A<br>0        | n/a<br>0       | N/A<br>8        | N/A<br>7          | N/A<br>46                   | N/A<br>140         | N/A<br>11       |
| CHILDERSBURG (5,184)  | 0610300 | 1988:(10)<br>1987:<br>% Change | 0<br>0<br>0ቄ    | 1<br>1<br>0೪   | 4<br>1<br>300%  | 2<br>14<br>-86%   | 17<br>46<br>-63%            | 109<br>104<br>5%   | 11<br>7<br>57%  |
| CLANION<br>(7,678)    | 0140100 | 1988:<br>1987:<br>% Change     | 0<br>0<br>0웅    | 1<br>0<br>-    | 6<br>3<br>100%  | 49<br>37<br>32%   | 72<br>74<br>−3%             | 144<br>146<br>-1%  | 13<br>6<br>117% |
| DALEVILLE<br>(5,375)  | 0260200 | 1988:<br>1987:<br>% Change     | 0<br>0<br>0%    | 2<br>2<br>0%   | 0<br>6<br>-100% | 7<br>10<br>-30%   | 42<br>39<br>8왕              | 138<br>119<br>16%  | 7<br>7<br>0%    |
| DEMOPOLIS<br>(7,767)  | 0480100 | 1988:<br>1987:<br>% Change     | 1<br>0<br>-     | 4<br>6<br>-33% | 3<br>4<br>-25%  | 66<br>69<br>-4%   | 94<br>78<br>21%             | 264<br>296<br>-11% | 7<br>3<br>133%  |
| FAIRHOPE<br>(8,295)   | 0050200 | 1988:<br>1987: (9)<br>% Change | 0<br>1<br>-100% | 4<br>0<br>-    | 4<br>2<br>100%  | 14<br>16<br>-13%  | 100<br>76<br>32%            | 231<br>157<br>47%  | 23<br>8<br>188% |
| FAYETTE<br>(5,487)    | 0320100 |                                | 0<br>3          | 1<br>2<br>-50% | 1<br>2<br>-50%  | 26<br>21<br>24%   | 44<br>36<br>22%             | 116<br>92<br>26%   | 5<br>10<br>-50% |
| FULIONDALE (6,220)    | 0011100 | 1988:<br>1987: (8)<br>% Change | 0<br>0<br>0%    | 0<br>0<br>0%   | 8<br>2<br>300%  | 15<br>5<br>200%   | 51<br>26<br>96%             | 108<br>61<br>77%   | 22<br>16<br>38% |
| GARDENDALE<br>(9,194) | 0010500 | 1988:<br>1987:<br>% Change     | 0<br>1<br>-100% | 2<br>0<br>0%   | 4<br>1<br>300%  | 6<br>9<br>-33%    | 51<br>63<br>-19%            | 172<br>152<br>13%  | 27<br>17<br>59% |
| GREENVILLE<br>(8,372) | 0100100 | 1988:<br>1987:(11)<br>% Change | 4<br>1<br>300%  | 2<br>5<br>-60% | 9<br>6<br>50%   | 145<br>147<br>-1% | 126<br>72<br>75%            | 333<br>271<br>23%  | 18<br>14<br>29% |

| GUNTERSVILLE | 0500200  | 1988:      | 1     | 2     | 2    | 29   | 105  | 333  | 40   |  |
|--------------|----------|------------|-------|-------|------|------|------|------|------|--|
| (7,185)      |          | 1987:      | 2     | 2     | 3    | 28   | 88   | 256  | 21   |  |
| 0.000        |          | % Change   |       |       | -33% | 4%   | 19%  | 30%  | 90%  |  |
| HALEYVILLE   | 0670200  | 1988:      | 0     | 2     | 2    | 9    | 44   | 92   | 9    |  |
| (5,051)      |          | 1987:      | 0     | 0     | ō    | 4    | 11   | 85   | 10   |  |
| (5)(51)      |          | % Change   | 0%    | -     | -    | 125% | 300% | 88   | -10% |  |
| HAMILTON     | 0490100  | 1988.      | 0     | 0     | 2    | 4    | 26   | 70   | 8    |  |
| (5,539)      | 0.000000 | 1987:      | 1     | Ő     | õ    | 2    | 33   | 67   | 20   |  |
| (3)3337      |          | % Change   | -     | -     | -    | 100% | -21% | 48   | -60% |  |
| HARTSELLE    | 0520200  | 1988.      | 0     | 0     | 4    | 25   | 61   | 195  | 12   |  |
| (9,903)      | 0520200  | 1987:      | 0     | 1     | 5    | 27   | 90   | 230  | 14   |  |
| (9,903)      |          | % Change   |       | -100% | -20% | -78  | -32% | -15% | -148 |  |
|              |          | 1000       |       |       |      |      |      |      |      |  |
| IRONDALE     | 0011300  |            | 0     | 2     | 9    | 17   | 97   | 2.52 | 38   |  |
| (9,638)      |          | 1987:      | 0     | 3     | 12   | 43   | 113  | 290  | 36   |  |
|              |          | % Change   | 08    | -338  | -25% | -60% | -14% | -138 | 68   |  |
| JACKSON      | 0160100  | 1988:      | 1     | 2     | 1    | 35   | 50   | 124  | 8    |  |
| (6,194)      |          | 1987:      | 1     | 2     | 2    | 34   | 39   | 173  | 6    |  |
|              |          | % Change   | 08    | 08    | -50% | 38   | 28%  | -28% | 33%  |  |
| JACKSONVILLE | 0110200  | 1988:      | 0     | 1     | 6    | 41   | 79   | 304  | 13   |  |
| (9,793)      | 0110100  | 1987:      | 2     | 1     | 3    | 56   | 74   | 258  | 14   |  |
| (5)//55/     |          | % Change   |       | 08    | 100% | -27% | 78   | 18%  | -78  |  |
| TANENUT      | 0120200  | 1000.      | 0     | 0     | F    | 20   | 40   | 00   | 1    |  |
| LANEIT       | 0120200  |            | 0     | 0     | 5    | 39   | 40   | 82   | 1    |  |
| (7,975)      |          | 1987:      | 2     | 4     | 8    | 49   | 83   | 134  | 12   |  |
|              |          | % Change   | -100% | -100% | -38% | -20% | -52% | -39% | -92% |  |
| LEEDS        | 0010600  |            | 0     | 4     | 10   | 21   | 58   | 281  | 27   |  |
| (9,628)      |          | 1987:      | 2     | 2     | 5    | 18   | 68   | 2.25 | 39   |  |
|              |          | % Change   | -100% | 100%  | 100% | 17%  | -15% | 25%  | -31% |  |
| MADISON      | 0470200  | 1988: (11) | ) 0   | 2     | 3    | 17   | 97   | 323  | 23   |  |
| (5,877)      |          | 1987:      | 1     | 2     | 6    | 28   | 106  | 321  | 13   |  |
|              |          | % Change   |       | 08    | -50% |      | -88  | 18   | 778  |  |
| MIDFIELD     | 0010700  | 1988.      | 1     | 0     | 22   | 13   | 61   | 295  | 62   |  |
| (6,169)      | 0010/00  | 1987:      | 1     | 2     | 38   | 26   | 53   | 300  | 59   |  |
| (0)1037      |          | % Change   |       | -100% | -428 | -50% | 15%  | -28  | 5%   |  |
|              |          |            | 0.9   | T00.9 |      |      | 1.70 | 2.0  |      |  |
| MONROEVILLE  | 0510100  | 1988:      | 2     | 6     | 3    | 75   | 66   | 208  | 7    |  |
| (5,765)      |          | 1987:      | 1     | 0     | 2    | 43   | 47   | 140  | 3    |  |
|              |          | % Change   | 100%  | -     | 50%  | 748  | 40%  | 498  | 133% |  |
|              |          |            |       |       |      |      |      |      |      |  |

|   |                  |          |            | 2.51  |      | 1.000 | . LOLLI | Done | LINIC | LIAT. |  |
|---|------------------|----------|------------|-------|------|-------|---------|------|-------|-------|--|
| T | IES 5,000 - 10,0 | 00 (Cont | inued)     |       |      |       |         |      |       |       |  |
|   | MUSCLE SHOALS    | 0200300  |            | 0     | 1    | 12    | 21      | 81   | 369   | 41    |  |
|   | (9,523)          |          | 1987:      | 0     | 1    | 9     | 15      | 81   | 389   | 44    |  |
|   |                  |          | % Change   | 08    | 08   | 33%   | 40%     | 08   | -5%   | -7%   |  |
|   | OPP              | 0230200  |            | 0     | 1    | 2     | 23      | 67   | 110   | 11    |  |
|   | (7,074)          |          | 1987:      | 0     | 0    | 0     | 9       | 64   | 115   | 10    |  |
|   |                  |          | % Change   | 08    | -    | -     | 156%    | 5%   | -4%   | 10%   |  |
|   | PELHAM           | 0590600  | 1988:      | 0     | 2    | 4     | 13      | 71   | 225   | 26    |  |
|   | (9,221)          |          | 1987:      | 0     | 1    | 5     | 28      | 70   | 263   | 34    |  |
|   |                  |          | % Change   | 0%    | 100% | -20%  | -54%    | 1%   | -14%  | -248  |  |
|   | PELL CITY        | 0580100  | 1988:      | 0     | 5    | 3     | 45      | 40   | 287   | 22    |  |
|   | (8,123)          |          | 1987:      | 3     | 2    | 1     | 14      | 55   | 178   | 24    |  |
|   |                  |          | % Change   | -100% | 150% | 200%  | 2218    | -27% | 61%   | -88   |  |
|   | PIEDMONT         | 0110300  | 1988:      | 2     | 0    | 2     | 33      | 37   | 119   | 25    |  |
|   | (5,536)          |          | 1987:      | 1     | 0    | 1     | 52      | 24   | 122   | 17    |  |
|   |                  |          | % Change   | 100%  | 08   | 100%  | -378    | 54%  | -28   | 47%   |  |
|   | PLEASANT GROVE   | 0011400  | 1988:      | 0     | 0    | 1     | 14      | 20   | 114   | 5     |  |
|   | (7,656)          |          | 1987: (11) | 0     | 0    | 3     | 12      | 19   | 58    | 3     |  |
|   |                  |          | % Change   | 0%    | 08   | -67%  | 17%     | 5%   | 97%   | 67%   |  |
|   | RAINBOW CITY     | 0310500  | 1988:      | 0     | 2    | 1     | 3       | 31   | 116   | 6     |  |
|   | (7,222)          |          | 1987:      | 0     | 1    | 0     | 2       | 38   | 127   | 10    |  |
|   |                  |          | % Change   | 08    | 100% | -     | 50%     | -18% | -98   | -40%  |  |
|   | ROANOKE          | 0560100  | 1988:      | 0     | 1    | 2     | 9       | 29   | 54    | 4     |  |
|   | (6,131)          |          | 1987:      | 1     | 1    | 1     | 26      | 64   | 104   | 16    |  |
|   |                  |          | 8 Change   | -100% | 0%   | 100%  | -65%    | -55% | -48%  | -75%  |  |
|   | RUSSELLVILLE     | 0330100  | 1988:      | 2     | 0    | 5     | 37      | 51   | 133   | 10    |  |
|   | (8,447)          |          | 1987:      | 0     | 0    | 1     | 33      | 45   | 180   | 8     |  |
|   |                  |          | % Change   | -     | 08   | 400%  | 12%     | 13%  | -26%  | 25%   |  |
|   | SOUTHSIDE        | 0310700  | 1988:      | 0     | 0    | 0     | 5       | 14   | 36    | 3     |  |
|   | (5,343)          |          | 1987:      | 0     | 0    | 0     | 2       | 26   | 36    | 2     |  |
|   |                  |          | % Change   | 08    | 0%   | 0%    | 150%    | -46% | 0%    | 50%   |  |
|   | TARRANT CITY     | 0010800  | 1988:      | 2     | 2    | 18    | 29      | 121  | 307   | 39    |  |
|   | (8,213)          |          | 1987:      | 0     | 0    | 29    | 33      | 134  | 322   | 50    |  |
|   |                  |          | % Change   | -     | -    | -38%  | -12%    | -10% | -5%   | -22%  |  |
|   | TUSCUMBIA        | 0200200  | 1988:      | 0     | 0    | 3     | 32      | 71   | 197   | 16    |  |
|   | (8,926)          |          | 1987:      | 0     | 0    | 5     | 46      | 99   | 226   | 26    |  |
|   |                  |          | % Change   | 08    | 08   | -40%  | -308    | -28% | -13%  | -388  |  |
|   |                  |          |            |       |      |       |         |      |       |       |  |

CIT

|                         |          |                                    | HOMI            | RAPE            | ROBB            | ASSLT            | BURG             | LARC              | MVT             |  |
|-------------------------|----------|------------------------------------|-----------------|-----------------|-----------------|------------------|------------------|-------------------|-----------------|--|
| CITIES 5,000 - 10,00    | 0 (Cont: | inued)                             |                 |                 |                 |                  |                  |                   |                 |  |
| VALLEY<br>(9,154)       | 0120400  | 1988:<br>1987:<br>% Change         | 1<br>1<br>0%    | 3<br>1<br>200%  | 8<br>8<br>0%    | 30<br>23<br>30%  | 77<br>86<br>-10% | 264<br>266<br>-1% | 10<br>8<br>25%  |  |
| WETUMPKA<br>(5,087)     | 0290100  | 1988:<br>1987:<br>% Change         | 1<br>0<br>-     | 1<br>0<br>-     | 5<br>11<br>-55% | 20<br>38<br>-47% | 49<br>42<br>17%  | 197<br>202<br>-2% | 14<br>11<br>27% |  |
| CITIES 1,000 - 5,000    | <u>)</u> |                                    |                 |                 |                 |                  |                  |                   |                 |  |
| ABBEVILLE<br>(2,899)    | 0370100  | 1988:(10)<br>1987:(11)<br>% Change | 0<br>1<br>-100% | 0<br>1<br>-100% | 1<br>0<br>-     | 4<br>3<br>33%    | 14<br>9<br>56%   | 21<br>25<br>-16%  | 1<br>0<br>-     |  |
| ADAMSVILLE<br>(4,774)   | 0012200  | 1988:<br>1987:<br>% Change         | 0<br>0<br>0%    | 0<br>1<br>-100% | 2<br>2<br>0%    | 35<br>5<br>600%  | 24<br>45<br>-47% | 83<br>82<br>1%    | 9<br>9<br>0%    |  |
| ALICEVILLE<br>(3,206)   | 0540100  | 1988:(11)<br>1987:<br>% Change     | 0<br>0<br>0웅    | 3<br>0<br>-     | 1<br>0<br>-     | 35<br>20<br>75%  | 23<br>32<br>-28% | 68<br>86<br>-21%  | 5<br>4<br>25%   |  |
| ARDMORE (1,564)         | 0440200  | 1988:(9)<br>1987:(11)<br>% Change  | 0<br>0<br>0୫    | 0<br>0<br>0%    | 1<br>0<br>-     | 1<br>1<br>0%     | 6<br>5<br>20%    | 10<br>12<br>-17%  | 0<br>2<br>-100% |  |
| ASHFORD<br>(2,093)      | 0380200  | 1988:<br>1987:<br>% Change         | 0<br>0<br>0%    | 1<br>1<br>0%    | 0<br>1<br>-100% | 3<br>8<br>-63%   | 29<br>22<br>32%  | 50<br>59<br>-15%  | 2<br>3<br>-33%  |  |
| ASHLAND<br>(1,844)      | 0170100  | 1988:<br>1987:<br>% Change         | 0<br>0<br>0ቄ    | 0<br>0<br>0%    | 0<br>0<br>0%    | 1<br>1<br>0%     | 3<br>8<br>-63%   | 15<br>18<br>-17%  | 2<br>2<br>0%    |  |
| BAYOU LA BATRE (2,254)  | 0020600  | 1988:<br>1987:<br>% Change         | 0<br>0<br>0%    | 0<br>0<br>0%    | 1<br>2<br>-50%  | 64<br>42<br>52%  | 60<br>98<br>-39% | 156<br>105<br>49% | 16<br>12<br>33% |  |
| BLOUNTSVILLE<br>(1,660) | 0080200  | 1988:(11)<br>1987:(10)<br>% Change | 0<br>0<br>0%    | 1<br>0<br>-     | 0<br>0<br>0%    | 2<br>3<br>-33%   | 8<br>7<br>148    | 10<br>15<br>-33%  | 7<br>3<br>133%  |  |
| BRIDGEPORT (2,867)      | 0390200  | 1988:<br>1987: (2)<br>% Change     | N/A<br>0        | N/A<br>0        | N/A<br>0        | N/A<br>0         | N/A<br>5         | N/A<br>0          | N/A<br>2        |  |
| BRUNDIDGE<br>(3,351)    | 0550200  | 1988:<br>1987:<br>% Change         | 0<br>0<br>0%    | 3<br>1<br>200%  | 0<br>1<br>-100% | 22<br>46<br>-52% | 48<br>43<br>12%  | 65<br>65<br>0%    | 2<br>4<br>-50%  |  |

| BUTLER<br>(1,820)      | 0150100 | 1988:<br>1987: (6)<br>% Change     | N/A<br>0     | N/A<br>0        | N/A<br>0     | N/A<br>0         | N/A<br>0         | N/A<br>0         | N/A<br>0        |
|------------------------|---------|------------------------------------|--------------|-----------------|--------------|------------------|------------------|------------------|-----------------|
| CALERA<br>(2217)       | 0590100 | 1988:(7)<br>1987:<br>% Change      | l<br>n/a     | 0<br>N/A        | 0<br>N/A     | 4<br>N/A         | 13<br>N/A        | 24<br>N/A        | 4<br>N/A        |
| CAMDEN<br>(2,302)      | 0660100 | 1988:<br>1987: (3)<br>% Change     | n/a<br>0     | N/A<br>0        | n/a<br>0     | N/A<br>0         | N/A<br>0         | N/A<br>0         | N/A<br>0        |
| CAMP HILL<br>(1,478)   | 0620300 | 1988:(4)<br>1987:(10)<br>% Change  | 0<br>0<br>0% | 0<br>1<br>-100% | 3<br>0<br>-  | 2<br>4<br>-50%   | 8<br>22<br>-64%  | 6<br>12<br>-50%  | 0<br>0<br>0%    |
| CARBON HILL<br>(2418)  | 0640200 | 1988:<br>1987:<br>% Change         | 0<br>0<br>0% | 0<br>0<br>0%    | 0<br>0<br>0ቄ | 0<br>0<br>0%     | 0<br>0<br>0%     | 0<br>0<br>0୫     | 0<br>0<br>0%    |
| CEDAR BLUFF<br>(1,166) | 0130200 | 1988:(8)<br>1987: (8)<br>% Change  | 0<br>0<br>0% | 0<br>0<br>0%    | 0<br>0<br>0% | 3<br>3<br>0%     | 4<br>4<br>0%     | 9<br>8<br>13%    | 0<br>0<br>0ቼ    |
| CENTRE<br>(2,270)      | 0130100 | 1988:<br>1987:<br>% Change         | 0<br>0<br>0% | 0<br>0<br>0ዩ    | 1<br>0<br>-  | 6<br>1<br>500%   | 31<br>33<br>-6%  | 53<br>65<br>-18% | 8<br>7<br>14%   |
| CENTERVILLE<br>(2,548) | 0070100 | 1988:(2)<br>1987: (5)<br>% Change  | 0<br>0<br>0% | 0<br>0<br>0%    | 0<br>0<br>0% | 1<br>0<br>-      | 2<br>0<br>-      | 4<br>3<br>33%    | 0<br>0<br>0%    |
| CHATOM<br>(1,239)      | 0650300 | 1988:<br>1987: (6)<br>% Change     | 0<br>0<br>0% | 0<br>0<br>0%    | 0<br>0<br>0% | 0<br>0<br>0%     | 0<br>0<br>0욱     | 0<br>0<br>0웅     | 0<br>0<br>0%    |
| CHEROKEE<br>(1,580)    | 0200400 | 1988:<br>1987:<br>% Change         | 0<br>0<br>0% | 0<br>0<br>0ዩ    | 0<br>0<br>0% | 1<br>2<br>-50%   | 0<br>1<br>-100%  | 2<br>6<br>-67%   | 0<br>0<br>0%    |
| CITRONELLE<br>(3,325)  | 0020400 | 1988:<br>1987:<br>% Change         | 0<br>0<br>0% | 0<br>1<br>-100% | 1<br>0<br>-  | 3<br>4<br>-25%   | 48<br>37<br>30%  | 44<br>24<br>83%  | 3<br>6<br>-50%  |
| COOSADA<br>(1,158)     | 0290400 | 1988:(7)<br>1987:(10)<br>% Change  | 0<br>0<br>0% | 0<br>0<br>0Ზ    | 0<br>0<br>0% | 0<br>2<br>-100%  | 0<br>2<br>-100%  | 2<br>5<br>-60%   | 0<br>1<br>-100% |
| CORDOVA<br>(2,697)     | 0640300 | 1988:(11)<br>1987: (3)<br>% Change | 0<br>0<br>0% | 0<br>0<br>0ዩ    | 0<br>0<br>0% | 15<br>1<br>1400% | 27<br>1<br>2600% | 27<br>1<br>2600% | 7<br>1<br>600%  |

| COTTONWOOD<br>(1,374) | 0380500 | 1988:(8)<br>1987: (3)<br>% Change  | 0<br>0<br>0%    | 0<br>0<br>0%    | 0<br>0<br>0%    | 0<br>1<br>-100%  | 4<br>1<br>300%   | 2<br>0<br>-       | 0<br>0<br>0%     |
|-----------------------|---------|------------------------------------|-----------------|-----------------|-----------------|------------------|------------------|-------------------|------------------|
| CREOLA<br>(2,193)     | 0021200 | 1988:<br>1987:<br>% Change         | 0<br>2<br>-100% | 0<br>2<br>-100% | 2<br>3<br>-33%  | 1<br>4<br>-75%   | 30<br>43<br>-30% | 47<br>39<br>21%   | 2<br>3<br>-33%   |
| DADEVILLE<br>(3,161)  | 0620200 | 1988:<br>1987:<br>% Change         | 0<br>0<br>0%    | 0<br>2<br>-100% | 0<br>0<br>0%    | 4<br>7<br>-43%   | 15<br>7<br>1148  | 4<br>14<br>-71%   | 2<br>1<br>100%   |
| DAPHNE<br>(4,340)     | 0050800 | 1988:<br>1987<br>% Change          | 0<br>0<br>0%    | 1<br>0<br>-     | 6<br>6<br>0%    | 4<br>13<br>-69%  | 116<br>86<br>35% | 369<br>260<br>42% | 28<br>10<br>180% |
| DORA<br>(2,314)       | 0640400 | 1988:<br>1987:<br>% Change         | 0<br>0<br>0%    | 0<br>1<br>-100% | 1<br>3<br>-67%  | 15<br>24<br>-38% | 32<br>28<br>14%  | 36<br>50<br>-28%  | 4<br>13<br>-69%  |
| EAST BREWION (3,133)  | 0300300 | 1988:<br>1987:<br>% Change         | 0<br>0<br>0%    | 1<br>0<br>-     | 0<br>0<br>0%    | 9<br>4<br>125%   | 24<br>22<br>9%   | 43<br>42<br>2%    | 2<br>0<br>-      |
| ECLECTIC (1,230)      | 0290300 | 1988:<br>1987: (9)<br>% Change     | 1<br>0<br>-     | 1<br>0<br>-     | 1<br>0          | 6<br>4           | 10<br>10<br>0%   | 29<br>9<br>222%   | 0<br>0<br>0%     |
| ELBA<br>(4,226)       | 0190100 |                                    | 0<br>1<br>-100% | 0<br>2<br>-100% | ]<br>1<br>0%    | 15<br>33<br>-55% | 39<br>16<br>144% | 80<br>96<br>-17%  | 1<br>4<br>-75%   |
| EUTAW<br>(2,412)      | 0350100 |                                    | 0<br>0          | 0<br>1<br>-100% | 1<br>2<br>-50%  | 23<br>15<br>53%  | 47<br>21<br>1248 | 48<br>61<br>-21%  | 4<br>0<br>-      |
| EVERCREEN<br>(4,103)  | 0210100 | 1988:(11)<br>1987:<br>% Change     | 0<br>0<br>0%    | 1<br>0<br>-     | 4<br>1<br>300%  | 7<br>10          | 23<br>13<br>77%  | 42<br>58<br>-28%  | 4<br>2<br>100%   |
| FALKVILLE<br>(1,196)  | 0520400 |                                    | 0<br>0<br>0%    | 0<br>0<br>0%    | 0<br>1<br>-100% | 1<br>3<br>-67%   | 4<br>4<br>0%     | 10<br>9<br>11%    | 1<br>1<br>0%     |
| FLOMATON<br>(1,860)   | 0300400 | 1988:(11)<br>1987:(11)<br>% Change | 0<br>0<br>0%    | 0<br>0<br>0%    | 1<br>0<br>-     | 8<br>3<br>167ቄ   | 8<br>11<br>-27%  | 46<br>33<br>39%   | 1<br>2<br>-50%   |
| FLORALA<br>(1,830)    | 0230300 | 1988:(11)<br>1987:(11)<br>% Change | 0<br>0<br>0%    | 0<br>0<br>0%    | 0<br>0<br>0응    | 0<br>0<br>0욱     | 17<br>20<br>-15% | 5<br>19<br>-74%   | 0<br>1<br>-100%  |

| CITIES 1,000 - | 5,000 | (Continued) |
|----------------|-------|-------------|
|----------------|-------|-------------|

| FOLEY<br>(4,786)        | 0050300 | 1987:                              | 0<br>1         | 1<br>0          | 3<br>2          | 34<br>24         | 88<br>75         | 150<br>129       | 9<br>16        |  |
|-------------------------|---------|------------------------------------|----------------|-----------------|-----------------|------------------|------------------|------------------|----------------|--|
|                         |         | % Change                           | -100%          | · · · ·         | 50%             | 42%              | 178              | 16%              | -44%           |  |
| FORT DEPOSIT<br>(1,523) | 0450100 | 1988:<br>1987: (5)<br>% Change     | N/A<br>0       | N/A<br>0        | N/A<br>0        | n/a<br>0         | N/A<br>1         | N/A<br>4         | N/A<br>0       |  |
| GENEVA<br>(4,771)       | 0340100 | 1988:<br>1987:<br>% Change         | 3<br>0<br>-    | 1<br>1<br>0%    | 0<br>0<br>0%    | 14<br>8<br>75%   | 17<br>21<br>-19% | 52<br>65<br>-20% | 4<br>3<br>33%  |  |
| GLENCOE<br>(4,956)      | 0310400 | 1988:<br>1987:<br>% Change         | 1<br>0<br>-    | 0<br>0<br>0%    | 1<br>1<br>0%    | 10<br>12<br>-17% | 32<br>45<br>-29% | 71<br>83<br>-14% | 6<br>4<br>50%  |  |
| GOODWATER<br>(1,841)    | 0220100 | 1988:<br>1987:<br>% Change         | 2<br>1<br>100% | 0<br>0<br>0%    | 0<br>1<br>-100% | 1<br>1<br>0%     | 4<br>13<br>-69%  | 11<br>27<br>-59% | 0<br>0<br>0%   |  |
| GORDO<br>(2,121)        | 0540200 | 1988:(10)<br>1987:(10)<br>% Change | 0<br>0<br>0%   | 0<br>0<br>0%    | 0<br>1<br>-100% | 0<br>5<br>-100%  | 7<br>7<br>0%     | 11<br>7<br>57%   | 0<br>0<br>0%   |  |
| GRAYSVILLE<br>(2,660)   | 0011600 | 1988:<br>1987:<br>% Change         | 0<br>0<br>0%   | 0<br>0<br>0%    | 3<br>0<br>-     | 18<br>18<br>0%   | 17<br>34<br>-50% | 61<br>70<br>-13% | 8<br>4<br>100% |  |
| GREENSBORO<br>(3,155)   | 0360100 | 1988:(11)<br>1987:(11)<br>% Change | 2<br>0<br>-    | 2<br>0<br>-     | 0<br>0<br>0%    | 7<br>5<br>40%    | 28<br>22<br>27%  | 13<br>15<br>-13% | 1<br>2<br>-50% |  |
| GROVE HILL<br>(1,944)   | 0160300 | 1988:<br>1987: (4)<br>% Change     | N/A<br>0       | N/A<br>0        | N/A<br>0        | N/A<br>0         | N/A<br>0         | N/A<br>0         | N/A<br>0       |  |
| GUIN<br>(2,536)         | 0490300 | 1988:(11)<br>1987:<br>% Change     | 0<br>0<br>0%   | 0<br>0<br>08    | 0<br>1<br>-100% | 0<br>0<br>0%     | 7<br>7<br>0ቄ     | 11<br>11<br>0%   | 1<br>4<br>-75% |  |
| GULF SHORES<br>(2,522)  | 0050400 | 1988:<br>1987:<br>% Change         | 0<br>0<br>0%   | 0<br>2<br>-100% | 1<br>3<br>-67%  | 6<br>12<br>-50%  | 99<br>93<br>6%   | 332<br>323<br>3% | 14<br>14<br>0% |  |
| HANCEVILLE (2,356)      | 0250200 | 1988:(8)<br>1987: (5)<br>% Change  | 0<br>0<br>0%   | 0<br>0<br>0%    | 0<br>0<br>0%    | 0<br>0<br>0웅     | 6<br>5<br>20%    | 9<br>3<br>200%   | 2<br>0<br>-    |  |
| HARIFORD<br>(2,657)     | 0340300 | 1988:(8)<br>1987:<br>% Change      | 0<br>0<br>0왕   | 0<br>0<br>0%    | 0<br>0<br>0웅    | 0<br>1<br>-100%  | 0<br>0<br>0ዩ     | 1<br>0<br>-      | 0<br>0<br>0용   |  |
|                         |         |                                    |                |                 |                 |                  |                  |                  |                |  |

| HEADLAND<br>(3,370) | 0370200 | 1988:<br>1987:        | 0   | 0<br>1 | 2<br>1 | 10<br>15 | 17<br>45 | 88<br>99 | 2<br>0 |
|---------------------|---------|-----------------------|-----|--------|--------|----------|----------|----------|--------|
| (3,3707             |         | % Change              |     | -100%  | 100%   | -33%     | -62%     | -118     | -      |
| HEFLIN              | 0180100 |                       | 0   | 0      | 1      | 0        | 6        | 10       | 8      |
| (2,981)             |         | 1987: (11)            | 0   | 0      | 1      | 3        | 10       | 7        | 5      |
|                     |         | % Change              | 0%  | 08     | 08     | -100%    | -40%     | 43%      | 60%    |
| HELENA              | 0590700 | 1988: (10)            | 0   | 2      | 0      | 4        | 10       | 32       | 4      |
| (3,620)             |         | 1987: (4)             | 0   | 0      | 0      | 0        | 8        | 3        | 1      |
|                     |         | % Change              | 0%  | -      | 08     | -        | 25%      | 967%     | 300%   |
| HOKES BLUFF         | 0310600 | 1988:                 | 0   | 1      | 0      | 2        | 18       | 13       | 1      |
| (3,738)             |         | 1987:(11)             | 0   | 0      | 0      | 1        | 5        | 11       | 1      |
|                     |         | % Change              | 08  | -      | 0%     | 100%     | 260%     | 18%      | 08     |
| JEMISON             | 0140300 | 1988: (10)            | 0   | 0      | 0      | 1        | 12       | 9        | 2      |
| (1,891)             |         | 1987: (11)            | 0   | 0      | 0      | 1        | 14       | 10       | 1      |
|                     |         | % Change              | 08  | 0%     | 08     | 08       | -14%     | -10%     | 100%   |
| KILLEN              | 0410700 | 1988:                 | 0   | 0      | 1      | 0        | 15       | 21       | 0      |
| (1,021)             |         | 1987:                 | 0   | 0      | 0      | 0        | 14       | 28       | 3      |
|                     |         | % Change              | 08  | 08     | -      | 08       | 78       | -25%     | -100%  |
| KIMBERLY            | 0012900 | 1988:                 | 0   | 0      | 1      | 0        | 6        | 0        | 1      |
| (1,032)             |         | 1987:                 | 0   | 0      | 0      | 1        | 8        | 3        | 1      |
|                     |         | <pre>% Change:</pre>  | 08  | 08     | -      | -100%    | -25%     | -100%    | 0%     |
| LAFAYEITE           | 0120100 | 1988:                 | 2   | 1      | 1      | 49       | 25       | 109      | 2      |
| (3,428)             |         | 1987:                 | 2   | 1      | 1      | 70       | 31       | 89       | 5      |
|                     |         | % Change              | 08  | 0%     | 0%     | -30%     | -198     | 22%      | -60%   |
| LEIGHTON            | 0200500 | 1988:                 | N/A |        | N/A    |          | N/A      |          | N/A    |
| (1,361)             |         | 1987: (5)<br>% Change | 0   | 0      | 0      | 3        | 3        | 4        | 0      |
| LEVEL PLAINS        | 0260300 |                       | 0   | 0      | 1      | 0        | 15       | 17       | 1      |
| (1,085)             |         | 1987:                 | 0   | 0      | 0      | 5        | 16       | 25       | 1      |
|                     |         | % Change              | 08  | 68     | -      | -100%    | -68      | -32%     | 80     |
| LINCOLN             | 0610400 |                       | 0   | 0      | 0      | 15       | 27       | 70       | 13     |
| (2,787)             |         | 1987:                 | 0   | 0      | 1      | 1        | 33       | 76       | 4      |
|                     |         | % Change              | 0%  | 08     | -1008  | 1400%    | -18%     | -8%      | 225%   |
| LINDEN              | 0480200 | 1988: (11)            | 0   | 0      | 0      | 9        | 6        | 33       | 1      |
| (2,641)             |         | 1987:                 | 0   | 0      | 0      | 29       | 26       | 45       | 2      |
|                     |         | % Change              | 0%  | 0%     | 0%     | -69%     | -77%     | -27%     | -50%   |
|                     |         |                       |     |        |        |          |          |          |        |

•

| LINEVILLE   | 0170200    |                     | 0        | 0     | 0      | 0        | 0     | 0          | 0      |  |
|-------------|------------|---------------------|----------|-------|--------|----------|-------|------------|--------|--|
| (2,261)     |            | 1987: (4)           |          | 0     | 0      | 1        | 4     | 8          | 0      |  |
|             |            | <pre>% Change</pre> | 0୫       | 0%    | 08     | -100%    | -100% | -100%      | 08     |  |
| LIPSCOMB    | 0012000    | 1988: (2)           | 0        | 0     | 0      | 0        | 3     | 2          | 1      |  |
| (3,647)     |            | 1987:               | N/A      | N/A   | N/A    |          | N/A   | N/A        |        |  |
|             |            | % Change            |          |       |        |          |       | 10/11      | 14/ 11 |  |
| LITTLEVILLE | 0200600    | 1988:(1)            | 0        | 0     | 0      | 0        | 1     | 0          | 0      |  |
| (1,253)     | 0100000    | 1987: (8)           | 0        | 0     | 0      | 1        | 2     | 11         | 0      |  |
|             |            | % Change            | 08       | 08    |        | -100%    |       | -100%      | 0%     |  |
| LIVINGSTON  | 0600200    | 1088.               | 0        | 0     | 1      | 0        | 22    | <b>C</b> 0 | 2      |  |
| (3,386)     | 0000200    | 1987:               | 1        | 0     | 1<br>4 | 9        | 23    | 69         | 3      |  |
| (3) 3007    |            | % Change            |          | 08    | -75%   | 7<br>29원 | 38    | 96         | 3      |  |
|             |            | 8 Change            | -1008    | 08    | -/24   | 298      | -398  | -28%       | 08     |  |
| LUVERNE     | 0240100    |                     | 1        | 0     | 1      | 7        | 9     | 29         | 1      |  |
| (2,439)     |            | 1987:(11)           | 0        | 0     | 1      | 6        | 4     | 25         | 1      |  |
|             |            | % Change            | <u>_</u> | 0%    | 08     | 17%      | 125%  | 16%        | 08     |  |
| MARION      | 0530100    | 1988:               | 2        | 1     | 2      | 68       | 62    | 133        | 6      |  |
| (4,714)     |            | 1987:               | 0        | 0     | 1      | 59       | 113   | 179        | 4      |  |
|             |            | % Change            | -        | -     | 100%   | 15%      | -45%  | -26%       | 50%    |  |
| MILLBROOK   | 0290600    | 1988: (4)           | 0        | 0     | 4      | 0        | 4     | 3          | 0      |  |
| (4,963)     |            | 1987:               | 0        | 1     | 6      | 16       | 77    | 87         | 2      |  |
|             |            | % Change            | 0%       | -100% | ~      | -100%    | -95%  |            | -100%  |  |
| MONTEVALLO  | 0590300    | 1988:               | 0        | 0     | 1      | 11       | 43    | 105        | 5      |  |
| (4,294)     | 0.020.0200 | 1987:               | Ő        | Ő     | 0      | 8        | 15    | 57         | 4      |  |
|             |            | % Change            | 08       | 08    | -      | 38%      | 187%  | 848        | 25%    |  |
| MOODY       | 0580600    | 1988.               | 1        | 1     | 2      | 52       | 45    | 82         | 17     |  |
| (2,179)     | 0500000    | 1987:               | 2        | 1     | 1      | 31       | 64    | 02<br>77   | 9      |  |
| 12/2/2/     |            | % Change            | -50%     | 08    | 100%   | 688      | -30%  | 68         | 89%    |  |
| MOULTON     | 0400100    | 1000                | ~        |       |        |          |       |            |        |  |
| (3,365)     | 0420100    |                     | 0        | 0     | 2      | 12       | 20    | 58         | 6      |  |
| (3,303)     |            | 1987:               | 0        | 0     | 1      | 6        | 50    | 90         | 8      |  |
|             |            | % Change            | 08       | 08    | 100%   | 100%     | -60%  | -36%       | -25%   |  |
| MOUNDVILLE  | 0360200    | 1988: (10)          | 0        | 0     | 0      | 4        | 5     | 11         | 0      |  |
| (1,210)     |            | 1987:(10)           | 0        | 0     | 0      | 1        | 3     | 8          | 1      |  |
|             |            | % Change            | 08       | 0%    | 0%     | 300%     | 67%   | 38%        | -100%  |  |
| MT. VERNON  | 0020800    | 1988: (9)           | 0        | 0     | 0      | 5        | 4     | 5          | 0      |  |
| (1,091)     |            | 1987:(10)           | 0        | 0     | 0      | 3        | 10    | 8          | 0      |  |
|             |            | % Change            | 0%       | 0%    | 0%     | 67%      | -60%  | -38%       | 08     |  |
| NEW BROCTON | 0190300    | 1988:               | 0        | 0     | 1      | 2        | 7     | 3          | 1      |  |
| (1,503)     |            | 1987:(11)           | 0        | 0     | 0      | ō        | 3     | 10         | Ō      |  |
|             |            | % Change            | 0%       | 08    | -      | -        | 133%  | -70%       | -      |  |
|             |            |                     |          |       |        |          |       | 100        |        |  |

| NEW HOPE (1,762)          | 0470400 | 1988:<br>1987:<br>% Change        | 0<br>0<br>0%   | 0<br>0<br>0%    | 0<br>0<br>0% | 10<br>7<br>43%  | 16<br>12<br>33%  | 12<br>16<br>-25% | 1<br>2<br>-50%   |
|---------------------------|---------|-----------------------------------|----------------|-----------------|--------------|-----------------|------------------|------------------|------------------|
| NEWION<br>(1,617)         | 0260500 | 1988:(8)<br>1987: (8)<br>% Change | 0<br>0<br>0%   | 0<br>0<br>0웅    | 1<br>0<br>-  | 13<br>2<br>550% | 1<br>7<br>-86%   | 7<br>15<br>-53%  | 0<br>3<br>-100%  |
| ONEONTA<br>(4,967)        | 0080100 | 1988:<br>1987:<br>% Change        | 0<br>0<br>0%   | 1<br>0<br>-     | 0<br>0<br>0% | 32<br>19<br>68% | 14<br>22<br>-36% | 97<br>106<br>-8% | 9<br>10<br>-10%  |
| ORANGE BEACH (1,474)      | 0051200 | 1988:<br>1987:<br>% Change        | 0<br>0<br>0%   | 1<br>0<br>-     | 0<br>0<br>0% | 5<br>6<br>-17%  | 80<br>43<br>86%  | 201<br>198<br>2% | 11<br>13<br>-15% |
| OWENS CROSSSRD<br>(1,002) | 0470500 | 1988:(2)<br>1987: (9)<br>% Change | 0<br>0<br>0%   | 0<br>0<br>0%    | 0<br>0<br>08 | 2<br>3<br>-33%  | 2<br>6<br>-67%   | 4<br>4<br>0%     | 1<br>0<br>-      |
| PARRISH<br>(1,622)        | 0640600 | 1988:<br>1987: (1)<br>% Change -  | 0<br>1<br>100% | 0<br>0<br>0%    | 0<br>0<br>0% | 0<br>0<br>0욱    | 0<br>0<br>0%     | 0<br>0<br>0%     | 0<br>0<br>0웅     |
| PHIL CAMPBELL<br>(1,681)  | 0330200 | 1988:(9)<br>1987:(11)<br>% Change | 0<br>0<br>0%   | 0<br>0<br>0%    | 1<br>1<br>0% | 2<br>2<br>0왕    | 3<br>9<br>-67%   | 19<br>16<br>19%  | 0<br>0<br>0%     |
| PRICEVILLE (1,186)        | 0520900 | 1988:<br>1987:<br>% Change        | 0<br>0<br>0%   | 0<br>0<br>0%    | 0<br>0<br>0% | 1<br>1<br>0%    | 13<br>16<br>-19% | 28<br>39<br>-28% | 4<br>4<br>0왕     |
| RAINSVILLE<br>(4,177)     | 0280700 | 1988:<br>1987: (8)<br>% Change    | 0<br>0<br>0%   | 0<br>0<br>0%    | 1<br>0<br>-  | 7<br>0<br>-     | 25<br>8<br>213%  | 23<br>27<br>-15% | 9<br>5<br>80%    |
| RED BAY<br>(3,004)        | 0330300 | 1988:(1)<br>1987: (7)<br>% Change | 0<br>0<br>0%   | 0<br>0<br>0%    | 0<br>0<br>0ዩ | 0<br>0<br>0%    | 1<br>8<br>-88%   | 0<br>19<br>-100% | 0<br>6<br>-100%  |
| REFORM<br>(2,244)         | 0540300 | 1988:(11)<br>1987:<br>% Change    | 0<br>0<br>0왕   | 0<br>0<br>0%    | 1<br>0<br>-  | 2<br>0          | 11<br>17<br>-35% | 26<br>10<br>160% | 0<br>1<br>-100%  |
| ROBERTSDALE (2,544)       | 0050500 | 1988:<br>1987: (6)<br>% Change    | 0<br>0<br>0%   | 0<br>1<br>-100% | 0<br>0<br>0% | 10<br>2<br>400% | 39<br>20<br>95%  | 40<br>19<br>111% | 7<br>1<br>600%   |

| SAMSON<br>(2,265)      | 0340200 | 1988:(10)<br>1987:(11)<br>% Change | 0<br>0<br>0%   | 0<br>0<br>0୫ | 0<br>1<br>-100% | 7<br>4<br>75%   | 22<br>15<br>47%  | 12<br>17<br>-29%  | 1<br>3<br>-67%  |
|------------------------|---------|------------------------------------|----------------|--------------|-----------------|-----------------|------------------|-------------------|-----------------|
| SATSUMA<br>(4,499)     | 0020700 | 1988:<br>1987:<br>% Change         | 0<br>0<br>0%   | 1<br>1<br>0% | 2<br>1<br>100%  | 6<br>12<br>-50% | 38<br>29<br>31%  | 151<br>126<br>20% | 4<br>8<br>-50%  |
| SLOCOMB<br>(2,325)     | 0340400 | 1988:(11)<br>1987:<br>% Change     | 0<br>0<br>0೪   | 0<br>0<br>0웅 | 0<br>0<br>0%    | 1<br>1<br>0%    | 12<br>9<br>33%   | 4<br>9<br>-56%    | 1<br>1<br>0%    |
| SPRINGVILLE<br>(1,809) | 0580400 | 1988:(10)<br>1987: (6)<br>% Change | 0<br>0<br>0%   | 0<br>0<br>0왕 | 0<br>0<br>0%    | 4<br>0<br>-     | 16<br>6<br>167%  | 15<br>2<br>650%   | 0<br>1<br>-100% |
| STEVENSON<br>(2,674)   | 0390300 | 1988:(6)<br>1987:<br>% Change      | 0<br>0<br>0%   | 0<br>0<br>0웅 | 0<br>0<br>0%    | 1<br>2<br>-50%  | 1<br>15<br>-93%  | 7<br>33<br>-79%   | 2<br>12<br>-83% |
| SULLIGENT<br>(2,121)   | 0400100 | 1988:(6)<br>1987:(9)<br>% Change   | 0<br>0<br>0%   | 0<br>0<br>0ዩ | 0<br>1<br>-100% | 0<br>0<br>0%    | 1<br>4<br>-75%   | 1<br>2<br>-50%    | 1<br>1<br>0%    |
| SUMITON<br>(3,037)     | 0640500 | 1988:<br>1987:<br>% Change -       | 0<br>1<br>100% | 0<br>0<br>0% | 3<br>1<br>200%  | 9<br>18<br>-50% | 35<br>27<br>30%  | 48<br>29<br>66%   | 13<br>5<br>160% |
| TALLASSEE<br>(3,815)   | 0290200 | 1988:<br>1987:<br>% Change -       | 0<br>1<br>100% | 2<br>0<br>-  | 3<br>3<br>0%    | 84<br>85<br>-1% | 89<br>66<br>35%  | 218<br>212<br>3%  | 14<br>9<br>56%  |
| THOMASVILLE<br>(4,756) | 0160200 | 1988:(3)<br>1987:<br>% Change      | 0<br>0<br>0%   | 0<br>0<br>0% | 0<br>0<br>0%    | 1<br>0<br>-     | 2<br>1<br>100%   | 8<br>8<br>0%      | 1<br>0<br>-     |
| THORSBY (1,633)        | 0140400 | 1988:<br>1987:(9)<br>% Change      | 0<br>0<br>0%   | 0<br>0<br>0% | 0<br>0<br>0%    | 1<br>0<br>-     | 2<br>6<br>-67%   | 3<br>6<br>-50%    | 0<br>0<br>08    |
| TOWNCREEK<br>(1,290)   | 0420200 | 1988:<br>1987: (9)<br>% Change     | 0<br>0<br>0%   | 0<br>0<br>0ዓ | 0<br>0<br>0%    | 0<br>0<br>0&    | 0<br>0<br>0%     | 0<br>0<br>0%      | 0<br>0<br>0%    |
| TRINITY<br>(1,564)     | 0520700 | 1988:<br>1987:<br>% Change         | 0<br>0<br>0%   | 0<br>0<br>0% | 0<br>0<br>0%    | 4<br>4<br>0웅    | 10<br>23<br>-57% | 15<br>18<br>-17%  | 0<br>3<br>-100% |
| TRUSSVILLE (4,359)     | 0012100 | 1988:<br>1987:<br>% Change         | 0<br>0<br>0%   | 1<br>0<br>-  | 2<br>0<br>-     | 8<br>19<br>-58% | 33<br>46<br>-28% | 94<br>130<br>-28% | 4<br>12<br>-67% |

| UNION SPRINGS (4,339)   | 0090100                       | 1988:<br>1987:(11)  | 0<br>0                                    | 0<br>1   | 1  | 1<br>2  | 133<br>118   | 100<br>104   | 0<br>0  |
|---|-------------------------------|---|---|--|--|---|--|--|---|
| (4)557  |                               | % Change  |   | -100%  | 08   | -50%  | 13%  | -4%  | 08  |
| UNION TOWN  | 0530200                       | 1988: (11)  | 0   | 0  | 0  | 26  | 0  | 0  | 0   |
| (2,118)   |                               | 1987:<br>% Change   | 0<br>0ቄ                                   | 0<br>0୫  | 0<br>0%  | 24<br>8%                                      | 0<br>0୫  | 0<br>0융  | 0<br>0୫   |
| WARRIOR   | 0012300                       |   | 0   | 0  | 0  | 9   | 10   | 47   | 7   |
| (3,874)   |                               | 1987:<br>% Change   | 0<br>0೪                                   | 0<br>0%  | 2<br>-100%   | 22<br>-59%                                    | 19<br>-47%   | 54<br>-13%   | 9<br>-22%   |
| WEAVER  | 0110400                       |   | 0   | 0  | 0  | 19  | 26   | 59   | 8   |
| (2,928)   |                               | 1987:<br>% Change -   | 1<br>•100%                                | 0<br>08  | 0<br>0웅  | 14<br>36%                                     | 22<br>18%  | 46<br>28%  | 2<br>300%   |
| WINFIELD  | 0490200                       |   | 0   | 0  | 0  | 1   | 23   | 35   | 5   |
| (3,779)   |                               | 1987:(11)<br>% Change   | 0<br>0%                                   | 0<br>0ፄ  | 2<br>-100%   | 0<br>-  | 8<br>188%  | 26<br>35%  | 13<br>-62%  |
| YORK  | 0600100                       | 1988:(7)  | 0   | 0  | 0  | 3   | 9  | 6  | 4   |
| (3,249)   |                               | 1987: (8)<br>% Change   | 0<br>0୫                                   | 0<br>ዐፄ  | 0<br>08  | 6<br>-50%                                     | 11<br>-18%   | 11<br>-45%   | 2<br>100%   |
| R 1,000   |                               |   |   |  |  |   |  |  |   |
| BEAR CREEK  | 0490700                       | 1988:   | N/A                                       | 37/7   | N/A  | N/A   | N/A  | 37/7   | 200   |
| (388)   | 0 10 0 10 0                   | 1987: (8)<br>% Change   | 0   | N/A<br>0   | 0  | 0   | 12   | N/A<br>7   | N/A<br>l  |
| (388)<br>BRILLIANT  | 0490500                       | 1987: (8)<br>% Change<br>1988:  | 0   | 0<br>0   | 0  | 0<br>0  | 12<br>0  | 7<br>0   | 1<br>0  |
| (388)   |                               | 1987: (8)<br>% Change   | 0   | 0  | 0  | 0   | 12   | 7  | 1   |
| (388)<br>BRILLIANT  |                               | 1987: (8)<br>% Change<br>1988:<br>1987:   | 0<br>0<br>0                               | 0<br>0<br>0  | 0<br>0<br>0  | 0<br>0<br>0                                   | 12<br>0<br>0   | 7<br>0<br>0  | 1<br>0<br>0   |
| (388)<br>BRILLIANT<br>(786)<br>CLAYHATCHEE<br>(562)<br>COURTLAND                        | 0490500                       | 1987: (8)<br>% Change<br>1988:<br>1987:<br>% Change<br>1988:<br>1987: (1)<br>% Change<br>1988:  | 0<br>0<br>0%<br>N/A<br>0                  | 0<br>0<br>0%<br>N/A<br>0   | 0<br>0<br>0%<br>N/A<br>0                           | 0<br>0<br>0%<br>N/A<br>0                      | 12<br>0<br>0%<br>N/A<br>0<br>4                         | 7<br>0<br>0%<br>N/A<br>0<br>11                           | 1<br>0<br>0%<br>N/A<br>0                                  |
| (388)<br>BRILLIANT<br>(786)<br>CLAYHATCHEE<br>(562)                                     | 0490500<br>0260900            | 1987: (8)<br>% Change<br>1988:<br>1987:<br>% Change<br>1988:<br>1987: (1)<br>% Change   | 0<br>0<br>08<br>N/A<br>0                  | 0<br>0<br>0%<br>N/A<br>0   | 0<br>0<br>0%<br>N/A<br>0                           | 0<br>0<br>0%<br>N/A<br>0                      | 12<br>0<br>0%<br>N/A<br>0                              | 7<br>0<br>0%<br>N/A<br>0<br>11<br>18                     | 1<br>0<br>0%<br>N/A<br>0                                  |
| (388)<br>BRILLIANT<br>(786)<br>CLAYHATCHEE<br>(562)<br>COURTLAND<br>(514)<br>FLINT CITY | 0490500<br>0260900            | 1987: (8)<br>% Change<br>1988:<br>1987:<br>% Change<br>1988:<br>1987: (1)<br>% Change<br>1988:<br>1987:<br>% Change<br>1988:                          | 0<br>0<br>0%<br>N/A<br>0<br>0<br>0%       | 0<br>0<br>0%<br>N/A<br>0<br>0<br>0%<br>0%                              | 0<br>0<br>0%<br>N/A<br>0<br>0<br>0<br>0%<br>0%     | 0<br>0<br>0%<br>N/A<br>0<br>0<br>0%<br>4      | 12<br>0<br>0%<br>N/A<br>0<br>4<br>6<br>-33%<br>12      | 7<br>0<br>0%<br>N/A<br>0<br>11<br>18<br>-39%<br>17       | 1<br>0<br>0<br>0<br>8<br>N/A<br>0<br>2<br>-100%<br>2      |
| (388)<br>BRILLIANT<br>(786)<br>CLAYHATCHEE<br>(562)<br>COURTLAND<br>(514)               | 0490500<br>0260900<br>0420300 | 1987: (8)<br>% Change<br>1988:<br>1987:<br>% Change<br>1988:<br>1987: (1)<br>% Change<br>1988:<br>1987:<br>% Change                                   | 0<br>0<br>0%<br>N/A<br>0<br>0<br>0%       | 0<br>0<br>0%<br>N/A<br>0<br>0<br>0%<br>0<br>0<br>0<br>0<br>0<br>0<br>0 | 0<br>0<br>0%<br>N/A<br>0<br>0<br>0<br>0%           | 0<br>0<br>0%<br>N/A<br>0<br>0<br>0<br>0%      | 12<br>0<br>0%<br>N/A<br>0<br>4<br>6<br>-33%            | 7<br>0<br>0%<br>N/A<br>0<br>11<br>18<br>-39%             | 1<br>0<br>0<br>0<br>8<br>N/A<br>0<br>0<br>2<br>-100%      |
| (388)<br>BRILLIANT<br>(786)<br>CLAYHATCHEE<br>(562)<br>COURTLAND<br>(514)<br>FLINT CITY | 0490500<br>0260900<br>0420300 | 1987: (8)<br>% Change<br>1988:<br>1987:<br>% Change<br>1988:<br>1987: (1)<br>% Change<br>1988:<br>1987:<br>% Change<br>1988:<br>1987: (9)<br>% Change | 0<br>0<br>0%<br>N/A<br>0<br>0<br>0%<br>0% | 0<br>0<br>0%<br>N/A<br>0<br>0<br>0%<br>0<br>0<br>0<br>0<br>0<br>0<br>0 | 0<br>0<br>0%<br>N/A<br>0<br>0<br>0<br>0%<br>0<br>1 | 0<br>0<br>0%<br>N/A<br>0<br>0<br>0%<br>4<br>0 | 12<br>0<br>0%<br>N/A<br>0<br>4<br>6<br>-33%<br>12<br>9 | 7<br>0<br>0%<br>N/A<br>0<br>11<br>18<br>-39%<br>17<br>11 | 1<br>0<br>0<br>0<br>8<br>N/A<br>0<br>2<br>-100%<br>2<br>1 |

#### UNDER 1,000 (Continued)

| GURLEY<br>(862) | 0470300 | 1988:<br>1987:(11)    | 0<br>0 | 0       | 0   | 7<br>5 | 8<br>6 | 9<br>25 | 1     |
|-----------------|---------|-----------------------|--------|---------|-----|--------|--------|---------|-------|
| (002)           |         | % Change              | 0%     | 0%      | 08  | 40%    | 33%    | -64%    | 08    |
| HOLLYWOOD       | 0390400 |                       | 0      | 0       | 0   | 3      | 8      | 8       | 1     |
| (966)           |         | 1987:(10)             | 0      | 0       | 0   | 0      | 8      | 14      | 2     |
|                 |         | % Change              | 08     | 0%      | 0%  | -      | 0୫     | -43%    | -50%  |
| HURTSBORO       | 0570200 |                       | 0      | 0       | 0   | 2      | 24     | 4       | 1     |
| (766)           |         | 1987:(10)             | 0      | 1       | 0   | 3      | 7      | 5       | 2     |
|                 |         | % Change              | 0%     | -100%   | 08  | -33%   | 243%   | -20%    | -50%  |
| MAPLESVILLE     | 0140200 |                       | 0      | 0       | 0   | 0      | 0      | 1       | 0     |
| (900)           |         | 1987:(11)             | 0      | 0       | 0   | 1      | 12     | 6       | 0     |
|                 |         | 8 Change              | 08     | 08      | 0%  | -100%  | -100%  | -83%    | 0%    |
| MORRIS          | 0012600 |                       | 0      | 0       | 0   | 5      | 5      | 17      | 0     |
| (796)           |         | 1987:<br>% Change     | N/A    | N/A     | N/A | N/A    | N/A    | N/A     | N/A   |
| NAPIER FIELD    | 0260400 | 1988: (3)             | 0      | 0       | 0   | 2      | 3      | 5       | 2     |
| (504)           |         | 1987:<br>% Change     | N/A    | N/A     | N/A | N/A    | N/A    | N/A     | N/A   |
| NOTASULGA       | 0460200 | 1988:                 | 0      | 0       | 0   | 1      | 15     | 3       | 1     |
| (944)           |         | 1987: (8)             | 0      | 0       | 0   | 2      | 7      | 4       | 0     |
|                 |         | % Change              | 08     | 08      | 0%  | -50%   | 1148   | -25%    | -     |
| ROCKFORD        | 0220200 | 1988:                 | 0      | 0       | 0   | 0      | 0      | 0       | 1     |
| (474)           |         | 1987:                 | 0      | 0       | 0   | 0      | 0      | 0       | 0     |
|                 |         | % Change              | 08     | 0원      | 0%  | 0୫     | 08     | 0%      | -     |
| SILVER HILL     | 0050700 |                       | N/A    |         | N/A | N/A    |        | N/A     | N/A   |
| (654)           |         | 1987: (2)<br>% Change | 0      | 0       | 0   | 0      | 2      | 1       | 0     |
| SIPSEY          | 0640900 | 1988: (3)             | 0      | 0       | 0   | 0      | 0      | 2       | 0     |
| (775)           |         | 1987: (7)             | 0      | 0       | 0   | 2      | 1      | 9       | 2     |
|                 |         | % Change              | 0%     | 08      | 0%  | -100%  | -100%  | -78%    | -100% |
| SNEAD           | 0080400 | 1988: (2)             | 0      | 0       | 0   | 0      | 3      | 1       | 1     |
| (784)           |         | 1987: (9)             | 0      | 0       | 0   | 0      | 4      | 3       | 1     |
|                 |         | % Change              | 08     | 60      | 0%  | 80     | -25%   | -67%    | 08    |
| SUMMERDALE      | 0050900 |                       | N/A    |         | N/A |        |        | N/A     | N/A   |
| (675)           |         | 1987:<br>% Change:    | 0      | 0       | 0   | 0      | 0      | 0       | 0     |
| THOMASTON       | 0480300 |                       | 0      | 0       | 0   | 0      | Λ      | 2       | 0     |
| (625)           | 0400300 | 1988: (9)             | 0      | 0       | 0   | 0      | 4      | 2       | 0     |
| (0257           |         | % Change              | 0%     | 0<br>0% | 0%  | 08     | 100%   | 208     | 08    |
|                 |         | e change              | 0.6    | סט      | 0.9 | 0.9    | 1008   | 0.9     | 00    |

UNDER 1,000 (Continued)

| WILMER<br>(544) | 0020900 | 1988: (5)<br>1987:             | 0<br>0   | 0<br>0   | 0<br>0   | 0<br>0   | 8<br>0   | 3<br>0   | 0        |
|-----------------|---------|--------------------------------|----------|----------|----------|----------|----------|----------|----------|
|                 |         | % Change                       | 0%       | 0%       | 0%       | 0%       | - 41     | -        | 0%       |
| WILTON<br>(715) | 0590800 | 1988:<br>1987:(10)<br>% Change | N/A<br>0 | N/A<br>0 | n/a<br>0 | N/A<br>1 | N/A<br>0 | N/A<br>1 | N/A<br>0 |

#### STATE UNIVERSITIES

| AUBURN UV      | 0430300 | 1987:     | 01    | 0   | 2<br>1 | 10<br>6 | 43<br>51 | 398<br>460 | 5<br>12 |
|----------------|---------|-----------|-------|-----|--------|---------|----------|------------|---------|
|                |         | % Change  | -1008 | 08  | 100%   | 678     | -168     | -13%       | -58%    |
| AUM            | 00307   | 1988:     | 0     | 0   | 0      | 0       | 5        | 65         | 4       |
|                |         | 1987:     | 0     | 0   | 0      | 2       | 2        | 40         | 2       |
|                |         | % Change  | 0%    | 08  | 08     |         | 150%     | 63%        | 100%    |
| JAX STATE      | 0110800 | 1988:     | 0     | 0   | 1      | 13      | 10       | 126        | 0       |
|                |         | 1987:     | 0     | 0   | 2      | 5       | 8        | 108        | Ő       |
|                |         | % Change  | 60    | 08  | -50%   | 160%    | 25%      | 17%        | 08      |
| LIVINGSTON     | 0600500 | 1988: (1) | 0     | 0   | 0      | 0       | 0        | 1          | 0       |
|                |         | 1987: (2) | 0     | 0   | 0      | 0       | 0        | 7          | 0       |
|                |         | % Change  | 0%    | 08  | 08     | 08      | 0%       | -86%       | 08      |
| TROY STATE     | 0550300 | 1988:     | 0     | 0   | 0      | 0       | 2        | 9          | 0       |
|                |         | 1987:(10) | 0     | 0   | 1      | 1       | 4        | 5          | 0       |
|                |         | % Change  | 0%    | 0%  | -100%  | -100%   | -50%     | 80%        | 0%      |
| UV OF ALABAMA  | 0630300 | 1988:     | 0     | 1   | 2      | 6       | 54       | 512        | 12      |
|                |         | 1987:     | 0     | 1   | 2      | 11      | 44       | 541        | 6       |
|                |         | % Change  | 08    | 0%  | 0%     | -45%    | 23%      | -5%        | 100%    |
| U A HUNTSVILLE | 0470700 | 1988: (3) | 0     | 0   | 0      | 0       | 1        | 7          | 0       |
|                |         | 1987:     | N/A   | N/A | N/A    | N/A     | N/A      | N/A        | N/A     |
| UV OF SO ALA   | 0021400 | 1988:     | 0     | 0   | 1      | 2       | 17       | 102        | 4       |
| OV OF BO ALLA  | 0021400 | 1987:     | N/A   | N/A | N/A    | N/A     | N/A      | N/A        | N/A     |
|                |         | % Change  |       |     |        |         |          |            |         |
| UV MONTEVALLO  | 0591100 |           | 0     | 0   | 0      | 0       | 1        | 31         | 0       |
|                |         | 1987:(10) | 0     | 0   | 0      | 2       | 6        | 25         | 0       |
|                |         | % Change  | 08    | 08  | 0%     | -100%   | -83%     | 2.48       | 08      |

\* \* \* \* \* \* \*

A clearance is a measure of law enforcement activity whereby enough evidence is found to charge a suspect and take him into custody (an arrest) or when a crime is solved but no formal charges are brought against a suspect (clearance by exceptional means). The clearance rate is achieved by taking the number of offenses and dividing that number into the number of clearances.

# $\frac{\text{CLEARANCES}}{\text{REPORTED OFFENSES}} = \text{CLEARANCE RATE}$

It is important to note that clearance data is reported on a monthly basis to UCR and, therefore, it is possible for an arrest made in one month to clear a crime committed in previous months or years.

\* \* \* \* \* \* \*

CITIES GREATER THAN 250,000

| BIRMINGHAM | 0010200 | 1988:   |     |     |     |     |     |      |     |
|------------|---------|---------|-----|-----|-----|-----|-----|------|-----|
|            |         | CLR:    | 71  | 123 | 370 | 929 | 852 | 2337 | 305 |
|            |         | CLR RT: | 778 | 50% | 29% | 52% | 13% | 18%  | 10% |

CITIES 50,000 - 250,000

| DOTHAN     | 0380100 | 1988:<br>CLR:<br>CLR RT: | 5<br>5<br>100%  | 14<br>13<br>93%  | 67<br>18<br>27%   | 442<br>162<br>37%   | 1025<br>108<br>11%  | 3417<br>844<br>25%  | 127<br>37<br>29%  |
|------------|---------|--------------------------|-----------------|------------------|-------------------|---------------------|---------------------|---------------------|-------------------|
| HUNTSVILLE | 0470100 | 1988:<br>CLR:<br>CLR RT: | 15<br>14<br>93% | 83<br>55<br>66%  | 225<br>63<br>28%  | 587<br>490<br>83%   | 2447<br>525<br>21%  | 9999<br>2437<br>24% | 512<br>207<br>40% |
| MOBILE     | 0020100 | 1988:<br>CLR:<br>CLR RT: | 40<br>25<br>63% | 131<br>73<br>56% | 954<br>375<br>39% | 2367<br>1227<br>52% | 9872<br>1044<br>11% | 8167<br>1971<br>24% | 980<br>217<br>22% |
| MONIGOMERY | 0030100 | 1988:<br>CLR:<br>CLR RT: | 25<br>11<br>44% | 59<br>16<br>27%  | 191<br>39<br>20%  | 181<br>47<br>26%    | 2340<br>113<br>5%   | 7241<br>396<br>5%   | 588<br>42<br>7%   |
| TUSCALOOSA | 0630100 | 1988:<br>CLR:<br>CLR RT: | 4<br>2<br>50%   | 28<br>21<br>75%  | 97<br>38<br>39%   | 311<br>242<br>78%   | 1061<br>133<br>13%  | 2460<br>556<br>23%  | 159<br>32<br>20%  |

CITIES 25,000 - 50,000

| ANNISTON | 0110100 | 1988:<br>CLR:<br>CLR RT: | 7<br>7<br>100% | 33<br>23<br>70%  | 115<br>56<br>49% | 441<br>376<br>85% | 879<br>284<br>32% | 1886<br>816<br>43% | 160<br>65<br>41% |
|----------|---------|--------------------------|----------------|------------------|------------------|-------------------|-------------------|--------------------|------------------|
| AUBURN   | 0430100 | 1988:<br>CLR:<br>CLR RT: | 3<br>3<br>100% | 8<br>6<br>75%    | 21<br>19<br>90%  | 89<br>87<br>98%   | 345<br>58<br>17%  | 1525<br>455<br>30% | 52<br>31<br>60%  |
| BESSEMER | 0010100 | 1988:<br>CLR:<br>CLR RT: | 11<br>7<br>648 | 18<br>13<br>72%  | 125<br>21<br>17% | 222<br>42<br>19%  | 751<br>54<br>7%   | 1541<br>224<br>15% | 161<br>27<br>17% |
| DECATUR  | 0520100 | 1988:<br>CLR:<br>CLR RT: | 4<br>6<br>150% | 10<br>11<br>110% | 71<br>28<br>39%  | 124<br>112<br>90% | 660<br>154<br>23% | 2231<br>627<br>28% | 176<br>83<br>47% |
| FLORENCE | 0410100 | 1988:<br>CLR:<br>CLR RT: | 3<br>3<br>100% | 9<br>6<br>67%    | 31<br>13<br>42%  | 118<br>53<br>45%  | 376<br>49<br>13%  | 1401<br>442<br>32% | 130<br>32<br>25% |

| GADSDEN     | 0310200 | 1988:<br>CLR: | 6<br>4 | 33     | 44<br>5 | 275  | 474  | 1417 | 165 |  |
|-------------|---------|---------------|--------|--------|---------|------|------|------|-----|--|
|             |         |               |        | 22     |         | 51   | 39   | 174  | 22  |  |
|             |         | CLR RT:       | 678    | 67%    | 118     | 19%  | 88   | 12%  | 138 |  |
| HOOVER      | 0011200 | 1988:         | 0      | 4      | 27      | 33   | 266  | 1039 | 140 |  |
|             |         | CLR:          | 0      | 2      | 17      | 28   | 206  | 324  | 26  |  |
|             |         | CLR RT:       | 08     | 50%    | 63%     | 85%  | 77%  | 31%  | 198 |  |
|             |         | one nu        | 00     | 500    | 058     | 0.5% | 110  | 21.9 | 196 |  |
| PHENIX CITY | 0570100 | 1988:         | 5      | 17     | 44      | 275  | 493  | 1140 | 127 |  |
|             |         | CLR:          | 4      | 14     | 21      | 160  | 124  | 367  | 53  |  |
|             |         | CLR RT:       | 80%    | 82%    | 48%     | 58%  | 25%  | 32%  | 42% |  |
| PRICHARD    | 0020200 | 1988:         | 4      | 34     | 176     | 526  | 1199 | 1287 | 197 |  |
|             |         | CLR:          | 4      | 8      | 16      | 87   | 57   | 136  | 8   |  |
|             |         | CLR RT:       | 100%   | 248    | 98      | 17%  | 58   | 118  | 48  |  |
|             |         |               |        | 21.2.4 |         |      |      | ++0  | 30  |  |
| SELMA       | 0270100 | 1988:         | 3      | 25     | 63      | 551  | 663  | 1174 | 54  |  |
|             |         | CLR:          | 3      | 16     | 28      | 261  | 119  | 304  | 16  |  |
|             |         | CLR RT:       | 100%   | 64%    | 448     | 478  | 18%  | 26%  | 30% |  |

# CITIES 10,000 - 25,000

| ALABASTER   | 0590400 | 1988:   | 1    | 1    | 5    | 28   | 35  | 114 | 8    |
|-------------|---------|---------|------|------|------|------|-----|-----|------|
|             |         | CLR:    | 1    | 0    | 3    | 20   | 10  | 46  | 4    |
|             |         | CLR RT: | 100% | 08   | 60%  | 718  | 29% | 40% | 50%  |
| ALBERTVILLE | 0500100 | 1988:   | 0    | 2    | 3    | 37   | 78  | 174 | 50   |
|             |         | CLR:    | 0    | 2    | 1    | 4    | 7   | 26  | 3    |
|             |         | CLR RT: | 08   | 100% | 33%  | 118  | 98  | 15% | 6%   |
| ALEX CITY   | 0620100 | 1988:   | 2    | 8    | 8    | 97   | 113 | 432 | 16   |
|             |         | CLR:    | 1    | 5    | 7    | 87   | 53  | 180 | 8    |
|             |         | CLR RT: | 50%  | 63%  | 888  | 90%  | 47% | 42% | 50%  |
| ANDALUSIA   | 0230100 | 1988:   | l    | 2    | 4    | 61   | 93  | 266 | 14   |
|             |         | CLR:    | ī    | 3    | 5    | 64   | 76  | 264 | 17   |
|             |         | CLR RT: | 100% | 150% | 125% | 105% | 82% | 998 | 121% |
| ATHENS      | 0440100 | 1988:   | 1    | 4    | 8    | 76   | 124 | 385 | 24   |
|             |         | CLR:    | ī    | 3    | 6    | 84   | 54  | 137 | 10   |
|             |         | CLR RT: | 100% | 75%  | 75%  | 1118 | 448 | 36% | 42%  |
| CULLMAN     | 0250100 | 1988:   | 0    | 1    | 4    | 38   | 118 | 349 | 43   |
|             |         | CLR:    | 0    | ō    | 2    | 16   | 23  | 101 | 14   |
|             |         | CLR RT: | 0%   | 08   | 50%  | 42%  | 19% | 29% | 33%  |
| ENTERPRISE  | 0190200 | 1988:   | 3    | 7    | 16   | 169  | 239 | 892 | 38   |
|             |         | CLR:    | 3    | 5    | 12   | 213  | 95  | 276 | 17   |
|             |         | CLR RT: | 100% | 71%  | 75%  | 126% | 40% | 318 | 45%  |
|             |         |         |      |      |      |      |     |     |      |

| EUFAULA        | 0060100  | 1988:<br>CLR:<br>CLR RT: | 1<br>1<br>100% | 3<br>3<br>100% | 7<br>4<br>57%    | 75<br>55<br>73%    | 92<br>30<br>33%   | 325<br>101<br>31%  | 12<br>7<br>58%  |
|----------------|----------|--------------------------|----------------|----------------|------------------|--------------------|-------------------|--------------------|-----------------|
| FAIRFIELD      | 0010400  | 1988:<br>CLR:<br>CLR RT: | 3<br>2<br>67%  | 10<br>8<br>80% | 75<br>20<br>27%  | 121<br>110<br>91%  | 238<br>10<br>4%   | 662<br>135<br>20%  | 136<br>8<br>6%  |
| FORT PAYNE     | 0280100  | 1988:<br>CLR:<br>CLR RT: | 0<br>0<br>0%   | 3<br>2<br>67%  | 6<br>3<br>50%    | 62<br>66<br>106%   | 100<br>27<br>27%  | 326<br>118<br>36%  | 36<br>11<br>31% |
| HOMEWOOD       | 0011000  | 1988:<br>CLR:<br>CLR RT: | 0<br>0<br>0%   | 9<br>6<br>67%  | 58<br>13<br>22%  | 116<br>27<br>23%   | 382<br>39<br>10%  | 1381<br>435<br>31% | 161<br>9<br>6%  |
| HUEYTOWN       | 0011900  | 1988:<br>CLR:<br>CLR RT: | 0<br>0<br>0%   | 0<br>0<br>0%   | 16<br>16<br>100% | 37<br>26<br>70ፄ    | 144<br>44<br>31%  | 343<br>71<br>21%   | 19<br>7<br>37%  |
| JASPER         | 0640100  | 1988:<br>CLR:<br>CLR RT: | 2<br>0<br>0%   | 4<br>0<br>0%   | 16<br>7<br>44%   | 73<br>30<br>41%    | 124<br>42<br>34%  | 421<br>127<br>30%  | 95<br>16<br>17% |
| MOUNTAIN BROOK | 0010300  | 1988:<br>CLR:<br>CLR RT: | 0<br>0<br>0%   | 0<br>0<br>0%   | 3<br>1<br>33%    | 15<br>4<br>27%     | 80<br>57<br>71%   | 268<br>51<br>19%   | 14<br>1<br>78   |
| NORTHPORT      | 0630200  | 1988:<br>CLR:<br>CLR RT: | 0<br>0<br>0%   | 1<br>0<br>0%   | 19<br>6<br>32%   | 111<br>49<br>44%   | 150<br>26<br>17%  | 665<br>76<br>11%   | 32<br>11<br>34% |
| OPELIKA        | 0430200  | 1988:<br>CLR:<br>CLR RT: | 1<br>1<br>100% | 16<br>7<br>44% | 36<br>14<br>39%  | 156<br>112<br>72%  | 511<br>155<br>30% | 1553<br>596<br>38% | 39<br>18<br>46% |
| OXFORD         | 0110500  | 1988:<br>CLR:<br>CLR RT: | 0<br>0<br>0%   | 1<br>0<br>0%   | 9<br>7<br>78%    | 86<br>85<br>99%    | 122<br>69<br>57%  | 370<br>295         | 42<br>30<br>71% |
| OZARK          | 02601.00 | 1988:<br>CLR:<br>CLR RT: | 1<br>1<br>100% | 6<br>6<br>100% | 20<br>20         | 147                | 199<br>100<br>50% | 586<br>222         | 26<br>17<br>65% |
| PRATIVILLE     | 0040100  | 1988:<br>CLR:<br>CLR RT: | 0<br>0<br>0%   | 3<br>2<br>67%  | 24<br>19<br>79%  | 158<br>173<br>109% | 195<br>52<br>27%  | 649<br>371         | 52<br>14<br>27% |
| SARALAND       | 0020500  | 1988:<br>CLR:<br>CLR RT: | 1<br>1<br>100% | 3<br>1<br>33%  | 12<br>4<br>33%   | 21<br>7<br>33%     | 131<br>25<br>19%  | 451<br>121         | 6<br>2<br>33%   |

| CITIES | 10,000 | - 25 | ,000 | (Continued) |
|--------|--------|------|------|-------------|
|--------|--------|------|------|-------------|

| SCOTTSBORO        | 0390100 | 1988:<br>CLR:<br>CLR RT: | 1<br>2<br>200% | 3<br>3<br>100% | 7<br>1<br>148    | 47<br>50<br>106%   | 72<br>38<br>53%   | 440<br>176<br>40% | 39<br>20<br>51% |
|-------------------|---------|--------------------------|----------------|----------------|------------------|--------------------|-------------------|-------------------|-----------------|
| SHEFFIELD         | 0200100 | 1988:<br>CLR:<br>CLR RT: | 0<br>0<br>0%   | 3<br>1<br>33%  | 5<br>1<br>20%    | 52<br>33<br>63%    | 93<br>28<br>30%   | 454<br>110<br>24% | 25<br>3<br>12%  |
| SYLACAUGA         | 0610100 | 1988:<br>CLR:<br>CLR RT: | 1<br>1<br>100% | 4<br>3<br>75%  | 11<br>6<br>55%   | 41<br>19<br>46%    | 76<br>12<br>16%   | 363<br>64<br>18%  | 17<br>4<br>24%  |
| TALLADEGA         | 0610200 | 1988:<br>CLR:<br>CLR RT: | 5<br>3<br>60%  | 7<br>9<br>129% | 9<br>13<br>144%  | 159<br>165<br>104% | 170<br>82<br>48%  | 504<br>262<br>52% | 45<br>35<br>78% |
| TROY              | 0550100 | 1988:<br>CLR:<br>CLR RT: | 2<br>2<br>100% | 9<br>6<br>67%  | 17<br>12<br>71%  | 113<br>97<br>86%   | 140<br>41<br>29%  | 499<br>141<br>28% | 14<br>6<br>43%  |
| TUSKEGEE          | 0460100 | 1988:<br>CLR:<br>CLR RT: | 0<br>0<br>0%   | 13<br>4<br>31% | 15<br>6<br>40%   | 204<br>55<br>27%   | 440<br>40<br>9%   | 696<br>151<br>22% | 66<br>17<br>26% |
| VESTAVIA HILLS    | 0010900 | 1988:<br>CLR:<br>CLR RT: | 0<br>0<br>0융   | 2<br>4<br>200% | 11<br>12<br>109% | 12<br>7<br>58%     | 126<br>103<br>82% | 327<br>44<br>13%  | 21<br>19<br>90% |
| IES 5,000 - 10,00 | 00      |                          |                |                |                  |                    |                   |                   |                 |
| ARAB              | 0500300 | 1988:<br>CLR:<br>CLR RT: | 1<br>1<br>100% | 0<br>0<br>0%   | 0<br>0<br>0%     | 12<br>11<br>92%    | 52<br>46<br>88%   | 116<br>112<br>97% | 33<br>29<br>88% |
| ATMORE            | 0300100 | 1988:<br>CLR:<br>CLR RT: | 1<br>1<br>100% | 1<br>0<br>0%   | 10<br>5<br>50%   | 48<br>3<br>6%      | 112<br>26<br>23%  | 236<br>31<br>13%  | 12<br>4<br>33%  |
| ATTALLA           | 0310100 | 1988:<br>CLR:<br>CLR RT: | 0<br>0<br>0%   | 2<br>1<br>50%  | 7<br>2<br>29%    | 59<br>44<br>75%    | 57<br>4<br>7%     | 190<br>33<br>17%  | 16<br>10<br>63% |
| BAY MINETTE       | 0050100 | 1988:<br>CLR:<br>CLR RT: | 2<br>2<br>100% | 0<br>0<br>0%   | 3<br>1<br>33%    | 3<br>0<br>0%       | 27<br>2<br>7%     | 97<br>14<br>14%   | 8<br>5<br>63%   |
|                   |         |                          |                |                |                  |                    |                   |                   |                 |

| BREWION      | 0300200 | 1988:<br>CLR:<br>CLR RT: | 0<br>0<br>0욱   | 0<br>0<br>0%   | 0<br>0<br>0%   | 0<br>0<br>0%      | 22<br>12<br>55%  | 221<br>109<br>49% | 1<br>1<br>100%    |
|--------------|---------|--------------------------|----------------|----------------|----------------|-------------------|------------------|-------------------|-------------------|
| BRIGHION     | 0011800 | 1988:<br>CLR:<br>CLR RT: | 0<br>0<br>0웅   | 0<br>0<br>0%   | 0<br>0<br>0%   | 0<br>0<br>0%      | 0<br>0<br>0%     | 1<br>0<br>0%      | 0<br>0<br>0%      |
| CHICKASAW    | 0020300 | 1988:<br>CLR:<br>CLR RT: | N/A<br>N/A     | N/A<br>N/A     | N/A<br>N/A     | N/A<br>N/A        | N/A<br>N/A       | N/A<br>N/A        | N/A<br>N/A        |
| CHILDERSBURG | 0610300 | 1988:<br>CLR:<br>CLR RT: | 0<br>0<br>0왕   | 1<br>1<br>100% | 4<br>4<br>100% | 2<br>1<br>50%     | 17<br>17<br>100% | 109<br>105<br>96% | 11<br>11<br>100%  |
| CLANION      | 0140100 | 1988:<br>CLR:<br>CLR RT: | 0<br>0<br>0%   | 1<br>0<br>0%   | 6<br>1<br>17%  | 49<br>6<br>12%    | 72<br>0<br>0ቼ    | 144<br>8<br>6%    | 13<br>0<br>0%     |
| DALEVILLE    | 0260200 | 1988:<br>CLR:<br>CLR RT: | 0<br>0<br>0왕   | 2<br>3<br>150% | 0<br>1<br>0%   | 7<br>8<br>1148    | 42<br>13<br>31%  | 138<br>59<br>43%  | 7<br>6<br>86%     |
| DEMOPOLIS    | 0480100 | 1988:<br>CLR:<br>CLR RT: | 1<br>1<br>100% | 4<br>2<br>50%  | 3<br>2<br>67%  | 66<br>24<br>36%   | 94<br>28<br>30%  | 264<br>59<br>22%  | 7<br>2<br>29%     |
| FAIRHOPE     | 0050200 | 1988:<br>CLR:<br>CLR RT: | 0<br>0<br>0%   | 4<br>4<br>100% | 4<br>3<br>75%  | 14<br>5<br>36%    | 100<br>23<br>23% | 231<br>31<br>13%  | 23<br>16<br>3100% |
| FAYETTE      | 0320100 | 1988:<br>CLR:<br>CLR RT: | 0<br>0<br>0%   | 1<br>0<br>0%   | 1<br>1<br>100% | 26<br>17<br>65%   | 44<br>22<br>50%  | 116<br>31<br>27%  | 5<br>1<br>400%    |
| FULTONDALE   | 0011100 | 1988:<br>CLR:<br>CLR RT: | 0<br>0<br>0%   | 0<br>0<br>0%   | 8<br>0<br>0%   | 15<br>1<br>78     | 51<br>1<br>2%    | 108<br>2<br>2%    | 22<br>0<br>0%     |
| GARDENDALE   | 0010500 | 1988:<br>CLR:<br>CLR RT: | 0<br>0<br>0%   | 2<br>1<br>50%  | 4<br>1<br>25%  | 6<br>4<br>67%     | 13               |                   | 8                 |
| GREENVILLE   | 0100100 | 1988:<br>CLR:<br>CLR RT: | 4<br>4<br>100% | 2<br>1<br>50%  | 9<br>3<br>33%  | 145<br>122<br>84% | 126              |                   | 18<br>9<br>50%    |
| GUNTERSVILLE | 0500200 | 1988:<br>CLR:<br>CLR RT: | 1<br>1<br>100% | 2<br>2<br>100% | 2<br>3<br>150% | 29<br>24          | 105<br>42        | 333<br>150        | 40<br>10          |

| HOMI RAPE ROBB ASSLT BURG LARC MVT |  | HOMI | RAPE | ROBB | ASSLT | BURG | LARC | MVT |
|------------------------------------|--|------|------|------|-------|------|------|-----|
|------------------------------------|--|------|------|------|-------|------|------|-----|

| HALEYVILLE    | 0670200 | 1988:<br>CLR: | 0<br>0 | 2<br>1 | 2<br>0 | 9<br>4 | 44<br>1 | 92<br>2 | 9<br>1 |
|---------------|---------|---------------|--------|--------|--------|--------|---------|---------|--------|
|               |         | CLR RT:       | 0%     | 50%    | 0%     | 448    | 2%      | 28      | 11%    |
| HAMILTON      | 0490100 | 1988:         | 0      | 0      | 2      | 4      | 26      | 70      | 8      |
|               |         | CLR:          | 0      | 0      | 1      | 0      | 7       | 18      | 2      |
|               |         | CLR RT:       | 08     | 0%     | 50%    | 0%     | 27%     | 26%     | 25%    |
| HARTSELLE     | 0520200 | 1988:         | 0      | 0      | 4      | 25     | 61      | 195     | 12     |
|               |         | CLR:          | 0      | 0      | 1      | 3      | 5       | 16      | 2      |
|               |         | CLR RT:       | 08     | 0%     | 25%    | 12%    | 88      | 88      | 178    |
| IRONDALE      | 0011300 | 1988:         | 0      | 2      | 9      | 17     | 97      | 252     | 38     |
|               |         | CLR:          | 0      | 2      | 1      | 27     | 28      | 85      | 28     |
|               |         | CLR RT:       | 08     | 100%   | 118    | 159%   | 29%     | 348     | 748    |
| JACKSON       | 0160100 | 1988:         | 1      | 2      | 1      | 35     | 50      | 124     | 8      |
|               |         | CLR:          | 1      | 2      | 0      | 34     | 27      | 53      | 3      |
|               |         | CLR RT:       | 100%   | 100%   | 0      | 978    | 54%     | 438     | 388    |
| JACKSONVILLE  | 0110200 | 1988:         | 0      | 1      | 6      | 41     | 79      | 304     | 13     |
|               |         | CLR:          | 0      | 1      | 7      | 48     | 20      | 152     | 9      |
|               |         | CLR RT:       | 08     | 100%   | 1178   | 1178   | 25%     | 50%     | 69%    |
| LANETT        | 0120200 | 1988:         | 0      | 0      | 5      | 39     | 40      | 82      | 1      |
|               |         | CLR:          | 0      | 0      | 2      | 30     | 3       | 35      | 0      |
|               |         | CLR RT:       | 0%     | 0%     | 40%    | 778    | 88      | 43%     | 08     |
| LEEDS         | 0010600 | 1988:         | 0      | 4      | 10     | 21     | 58      | 281     | 27     |
|               |         | CLR:          | 0      | 5      | 7      | 21     | 31      | 89      | 10     |
|               |         | CLR RT:       | 0%     | 125%   | 70%    | 100%   | 53%     | 32%     | 37୫    |
| MADISON       | 0470200 | 1988:         | 0      | 2      | 3      | 17     | 97      | 323     | 23     |
|               |         | CLR:          | 0      | 2      | 0      | 20     | 8       | 69      | 12     |
|               |         | CLR RT:       | 08     | 100%   | 08     | 118%   | 88      | 21%     | 52%    |
| MIDFIELD      | 0010700 | 1988:         | 1      | 0      | 22     | 13     | 61      | 295     | 62     |
|               |         | CLR:          | 2      | 0      | 3      | 4      | 5       | 99      | 6      |
|               |         | CLR RT:       | 200%   | 08     | 148    | 31%    | 88      | 34%     | 10%    |
| MONROEVILLE   | 0510100 | 1988:         | 2      | 6      | 3      | 75     |         | 208     | 7      |
|               |         | CLR:          | 2      | 5      | 2      |        | 18      |         | 3      |
|               |         | CLR RT:       | 100%   | 838    | 678    | 89%    | 27%     | 42%     | 438    |
| MUSCLE SHOALS | 0200300 | 1988:         | 0      | 1      | 12     | 21     | 81      | 369     | 41     |
|               |         | CLR:          | 0      | 0      | 0      | 3      | 1       | 8       | 1      |
|               |         | CLR RT:       | 0%     | 0%     | 08     | 14%    | 18      | 2%      | 2%     |

| CITIES | 5,000 | -10,000 | (Continued) |
|--------|-------|---------|-------------|
|        |       |         |             |

| OPP            | 0230200 | 1988:<br>CLR:   | 0       | 1        | 2         | 23<br>10  | 67<br>36  | 110<br>56 | 11<br>8     |
|----------------|---------|-----------------|---------|----------|-----------|-----------|-----------|-----------|-------------|
|                |         | CLR RT:         | 08      | 100%     | 100%      | 43%       | 548       | 518       | 73%         |
| PELHAM         | 0590600 | 1988:           | 0       | 2        | 4         | 13        | 71        | 225       | 26          |
|                |         | CLR:<br>CLR RT: | 0<br>0% | 1<br>50% | 4<br>100% | 10<br>77% | 33<br>46% | 116       | 25<br>1600% |
|                |         | CLIN INT.       | 08      | 508      | 100.9     | 110       | 400       | J261.     | 10002       |
| PELL CITY      | 0580100 | 1988:           | 0       | 5        | 3         | 45        | 40        | 287       | 22          |
|                |         | CLR:            | 0       | 4        | 0         | 23        | 3         | 92        | 11          |
|                |         | CLR RT:         | 0%      | 80%      | 08        | 51%       | 88        | 32%       | 50%         |
| PIEDMONT       | 0110300 | 1988:           | 2       | 0        | 2         | 33        | 37        | 119       | 25          |
|                |         | CLR:            | 0       | 0        | 1         | 30        | 10        | 48        | 15          |
|                |         | CLR RT:         | 08      | 0%       | 50%       | 918       | 27%       | 40%       | 60%         |
| PLEASANT GROVE | 0011400 | 1988:           | 0       | 0        | 1         | 14        | 20        | 114       | 5           |
|                |         | CLR:            | 0       | 0        | 0         | 7         | 2         | 16        | 0           |
|                |         | CLR RT:         | 0%      | 08       | 0%        | 50%       | 10%       | 14%       | 08          |
| RAINBOW CITY   | 0310500 | 1988:           | 0       | 2        | 1         | 3         | 31        | 116       | 6           |
|                |         | CLR:            | 0       | 2        | 0         | 6         | 46        | 166       | 5           |
|                |         | CLR RT:         | 0%      | 100%     | 0%        | 200%      | 148%      | 143%      | 83%         |
| ROANOKE        | 0560100 | 1988:           | 0       | 1        | 2         | 9         | 29        | 54        | 4           |
|                |         | CLR:            | 0       | 1        | 2         | 8         | 23        | 20        | 3           |
|                |         | CLR RT:         | 0%      | 100%     | 100%      | 89%       | 79%       | 37%       | 75%         |
| RUSSELLVILLE   | 0330100 | 1988:           | 2       | 0        | 5         | 37        | 51        | 133       | 10          |
|                |         | CLR:            | 2       | 0        | 2         | 21        | 9         | 25        | 1           |
|                |         | CLR RT:         | 100%    | 08       | 40%       | 578       | 18%       | 19%       | 10%         |
| SOUTHSIDE      | 0310700 | 1988:           | 0       | 0        | 0         | 5         | 14        | 36        | 3           |
|                |         | CLR:            | 0       | 0        | 0         | 5         | 8         | 12        | 2           |
|                |         | CLR RT:         | 0%      | 0%       | 0%        | 100%      | 57%       | 338       | 67%         |
| TARRANT CITY   | 0010800 | 1988:           | 2       | 2        | 18        | 29        | 121       | 307       | 39          |
|                |         | CLR:            |         | 0        | 4         | 5         | 12        | 37        | 8           |
|                |         | CLR RT:         | 100%    | 0%       | 22%       | 178       | 10%       | 12%       | 218         |
| TUSCUMBIA      | 0200200 | 1988:           | 0       | 0        | 3         | 32        | 71        | 197       | 16          |
|                |         | CLR:            | 0       | 0        | 1         |           | 7         | 29        | 2           |
|                |         | CLR RT:         | 0%      | 08       | 338       | 38%       | 10%       | 15%       | 138         |
| VALLEY         | 0120400 | 1988:           | 1       | 3        | 8         | 30        |           | 264       | 10          |
|                |         | CLR:            |         | 1        | 6         |           |           | 77        | 5           |
|                |         | CLR RT:         | 200%    | 338      | 75%       | 97%       | 23%       | 29%       | 50%         |
|                |         |                 |         |          |           |           |           |           |             |

|         |  | IIOPIL  | MALE   | RODD   | TUCOLI  | DUNG   | LANC   | FIVI   |
|---------|--|---|--|--|---|--|--|--|
| 0       |  |   |  |  |   |  |  |  |
| 0370100 | 1988:  | 0   | 0  | 1  | 4   | 14   | 21   | 1  |
|         |  |   |  |  |   |  |  | 0  |
|         | CLR RT:  | 08  | 08   | 100%   | 100%  | 29%  | 10%  | 0%   |
| 0012200 | 1988:  | 0   | 0  | 2  | 35  | 24   | 83   | 9  |
|         | CLR:   | 0   | 0  | 1  | 3   | 0  | 24   | 1  |
|         | CLR RT:  | 08  | 0%   | 50%  | 9%  | 08   | 29%  | 11%  |
| 0540100 | 1988:  | 0   | 3  | 1  | 35  | 23   | 68   | 5  |
|         | CLR:   | 0   | 4  | 1  | 33  | 6  | 23   | 5  |
|         | CLR RT:  | 0%  | 133%   | 100%   | 94%   | 26%  | 34%  | 100%   |
| 0440200 | 1988.  | 0   | 0  | 1  | 1   | 6  | 10   | 0  |
| 0110200 |  |   |  |  |   |  |  | Ő  |
|         |  | 08  |  |  |   |  |  | 60   |
|         |  |   |  |  |   |  |  |  |
| 0380200 |  |   |  |  | 3   |  |  | 2  |
|         |  |   |  |  |   |  |  | 0  |
|         | CLR RT:  | 08  | 1008   | 08   | 678   | 218  | 18%  | 08   |
| 0170100 | 1988:  | 0   | 0  | 0  | 1   | 3  | 15   | 2  |
|         | CLR:   | 0   | 0  | 0  |   | 0  | 1  | 0  |
|         | CLR RT:  | 0୫  | 08   | 0%   | 08  | 08   | 78   | 08   |
| 0020600 | 1988:  | 0   | 0  | 1  | 64  | 60   | 156  | 16   |
|         | CLR:   | 0   | 0  | 1  | 52  | 26   | 86   | 11   |
|         | CLR RT:  | 08  | 08   | 100%   | 81%   | 43%  | 55%  | 69%  |
| 0080200 | 1988:  | 0   | 1  | 0  | 2   | 8  | 10   | 7  |
|         | CLR:   |   | 1  |  |   |  |  | 5  |
|         | CLR RT:  | 08  | 100%   | 0%   | 08  | 13%  | 30%  | 71%  |
| 0390200 | 1988:  | N/A   | N/A  | N/A  | N/A   | N/A  | N/A  | N/A  |
|         |  |   |  |  |   |  |  | N/A  |
|         | CLR RT:  |   |  |  |   |  |  | 1411   |
| 0550200 | 1988:  | 0   | 3  | 0  | 22  | 48   | 65   | 2  |
|         |  |   |  |  |   |  |  | ĩ  |
|         | CLR RT:  | 08  | 08   | 0%   | 18%   | 13%  | 9%   | 50%  |
| 0150100 | 1988:  | N/A   | N/A  | N/A  | N/A   | N/A  | N/A  | N/A  |
| 0100100 |  |   |  |  |   |  |  | N/A  |
|         | CLR RT:  |   |  |  |   | 14 11  | 14 11  | 1.4.11   |
| 0590100 | 1988.  | ī   | 0  | 0  | ٨   | 13   | 24   | 4  |
| 0000100 |  |   |  |  |   |  |  | 0  |
|         |  |   | 08   | 0%   | 50%   | 88   | 48   | 08   |
|         |  |   |  |  |   |  |  |  |
| 0660100 | 1988.  | N/A   | N/A  | NI/A   | NI/A  | N/A  | NI/A   | N1/A   |
| 0660100 | 1988:<br>CLR:  | N/A<br>N/A  | N/A<br>N/A   | N/A<br>N/A   |   | N/A<br>N/A   | N/A<br>N/A   | N/A<br>N/A   |
|         | 0012200<br>0540100<br>0440200<br>0380200<br>0170100<br>0020600<br>0080200<br>0390200 | 0370100       1988:<br>CLR:<br>CLR RT:         0012200       1988:<br>CLR:<br>CLR RT:         0540100       1988:<br>CLR:<br>CLR RT:         0440200       1988:<br>CLR:<br>CLR RT:         0380200       1988:<br>CLR:<br>CLR RT:         0170100       1988:<br>CLR:<br>CLR RT:         0020600       1988:<br>CLR:<br>CLR RT:         0080200       1988:<br>CLR:<br>CLR RT:         0080200       1988:<br>CLR:<br>CLR RT:         00390200       1988:<br>CLR:<br>CLR RT:         0390200       1988:<br>CLR:<br>CLR RT:         0150100       1988:<br>CLR:<br>CLR RT:         0150100       1988:<br>CLR:<br>CLR RT:         0150100       1988:<br>CLR:<br>CLR RT:         0150100       1988:<br>CLR:<br>CLR RT:         0590100       1988:<br>CLR:<br>CLR: | 0370100       1988:       0         0012200       1988:       0         0012200       1988:       0         0540100       1988:       0         0540100       1988:       0         0540100       1988:       0         0440200       1988:       0         0380200       1988:       0         0170100       1988:       0         0170100       1988:       0         0170100       1988:       0         0170100       1988:       0         0170100       1988:       0         0170100       1988:       0         0170100       1988:       0         0170100       1988:       0         0170100       1988:       0         0170100       1988:       0         0180200       1988:       0         0180200       1988:       0         01390200       1988:       0         0150100       1988:       0         0150100       1988:       0         0150100       1988:       1         0590100       1988:       1 | 0370100       1988:       0       0         0012200       1988:       0       0         0012200       1988:       0       0         0540100       1988:       0       3         0540100       1988:       0       3         0440200       1988:       0       0         0170100       1988:       0       1         0170100       1988:       0       1         0170100       1988:       0       0         0170100       1988:       0       0         0170100       1988:       0       0         0170100       1988:       0       0         0170100       1988:       0       0         0170100       1988:       0       0         0170100       1988:       0       0         0170100       1988:       0       0         0170100       1988:       0       1         0170100       1988:       0       0         0170100       1988:       0       1         0170100       1988:       0       0         0180200       1988:       0       3 <td>0         0370100         1988:<br/>CLR:<br/>CLR:<br/>CLR:         0<br/>0<br/>0         0<br/>1<br/>0         1<br/>0<br/>0           0012200         1988:<br/>CLR:<br/>CLR:         0<br/>0<br/>0         0<br/>0         2<br/>0<br/>0           0540100         1988:<br/>CLR:<br/>CLR:         0<br/>0<br/>0         3<br/>1<br/>0<br/>0         1<br/>0<br/>0           0540100         1988:<br/>CLR:<br/>CLR:         0<br/>0<br/>0         3<br/>1<br/>0         1<br/>0<br/>0           0440200         1988:<br/>CLR:         0<br/>0<br/>0         0<br/>0<br/>0         1<br/>0<br/>0           0380200         1988:<br/>CLR:         0<br/>0<br/>0         1<br/>0<br/>0         0<br/>0<br/>0           0170100         1988:<br/>CLR:         0<br/>0<br/>0<br/>0         0<br/>0<br/>0<br/>0         0<br/>0<br/>0<br/>0           0020600         1988:<br/>CLR:         0<br/>0<br/>0<br/>0         0<br/>0<br/>0<br/>0         1<br/>0<br/>0           0080200         1988:<br/>CLR:         0<br/>0<br/>0<br/>0         1<br/>0<br/>0         0<br/>0<br/>0           0390200         1988:<br/>CLR:         0<br/>0<br/>0<br/>0<br/>0         3<br/>0<br/>0<br/>0<br/>0<br/>0         0<br/>0<br/>0<br/>0<br/>0           0550200         1988:<br/>CLR:         0<br/>0<br/>0<br/>0<br/>0         3<br/>0<br/>0<br/>0<br/>0<br/>0         0<br/>0<br/>0<br/>0<br/>0           0150100         1988:<br/>CLR:         1<br/>0<br/>0         0<br/>0<br/>0         0<br/>0<br/>0</td> <td>0         0370100       1988:       0       0       1       4         CLR       0       0       1       4         CLR       0%       0%       100%       100%         0012200       1988:       0       0       2       35         0CLR       0%       0%       50%       9%         0540100       1988:       0       3       1       35         CLR       0%       133%       100%       94%         0440200       1988:       0       0       1       1         CLR       0%       0%       0%       0%       0%         0380200       1988:       0       1       0       3         CLR       0%       0%       0%       0%       0%         0170100       1988:       0       0       0       1         CLR       0%       0%       0%       0%       0%       0%         0020600       1988:       0       0       1       64       52         CLR       0%       0%       0%       0%       0%       0%         0080200       1988:       0</td> <td>0         0370100         1988:<br/>CLR         0         0         1         4         14<br/>4           0LR         0         0         1         4         4           0LR         0         0         1         4         4           0LR         0%         0%         100%         100%         29%           0012200         1988:         0         0         2         35         24           0         0         1         3         0         0         2         35         24           0012200         1988:         0         0         1         35         23           0540100         1988:         0         3         1         35         23           0540100         1988:         0         1         0         3         29           0LR:         0         0         1         0         2         6           0170100         1988:         0         1         0         2         6           0170100         1988:         0         0         1         52         26           0170100         1988:         0         0         1</td> <td>0         0370100         1988:<br/>CLR:<br/>CLR:<br/>CLR:         0         0         1         4         14         21<br/>298           0012200         1988:<br/>CLR:         0         0         2         35         24         83<br/>0           0012200         1988:<br/>CLR:         0         0         2         35         24         83<br/>0           0540100         1988:<br/>CLR:         0         3         1         35         23<br/>23         68<br/>23           0540100         1988:<br/>CLR:         0         3         1         35         24         83<br/>24           0440200         1988:<br/>CLR:         0         3         1         35         26         34*           0440200         1988:         0         0         1         1         6         10           CLR:         0         0         0         0         3         29         50           0380200         1988:<br/>CLR:         0         1         0         3         15           0170100         1988:<br/>CLR:         0         0         1         3         15           0020600         1988:<br/>CLR:         0         0         1         52         26         <td< td=""></td<></td> | 0         0370100         1988:<br>CLR:<br>CLR:<br>CLR:         0<br>0<br>0         0<br>1<br>0         1<br>0<br>0           0012200         1988:<br>CLR:<br>CLR:         0<br>0<br>0         0<br>0         2<br>0<br>0           0540100         1988:<br>CLR:<br>CLR:         0<br>0<br>0         3<br>1<br>0<br>0         1<br>0<br>0           0540100         1988:<br>CLR:<br>CLR:         0<br>0<br>0         3<br>1<br>0         1<br>0<br>0           0440200         1988:<br>CLR:         0<br>0<br>0         0<br>0<br>0         1<br>0<br>0           0380200         1988:<br>CLR:         0<br>0<br>0         1<br>0<br>0         0<br>0<br>0           0170100         1988:<br>CLR:         0<br>0<br>0<br>0         0<br>0<br>0<br>0         0<br>0<br>0<br>0           0020600         1988:<br>CLR:         0<br>0<br>0<br>0         0<br>0<br>0<br>0         1<br>0<br>0           0080200         1988:<br>CLR:         0<br>0<br>0<br>0         1<br>0<br>0         0<br>0<br>0           0390200         1988:<br>CLR:         0<br>0<br>0<br>0<br>0         3<br>0<br>0<br>0<br>0<br>0         0<br>0<br>0<br>0<br>0           0550200         1988:<br>CLR:         0<br>0<br>0<br>0<br>0         3<br>0<br>0<br>0<br>0<br>0         0<br>0<br>0<br>0<br>0           0150100         1988:<br>CLR:         1<br>0<br>0         0<br>0<br>0         0<br>0<br>0 | 0         0370100       1988:       0       0       1       4         CLR       0       0       1       4         CLR       0%       0%       100%       100%         0012200       1988:       0       0       2       35         0CLR       0%       0%       50%       9%         0540100       1988:       0       3       1       35         CLR       0%       133%       100%       94%         0440200       1988:       0       0       1       1         CLR       0%       0%       0%       0%       0%         0380200       1988:       0       1       0       3         CLR       0%       0%       0%       0%       0%         0170100       1988:       0       0       0       1         CLR       0%       0%       0%       0%       0%       0%         0020600       1988:       0       0       1       64       52         CLR       0%       0%       0%       0%       0%       0%         0080200       1988:       0 | 0         0370100         1988:<br>CLR         0         0         1         4         14<br>4           0LR         0         0         1         4         4           0LR         0         0         1         4         4           0LR         0%         0%         100%         100%         29%           0012200         1988:         0         0         2         35         24           0         0         1         3         0         0         2         35         24           0012200         1988:         0         0         1         35         23           0540100         1988:         0         3         1         35         23           0540100         1988:         0         1         0         3         29           0LR:         0         0         1         0         2         6           0170100         1988:         0         1         0         2         6           0170100         1988:         0         0         1         52         26           0170100         1988:         0         0         1 | 0         0370100         1988:<br>CLR:<br>CLR:<br>CLR:         0         0         1         4         14         21<br>298           0012200         1988:<br>CLR:         0         0         2         35         24         83<br>0           0012200         1988:<br>CLR:         0         0         2         35         24         83<br>0           0540100         1988:<br>CLR:         0         3         1         35         23<br>23         68<br>23           0540100         1988:<br>CLR:         0         3         1         35         24         83<br>24           0440200         1988:<br>CLR:         0         3         1         35         26         34*           0440200         1988:         0         0         1         1         6         10           CLR:         0         0         0         0         3         29         50           0380200         1988:<br>CLR:         0         1         0         3         15           0170100         1988:<br>CLR:         0         0         1         3         15           0020600         1988:<br>CLR:         0         0         1         52         26 <td< td=""></td<> |

| CAMP HILL   | 0620300 | 1988:<br>CLR: | 0<br>0 | 0<br>0 | 3<br>1 | 2<br>1 | 8<br>0 | 6<br>1 | 0<br>0 |
|-------------|---------|---------------|--------|--------|--------|--------|--------|--------|--------|
|             |         | CLR RT:       | 08     | 08     | 33%    | 50%    | 08     | 178    | 08     |
| CARBON HILL | 0640200 | 1988:         | 0      | 0      | 0      | 0      | 0      | 0      | 0      |
|             |         | CLR:          | 0      | 0      | 0      | 0      | 0      | 0      | 0      |
|             |         | CLR RT:       | 08     | 0%     | 08     | 0%     | 0%     | 0%     | 08     |
| CEDAR BLUFF | 0130200 | 1988:         | 0      | 0      | 0      | 3      | 4      | 9      | 0      |
|             |         | CLR:          | 0      | 0      | 0      | 0      | 0      | 0      | 0      |
|             |         | CLR RT:       | 0%     | 08     | 08     | 0%     | 08     | 08     | 08     |
| CENTRE      | 0130100 | 1988:         | 0      | 0      | 1      | 6      | 31     | 53     | 8      |
|             |         | CLR:          | 0      | 0      | 0      | 1      | 4      | 17     | 3      |
|             |         | CLR RT:       | 0%     | 08     | 0%     | 17%    | 138    | 32%    | 38%    |
| CENTERVILLE | 0070100 | 1988:         | 0      | 0      | 0      | 1      | 2      | 4      | 0      |
|             |         | CLR:          | 0      | 0      | 0      | 0      | 0      | 2      | 0      |
|             |         | CLR RT:       | 08     | 08     | 0%     | 08     | 0%     | 50%    | 08     |
| CHATOM      | 0650300 | 1988:         | 0      | 0      | 0      | 0      | 0      | 0      | 0      |
|             |         | CLR:          | 0      | 0      | 0      | 0      | 0      | 0      | 0      |
|             |         | CLR RT:       | 08     | 0%     | 08     | 08     | 0%     | 08     | 08     |
| CHEROKEE    | 0200400 | 1988:         | 0      | 0      | 0      | 1      | 0      | 2      | 0      |
|             |         | CLR:          | 0      | 0      | 0      | 0      | 0      | 0      | 0      |
|             |         | CLR RT:       | 08     | 08     | 08     | 08     | 08     | 08     | 0%     |
| CITRONELLE  | 0020400 | 1988:         | 0      | 0      | 1      | 3      | 48     | 44     | 3      |
|             |         | CLR:          | 0      | 0      | 0      | 0      | 6      | 2      | 0      |
|             |         | CLR RT:       | 08     | 0%     | 08     | 08     | 13%    | 5%     | 0%     |
| COOSADA     | 0290400 | 1988:         | 0      | 0      | 0      | 0      | 0      | 2      | 0      |
|             |         | CLR:          | 0      | 0      | 0      | 0      | 0      | 1      | 0      |
|             |         | CLR RT:       | 0%     | 08     | 08     | 08     | 08     | 50%    | 08     |
| CORDOVA     | 0640300 | 1988:         | 0      | 0      | 0      | 15     | 27     | 27     | 7      |
|             |         | CLR:          | 0      | 0      | 0      | 1      | 0      | 0      | 1      |
|             |         | CLR RT:       | 08     | 0%     | 08     | 78     | 08     | 08     | 14%    |
| COTTONWOOD  | 0380500 | 1988:         | 0      | 0      | 0      | 0      | 4      | 2      | 0      |
|             |         | CLR:          | 0      | 0      | 0      | 0      | 1      | 1      | 0      |
|             |         | CLR RT:       | 0%     | 0%     | 0%     | 08     | 25%    | 50%    | 0%     |
| CREOLA      | 0021200 | 1988:         | 0      | 0      | 2      | 1      | 30     | 47     | 2      |
|             |         | CLR:          | 0      | 0      | 1      | 0      | 5      | 2      | 0      |
|             |         | CLR RT:       | 08     | 08     | 50%    | 08     | 17%    | 48     | 08     |
| DADEVILLE   | 0620200 | 1988:         | 0      | 0      | 0      | 4      | 15     | 4      | 2      |
|             |         | CLR:          | 0      | 0      | 0      | 0      | 0      | 0      | 1      |
|             |         | CLR RT:       | 08     | 60     | 08     | 08     | 0%     | 0%     | 50%    |

|               |            |         | HOMI | RAPE | ROBB | ASSLT | BURG | LARC | M  |
|---------------|------------|---------|------|------|------|-------|------|------|----|
| S 1,000 - 5,0 | 00 (Contin | ued)    |      |      |      |       |      |      |    |
| DAPHNE        | 0050800    | 1988:   | 0    | 1    | 6    | 4     | 116  | 369  | 2  |
|               |            | CLR:    | Õ    | ō    | 3    | 2     | 12   | 79   |    |
|               |            | CLR RT: | 08   | 0%   | 50%  | 50%   | 10%  | 21%  | 1  |
| DORA          | 0640400    | 1988:   | 0    | 0    | 1    | 15    | 32   | 36   |    |
|               |            | CLR:    | 0    | 0    | 0    | 1     | 2    | 1    |    |
|               |            | CLR RT: | 08   | 08   | 60   | 78    | 68   | 38   |    |
| EAST BREWTON  | 0300300    | 1988:   | 0    | 1    | 0    | 9     | 24   | 43   |    |
|               |            | CLR:    | 0    | 0    | 0    | 3     | 2    | 2    |    |
|               |            | CLR RT: | 0୫   | 08   | 08   | 338   | 88   | 5%   |    |
| ECLECTIC      | 0290300    | 1988:   | 1    | 1    | 1    | 6     | 10   | 29   |    |
|               |            | CLR:    | 1    | 1    | 0    | 7     | 8    | 21   |    |
|               |            | CLR RT: | 100% | 100% | 08   | 1178  | 80%  | 72%  |    |
| ELBA          | 0190100    | 1988:   | 0    | 0    | 1    | 15    | 39   | 80   |    |
|               |            | CLR:    | 0    | 0    | 0    | 8     | 5    | 21   |    |
|               |            | CLR RT: | 08   | 08   | 0%   | 53%   | 13%  | 26%  | 10 |
| EUTAW         | 0350100    | 1988:   | 0    | 0    | 1    | 23    | 47   | 48   |    |
|               |            | CLR:    | 0    | 0    | 1    | 14    | 4    | 8    |    |
|               |            | CLR RT: | 0%   | 0%   | 100% | 61%   | 98   | 17%  | 10 |
| EVERGREEN     | 0210100    | 1988:   | 0    | 1    | 4    | 7     | 23   | 42   |    |
|               |            | CLR:    | 0    | 0    | 0    | 0     | 1    | 3    |    |
|               |            | CLR RT: | 08   | 0୫   | 0%   | 0%    | 48   | 78   |    |
| FALKVILLE     | 0520400    | 1988:   | 0    | 0    | 0    | 1     | 4    | 10   |    |
|               |            | CLR:    | 0    | 0    | 0    | 0     | 3    | 3    |    |
|               |            | CLR RT: | 0%   | 0%   | 0%   | 0%    | 75%  | 30%  |    |
| FLOMATON      | 0300400    | 1988:   | 0    | 0    | 1    | 8     | 8    | 46   |    |
|               |            | CLR:    | 0    | 0    | 0    | 1     | 0    | 1    |    |
|               |            | CLR RT: | 0%   | 08   | 0%   | 13%   | 68   | 28   |    |
| FLORALA       | 0230300    | 1988:   | 0    | 0    | 0    | 0     | 17   | 5    |    |
|               |            | CLR:    | 0    | 0    | 0    | 0     | 1    | 0    |    |
|               |            | CLR RT: | 68   | 08   | 0%   | 0%    | 6%   | 08   |    |
| FOLEY         | 0050300    | 1988:   | 0    | 1    | 3    | 34    | 88   | 150  |    |
|               |            | CLR:    | 0    | 1    | 2    | 31    | 18   | 25   |    |
|               |            | CLR RT: | 08   | 100% | 67%  | 918   | 20%  | 17%  | 2  |
| FORT DEPOSIT  | 0450100    | 1988:   | N/A  | N/A  | N/A  | N/A   | N/A  | N/A  | N  |
|               |            | CLR:    | N/A  | N/A  | N/A  | N/A   | N/A  | N/A  | N  |
|               |            | CLR RT: |      |      |      |       |      |      |    |

| GENEVA      | 0340100 | 1988:<br>CLR:<br>CLR RT: | 3<br>3<br>100% | 1<br>1<br>100% | 0<br>0<br>0% | 14<br>9<br>64% | 17<br>11<br>65% | 52<br>16<br>31% | 4<br>2<br>50% |
|-------------|---------|--------------------------|----------------|----------------|--------------|----------------|-----------------|-----------------|---------------|
| GLENCOE     | 0310400 | 1988:                    | 1              | 0              | 1            | 10             | 32              | 71              | 6             |
|             |         | CLR:<br>CLR RT:          | 1<br>100%      | 0<br>0융        | 0<br>0%      | 1<br>10%       | 1<br>3%         | 4<br>68         | 1<br>178      |
| GOODWATER   | 0220100 | 1988:                    | 2              | 0              | 0            | 1              | 4               | 11              | 0             |
|             |         | CLR:<br>CLR RT:          | 0<br>0왕        | 0<br>0%        | 0<br>0%      | 0<br>0ዓ        | 0<br>0%         | 0<br>0ፄ         | 0<br>0%       |
| GORDO       | 0540200 | 1988:                    | 0              | 0              | 0            | 0              | 7               | 11              | 0             |
|             |         | CLR:                     | 0              | 0              | 0            | 0              | 1               | 1               | 0             |
|             |         | CLR RT:                  | 0%             | 0%             | 0%           | 0%             | 14%             | 98              | 0%            |
| GRAYSVILLE  | 0011600 | 1988:                    | 0              | 0              | 3            | 18             | 17              | 61              | 8             |
|             |         | CLR:<br>CLR RT:          | 0<br>0%        | 0              | 3            | 24             | 2               | 16              | 1             |
|             |         | CLR RI:                  | 08             | 0%             | 100%         | 1338           | 128             | 26%             | 13%           |
| GREENSBORO  | 0360100 | 1988:                    | 2              | 2              | 0            | 7              | 28              | 13              | 1             |
|             |         | CLR:                     | 2              | 2              | 0            | 7              | 10              | 8               | 1             |
|             |         | CLR RT:                  | 100%           | 100%           | 0%           | 100%           | 36%             | 62%             | 100%          |
| GROVE HILL  | 0160300 | 1988:                    | N/A            | N/A            | N/A          | N/A            | N/A             | N/A             | N/A           |
|             |         | CLR:                     | N/A            | N/A            | N/A          | N/A            | N/A             | N/A             | N/A           |
|             |         | CLR RT:                  |                |                |              |                |                 |                 |               |
| GUIN        | 0490300 | 1988:                    | 0              | 0              | 0            | 0              | 7               | 11              | 1             |
|             |         | CLR:                     | 0              | 0              | 0            | 0              | 0               | 2               | 0             |
|             |         | CLR RT:                  | 0%             | 08             | 0%           | 08             | 0%              | 18%             | 08            |
| GULF SHORES | 0050400 | 1988:                    | 0              | 0              | 1            | 6              | 99              | 332             | 14            |
|             |         | CLR:                     | 0              | 0              | 1            | 2              | 13              | 45              | 10            |
|             |         | CLR RT:                  | 0%             | 0%             | 100%         | 338            | 13%             | 148             | 71%           |
| HANCEVILLE  | 0250200 | 1988:                    | 0              | 0              | 0            | 0              | 6               | 9               | 2             |
|             |         | CLR:                     | 0              | 0              | 0            | 0              | 0               | 3               | 0             |
|             |         | CLR RT:                  | 0%             | 0%             | 0%           | 0%             | 0୫              | 33%             | 0%            |
| HARIFORD    | 0340300 | 1988:                    | 0              | 0              | 0            | 0              | 0               | 1               | 0             |
|             |         | CLR:                     | 0              | 0              | 0            | 0              | 0               | 0               | 0             |
|             |         | CLR RT:                  | 0%             | 0%             | 0%           | 0%             | 08              | 08              | 08            |
| HEADLAND    | 0370200 | 1988:                    | 0              | 0              | 2            | 10             | 17              | 88              | 2             |
|             |         | CLR:                     | 0              | 0              | 0            | 6              | 3               | 20              | 2             |
|             |         | CLR RT:                  | 08             | 08             | 08           | 60%            | 188             | 238             | 100%          |
|             |         |                          |                |                |              |                |                 |                 |               |

|                | 00 (0   |         | HOMI | RAPE | TODD | ASSLT | BURG | LARC | M  |
|----------------|---------|---------|------|------|------|-------|------|------|----|
| ES 1,000 - 5,0 |         | nued)   |      |      |      |       |      |      |    |
| HEFLIN         | 0180100 | 1988:   | 0    | 0    | 1    | 0     | 6    | 10   |    |
|                |         | CLR:    | 0    | 0    | 0    | 0     | 1    | 0    |    |
|                |         | CLR RT: | 0%   | 08   | 08   | 08    | 17%  | 0%   | 3  |
| HELENA         | 0590700 | 1988:   | 0    | 2    | 0    | 4     | 1.0  | 32   |    |
|                |         | CLR:    | 0    | 1    | 0    | 0     | 0    | 0    |    |
|                |         | CLR RT: | 08   | 50%  | 0%   | 08    | 0%   | 08   |    |
| HOKES BLUFF    | 0310600 | 1988:   | 0    | 1    | 0    | 2     | 18   | 13   |    |
|                |         | CLR:    | 0    | 2    | 0    | 0     | 12   | 3    |    |
|                |         | CLR RT: | 08   | 200% | 08   | 08    | 67%  | 238  |    |
| JEMISON        | 0140300 | 1988:   | 0    | 0    | 0    | 1     | 12   | 9    |    |
|                |         | CLR:    | 0    | 0    | 0    | 0     | 0    | 0    |    |
|                |         | CLR RT: | 08   | 0%   | 08   | 0%    | 0%   | 0%   |    |
| KILLEN         | 0410700 | 1988:   | 0    | 0    | 1    | 0     | 15   | 21   |    |
|                |         | CLR:    | 0    | 0    | 0    | 0     | 5    | 3    |    |
|                |         | CLR RT: | 08   | 0%   | 08   | 08    | 33%  | 14%  |    |
| KIMBERLY       | 0012900 | 1988:   | 0    | 0    | 1    | 0     | 6    | 0    |    |
|                |         | CLR:    | 0    | 0    | 0    | 0     | 0    | 0    |    |
|                |         | CLR RT: | 08   | 0%   | 08   | 0%    | 0%   | 08   |    |
| LAFAYETTE      | 0120100 | 1988:   | 2    | 1    | 1    | 49    | 25   | 109  |    |
|                |         | CLR:    | 3    | 2    | 2    | 54    | 31   | 120  |    |
|                |         | CLR RT: | 150% | 200% | 200% | 110%  | 124% | 110% | 1  |
| LEIGHTON       | 0200500 | 1988:   | N/A  | N/A  | N/A  | N/A   | N/A  | N/A  | 1  |
|                |         | CLR:    | N/A  | N/A  | N/A  | N/A   | N/A  | N/A  | 1  |
|                |         | CLR RT: |      |      |      |       |      |      |    |
| LEVEL PLAINS   | 0260300 | 1988:   | 0    | 0    | 1    | 0     | 15   | 17   |    |
|                |         | CLR:    | 0    | 0    | 1    | 0     | 1    | 1    |    |
|                |         | CLR RT: | 0୫   | 0%   | 100% | 0%    | 7ቄ   | 68   |    |
| LINCOLN        | 0610400 | 1988:   | 0    | 0    | 0    |       | 27   | 70   |    |
|                |         | CLR;    | 0    |      | 0    |       |      | 7    |    |
|                |         | CLR RT: | 08   | 08   | 08   | 107%  | 118  | 10%  | 9  |
| LINDEN         | 0480200 | 1988:   | 0    | 0    | 0    | 9     | 6    | 33   |    |
|                |         | CLR:    | 0    | 0    | 0    | 8     | 1    | 14   |    |
|                |         | CLR RT: | 0%   | 08   | 0%   | 89%   | 17%  | 42%  | 10 |
| LINEVILLE      | 0170200 | 1988:   | N/A  | N/A  | N/A  | N/A   |      | N/A  | ľ  |
|                |         | CLR:    | N/A  | N/A  | N/A  | N/A   | N/A  | N/A  | 1  |
|                |         | CLR RT: |      |      |      |       |      |      |    |
| LIPSCOMB       | 0012000 | 1988:   | 0    | 0    | 0    | 0     |      | 2    |    |
|                |         | CLR:    | 0    | 0    | 0    | 0     |      | 0    |    |
|                |         | CLR RT: | 0%   | 08   | 0%   | 0%    | 0%   | 08   |    |

.....

| LITTLEVILLE | 0200600 | 1988:<br>CLR: | 0    | 0       | 0       | 0       | 1       | 0       | 0       |
|-------------|---------|---------------|------|---------|---------|---------|---------|---------|---------|
|             |         | CLR RT:       | 08   | 0<br>08 | 0<br>08 | 0<br>08 | 0<br>08 | 0<br>08 | 0<br>0% |
| LIVINGSTON  | 0600200 | 1988:         | 0    | 0       | 1       | 9       | 23      | 69      | 3       |
|             |         | CLR:          | 0    | 0       | 0       | 6       | 11      | 30      | 0       |
|             |         | CLR RT:       | 08   | 08      | 0%      | 67%     | 488     | 438     | 08      |
| LUVERNE     | 0240100 | 1988:         | 1    | 0       | 1       | 7       | 9       | 29      | 1       |
|             |         | CLR:          | 1    | 0       | 1       | 1       | 3       | 3       | 0       |
|             |         | CLR RT:       | 100% | 08      | 100%    | 14%     | 33%     | 10%     | 0%      |
| MARION      | 0530100 | 1988:         | 2    | 1       | 2       | 68      | 62      | 133     | 6       |
|             |         | CLR:          | 3    | 1       | 1       | 54      | 3       | 24      | 2       |
|             |         | CLR RT:       | 150% | 100%    | 50%     | 79%     | 5%      | 18%     | 33%     |
| MILLBROOK   | 0290600 | 1988:         | 0    | 0       | 4       | 0       | 4       | 3       | 0       |
|             |         | CLR:          | 0    | 0       | 2       | 0       | 0       | 0       | 0       |
|             |         | CLR RT:       | 08   | 0%      | 50%     | 0%      | 0%      | 0%      | 08      |
| MONTEVALLO  | 0590300 | 1988:         | 0    | 0       | 1       | 11      | 43      | 105     | 5       |
|             |         | CLR:          | 0    | 0       | 0       | 1       | 1       | 9       | 0       |
|             |         | CLR RT:       | 0%   | 0%      | 0%      | 98      | 28      | 98      | 0%      |
| MOODY       | 0580600 | 1988:         | 1    | 1       | 2       | 52      | 45      | 82      | 17      |
|             |         | CLR:          | 1    | 1       | 1       | 42      | 19      | 50      | 15      |
|             |         | CLR RT:       | 100% | 100%    | 50%     | 81%     | 42%     | 61%     | 88%     |
| MOULTON     | 0420100 | 1988:         | 0    | 0       | 2       | 12      | 20      | 58      | 6       |
|             |         | CLR:          | 0    | 0       | 1       | 6       | 2       | 4       | 2       |
|             |         | CLR RT:       | 0%   | 0%      | 50%     | 50%     | 1.0%    | 78      | 33%     |
| MOUNDVILLE  | 0360200 | 1988:         | 0    | 0       | 0       | 4       | 5       | 11      | 0       |
|             |         | CLR:          | 0    | 0       | 0       | 0       | 0       | 1       | 0       |
|             |         | CLR RT:       | 0%   | 0%      | 0%      | 08      | 0%      | 98      | 08      |
| MT. VERNON  | 0020800 | 1988:         | 0    | 0       | 0       | 5       | 4       | 5       | 0       |
|             |         | CLR:          | 0    | 0       | 0       | 1       | 0       | 0       | 0       |
|             |         | CLR RT:       | 0%   | 0%      | 08      | 20%     | 08      | 08      | 08      |
| NEW BROCTON | 0190300 | 1988:         | 0    | 0       | 1       | 2       | 7       | 3       | 1       |
|             |         | CLR:          | 0    | 0       | 0       | 3       | 2       | 0       | 1       |
|             |         | CLR RT:       | 08   | 08      | 0%      | 150%    | 29%     | 0%      | 100%    |
| NEW HOPE    | 0470400 | 1988:         | 0    | 0       | 0       | 10      | 16      | 12      | 1       |
|             |         | CLR:          | 0    | 0       | 0       | 9       | 7       | 2       | 0       |
|             |         | CLR RT:       | 08   | 08      | 0%      | 90%     | 44%     | 17%     | 0%      |
| NEWION      | 0260500 | 1988:         | 0    | 0       | 1       | 13      | 1       | 7       | 0       |
|             |         | CLR:          | 0    | 0       | 1       | 5       | 0       | 1       | 0       |
|             |         | CLR RT:       | 08   | 0%      | 100%    | 38%     | 08      | 148     | 0%      |

# CITIES 1,000 - 5,000 (Continued)

Q.,

| and the second sec |         |         |     |      |      |      |      |      |      |  |
|--|---------|---------|-----|------|------|------|------|------|------|--|
| ONEONTA  | 0080100 | 1988:   | 0   | 1    | 0    | 32   | 14   | 97   | 9    |  |
|  |         | CLR:    | 0   | 1    | 0    | 39   | 9    | 62   | 5    |  |
|  |         | CLR RT: | 0%  | 100% | 0%   | 122% | 64%  | 64%  | 56%  |  |
| ORANGE BEACH   | 0051200 | 1988:   | 0   | 1    | 0    | 5    | 80   | 201  | 11   |  |
|  |         | CLR:    | 0   | 0    | 0    | 3    | 21   | 31   | 4    |  |
|  |         | CLR RT: | 0%  | 08   | 08   | 60%  | 26%  | 15%  | 36%  |  |
| OWENS CROSSRD  | 0470500 | 1988:   | 0   | 0    | 0    | 2    | 2    | 4    | 1    |  |
|  |         | CLR:    | 0   | 0    | 0    | 0    | 0    | 0    | Ō    |  |
|  |         | CLR RT: | 0%  | 0%   | 0%   | 0%   | 0%   | 0%   | 0%   |  |
| PARRISH  | 0640600 | 1988:   | N/A | N/A  | N/A  | N/A  | N/A  | N/A  | N/A  |  |
|  |         | CLR:    | N/A | N/A  | N/A  | N/A  | N/A  | N/A  | N/A  |  |
|  |         | CLR RT: |     |      |      |      |      |      |      |  |
| PHIL CAMPBELL  | 0330200 | 1988:   | 0   | 0    | 1    | 2    | 3    | 19   | 0    |  |
|  |         | CLR:    | 0   | 0    | 0    | 0    | 0    | 0    | 0    |  |
|  |         | CLR RT: | 0%  | 0%   | 08   | 08   | 0%   | 0%   | 08   |  |
| PRICEVILLE   | 0520900 | 1988:   | 0   | 0    | 0    | 1    | 13   | 28   | 4    |  |
|  |         | CLR:    | 0   | 0    | 0    | 1    | 13   | 28   | 5    |  |
|  |         | CLR RT: | 0%  | 0%   | 08   | 100% | 100% | 100% | 125% |  |
| RAINSVILLE   | 0280700 | 1988:   | 0   | 0    | 1    | 7    | 25   | 23   | 9    |  |
|  |         | CLR:    | 0   | 0    | 0    | 3    | 0    | 0    | 0    |  |
|  |         | CLR RT: | 08  | 08   | 08   | 43%  | 08   | 0%   | 0%   |  |
| RED BAY  | 0330300 | 1988:   | 0   | 0    | 0    | 0    | 1    | 0    | 0    |  |
|  |         | CLR:    | 0   | 0    | 0    | 0    | 1    | 0    | 0    |  |
|  |         | CLR RT: | 08  | 08   | 0%   | 08   | 100% | 0%   | 08   |  |
| REFORM   | 0540300 | 1988:   | 0   | 0    | 1    | 2    | 11   | 26   | 0    |  |
|  |         | CLR:    | 0   | 0    | 1    | 1    | 2    | 8    | 0    |  |
|  |         | CLR RT: | 0%  | 08   | 100% | 50%  | 18%  | 31%  | 0%   |  |
| ROBERTSDALE  | 0050500 | 1988:   | 0   | 0    | 0    | 10   | 39   | 40   | 7    |  |
|  |         | CLR:    | 0   | 0    | 0    | 10   | 4    | 15   | 4    |  |
|  |         | CLR RT: | 08  | 60   | 08   | 100% | 10%  | 38%  | 57%  |  |
| SAMSON   | 0340200 | 1988:   | 0   | 0    | 0    | 7    | 22   | 12   | 1    |  |
|  |         | CLR:    | 0   | 0    | 0    | 0    | 5    | 0    | 0    |  |
|  |         | CLR RT: | 0୫  | 0୫   | 08   | 08   | 23%  | 0%   | 08   |  |
| SATSUMA  | 0020700 | 1988:   | 0   | 1    | 2    | 6    | 38   | 151  | 4    |  |
|  |         | CLR:    | 0   | 0    | 2    | 3    | 3    | 14   | 0    |  |
|  |         | CLR RT: | 0%  | 08   | 100% | 50%  | 88   | 98   | 0%   |  |
|  |         |         |     |      |      |      |      |      |      |  |

| CITIES | 1,000 | - 5 | ,000 | (Continued) |
|--------|-------|-----|------|-------------|
|        |       |     |      |             |

| SLOCOMB       | 0340400 | 1988:<br>CLR: | 0   | 0<br>0 | 0   | 1    | 12<br>0 | 4       | 1       |
|---------------|---------|---------------|-----|--------|-----|------|---------|---------|---------|
|               |         | CLR RT:       | 0%  | 0%     | 0%  | 100% | 0%      | 0%      | 0%      |
| SPRINGVILLE   | 0580400 | 1988:         | 0   | 0      | 0   | 4    | 16      | 15      | 0       |
|               |         | CLR:          | 0   | 0      | 0   | 2    | 3       | 2       | 0       |
|               |         | CLR RT:       | 0%  | 08     | 08  | 50%  | 19%     | 138     | 08      |
| STEVENSON     | 0390300 | 1988:         | 0   | 0      | 0   | 1    | 1       | 7       | 2       |
|               |         | CLR:          | 0   | 0      | 0   | 0    | 0       | 0       | 0       |
|               |         | CLR RT:       | 0୫  | 0%     | 0୫  | 0%   | 08      | 0%      | 08      |
| SULLIGENT     | 0400100 | 1988:         | 0   | 0      | 0   | 0    | 1       | 1       | 1       |
|               |         | CLR:          | 0   | 0      | 0   | 0    | 0       | 0       | 0       |
|               |         | CLR RT:       | 0%  | 0%     | 0%  | 0%   | 08      | 08      | 08      |
| SUMITON       | 0640500 | 1988:         | 0   | 0      | 3   | 9    | 35      | 48      | 13      |
|               |         | CLR:          | 0   | 0      | 1   | 0    | 2       | 0       | 2       |
|               |         | CLR RT:       | 08  | 08     | 33% | 08   | 68      | 0%      | 15%     |
| TALLASSEE     | 0290200 | 1988:         | 0   | 2      | 3   | 84   | 89      | 218     | 14      |
|               |         | CLR:          | 0   | 1      | 0   | 37   | 8       | 37      | 7       |
|               |         | CLR RT:       | 0%  | 50%    | 08  | 448  | 98      | 17%     | 50%     |
| THOMASVILLE   | 0160200 | 1988:         | 0   | 0      | 0   | 1    | 2       | 8       | 1       |
|               |         | CLR:          | 0   | 0      | 0   | 0    | 1       | 8       | 0       |
|               |         | CLR RT:       | 0%  | 0%     | 0%  | 08   | 50%     | 100%    | 0%      |
| THORSBY       | 0140400 | 1988:         | 0   | 0      | 0   | 1    | 2       | 3       | 0       |
|               |         | CLR:          | 0   | 0      | 0   | 0    | 1       | 0       | 0       |
|               |         | CLR RT:       | 0%  | 08     | 0%  | 0%   | 50%     | 08      | 08      |
| TOWNCREEK     | 0420200 | 1988:         | N/A | N/A    | N/A | N/A  | N/A     | N/A     | N/A     |
|               |         | CLR:          | N/A | N/A    | N/A | N/A  | N/A     | N/A     | N/A     |
|               |         | CLR RT:       |     |        |     |      |         |         |         |
| TRINITY       | 0520700 | 1988:         | 0   | 0      | 0   | 4    | 10      | 15      | 0       |
|               |         | CLR:          | 0   | 0      | 0   | 2    | 0       | 3       | 0       |
|               |         | CLR RT:       | 08  | 08     | 0%  | 50%  | 0%      | 20%     | 08      |
| TRUSSVILLE    | 0012100 | 1988:         | 0   | 1      | 2   | 8    | 33      | 94      | 4       |
|               |         | CLR:          | 0   | 1      | 1   | 2    | 2       | 18      | 1       |
|               |         | CLR RT:       | 08  | 100%   | 50% | 25%  | 6%      | 19%     | 25%     |
| UNION SPRINGS | 0090100 | 1988:         | 0   | 0      | 1   | 1    | 133     | 100     | 0       |
|               |         | CLR:          | 0   | 0      | 0   | 0    | 9       | 18      | 0       |
|               |         | CLR RT:       | 08  | 0%     | 0%  | 08   | 78      | 18%     | 08      |
| UNION TOWN    | 0530200 | 1988:         | 0   | 0      | 0   | 26   | 0       | 0       | 0       |
|               |         | CLR:          | 0   | 0      | 0   | 26   | 0       | 0       | 0       |
|               |         | CLR RT:       | 0%  | 08     | 08  | 100% | 0<br>0% | 0<br>0% | 0<br>0왕 |

| WARRIOR     | 0012300 | 1988:           | 0       | 0       | 0       | 9<br>7    | 10       | 47        | 7         |
|-------------|---------|-----------------|---------|---------|---------|-----------|----------|-----------|-----------|
|             |         | CLR:<br>CLR RT: | 0<br>0୫ | 0<br>0% | 0<br>0% | 788       | 5<br>50% | 6<br>13%  | 1<br>14%  |
| WEAVER      | 0110400 | 1988:           | 0       | 0       | 0       | 19        | 26       | 59        | 8         |
|             |         | CLR:<br>CLR RT: | 0<br>08 | 0<br>0% | 0<br>0% | 3<br>16%  | 2<br>8%  | 13<br>22% | 1<br>13%  |
| WINFIELD    | 0490200 | 1988:           | 0       | 0       | 0       | 1         | 23       | 35        | 5         |
|             |         | CLR:<br>CLR RT: | 0<br>0୫ | 0<br>0% | 0<br>0% | 0<br>0웅   | 1<br>4%  | 0<br>0%   | 0<br>0ፄ   |
| YORK        | 0600100 | 1988:           | 0       | 0       | 0       | 3         | 9        | 6         | 4         |
|             |         | CLR:<br>CLR RT: | 0<br>0% | 0<br>0೪ | 0<br>08 | 3<br>100% | 0<br>0%  | 0<br>0웅   | 4<br>100% |
| R 1,000     |         |                 |         |         |         |           |          |           |           |
| BEAR CREEK  | 0490700 | 1988:           | 0       | 0       | 0       | 0         | 0        | 0         | 0         |
|             |         | CLR:<br>CLR RT: | 0<br>0ፄ | 0<br>08 | 0<br>0용 | 0<br>0%   | 0<br>0%  | 0<br>0웅   | 0<br>0웅   |
| CLAYHATCHEE | 0260900 | 1988:           | N/A     | N/A     | N/A     | N/A       | N/A      | N/A       | N/A       |
|             |         | CLR:<br>CLR RT: | N/A     | N/A     | N/A     | N/A       | N/A      | N/A       | N/A       |
| COURTLAND   | 0420300 | 1988:           | 0       | 0       | 0       | 0         | 4        | 11        | 0         |
|             |         | CLR:<br>CLR RT: | 0<br>0ዩ | 0<br>0୫ | 0<br>0% | 0<br>0୫   | 0<br>0%  | 3<br>27%  | 0<br>0ፄ   |
| FLINT CITY  | 0520500 | 1988:           | 0       | 0       | 0       | 4         | 12       | 17        | 2         |
|             |         | CLR:<br>CLR RT: | 0<br>0% | 0<br>0% | 0<br>0% | 3<br>0%   | 5<br>42% | 6<br>35%  | 0<br>0왕   |
| GARDEN CITY | 0250300 | 1988:           | 0       | 0       | 0       | 1         | 0        | 0         | 0         |
|             |         | CLR:<br>CLR RT: | 0<br>0% | 0<br>0୫ | 0<br>0원 | 0<br>0%   | 0<br>0왕  | 0<br>0%   | 0<br>0웅   |
| GURLEY      | 0470300 | 1988:           | 0       | 0       | 0       | 7         | 8        | 9         | 1         |
|             |         | CLR:<br>CLR RT: | 0<br>0% | 0<br>0% | 0<br>0୫ | 4<br>57%  | 0<br>0%  | 3<br>33%  | 0<br>0%   |
| HOLLYWOOD   | 0390400 | 1988:           | 0       | 0       | 0       | 3         | 8        | 8         | 1         |
|             |         | CLR:<br>CLR RT: | 0<br>0୫ | 0<br>0% | 0<br>0왕 | 0<br>0웅   | 1<br>13% | 1<br>13%  | 0<br>0%   |
| HURTSBORO   | 0570200 |                 | 0       | 0       | 0       | 2         | 24       | 4         | 1         |
|             |         | CLR:<br>CLR RT: | 0<br>0% | 0<br>0% | 0<br>0용 | 1<br>50%  | 1<br>48  | 2<br>50%  | 1<br>100% |

.

UNDER 1,000 (Continued)

|   | MAPLESVILLE  |             |                 |     |     |     |      |     |         | 0      |
|---|--------------|-------------|-----------------|-----|-----|-----|------|-----|---------|--------|
| 1 |              | 0140200     | 1988:<br>CID:   | 0   | 0   | 0   | 0    | 0   | 1       | 0      |
|   |              |             | CLR:<br>CLR RT: | 08  | 08  | 0%  | 08   | 08  | 0<br>0ፄ | 08     |
|   |              |             | CTW WI:         | 0%  | 03  | 05  | 0.6  | 08  | 08      | 08     |
| 1 | MORRIS       | 0012600     | 1988:           | 0   | 0   | 0   | 5    | 5   | 17      | 0      |
|   |              |             | CLR:            | 0   | 0   | 0   | 3    | 2   | 8       | 0      |
|   |              |             | CLR RT:         | 08  | 0%  | 0%  | 60%  | 40% | 478     | 0%     |
|   | NAPIERFIELD  | 0260400     | 1988:           | 0   | 0   | 0   | 2    | 3   | 5       | 2      |
|   |              | 1.122.122.1 | CLR:            | 0   | 0   | 0   | 1    | 0   | 2       | 2<br>1 |
|   |              |             | CLR RT:         | 08  | 0%  | 0%  | 50%  | 0%  | 40%     | 50%    |
|   | NOTASULGA    | 0460200     | 1988:           | 0   | 0   | 0   | 1    | 15  | 3       | 1      |
|   | to it bollor | 0100200     | CLR:            | 0   | 0   | 0   | î    | 0   | 2       | ī      |
|   |              |             | CLR RT:         | 0%  | 0%  | 0%  | 100% | 0%  | 67%     | 08     |
|   | ROCKFORD     | 0220200     | 1988:           | 0   | 0   | 0   | 0    | 0   | 0       | 1      |
|   |              | 000000      | CLR:            | 0   | 0   | Õ   | Õ    | Õ   | Ő       | õ      |
|   |              |             | CLR RT:         | 0%  | 0%  | 0%  | 08   | 08  | 08      | 08     |
|   | SILVER HILL  | 0050700     | 1988:           | N/A | N/A | N/A | N/A  | N/A | N/A     | N/A    |
|   |              |             | CLR:            | N/A | N/A | N/A | N/A  | N/A | N/A     | N/A    |
|   |              |             | CLR RT:         |     |     |     |      |     |         |        |
|   | SIPSEY       | 0640900     | 1988:           | 0   | 0   | 0   | 0    | 0   | 2       | 0      |
|   |              |             | CLR:            | 0   | 0   | 0   | 0    | 0   | 0       | 0      |
|   |              |             | CLR RT:         | 0%  | 0%  | 0%  | 0%   | 0%  | 08      | 0%     |
|   | SNEAD        | 0080400     | 1988:           | 0   | 0   | 0   | 0    | 3   | 1       | 1      |
|   |              | 2223226     | CLR:            | 0   | 0   | 0   | 0    | 0   | 0       | 0      |
|   |              |             | CLR RT:         | 0%  | 0%  | 0%  | 08   | 0%  | 0%      | 0%     |
|   | SUMMERDALE   | 0050900     | 1988:           | N/A | N/A | N/A | N/A  | N/A | N/A     | N/A    |
|   |              |             | CLR:            | N/A | N/A | N/A | N/A  | N/A | N/A     | N/A    |
|   |              |             | CLR RT:         |     |     |     |      |     |         |        |
| , | THOMASION    | 0480300     | 1988:           | 0   | 0   | 0   | 0    | 4   | 2       | C      |
|   |              |             | CLR:            | 0   | 0   | 0   | 0    | 2   | 0       | 0      |
|   |              |             | CLR RT:         | 08  | 08  | 0%  | 08   | 50% | 0%      | 0%     |
| 1 | WILMER       | 0020900     | 1988:           | 0   | 0   | 0   | 0    | 8   | 3       | 0      |
|   |              |             | CLR:            | 0   | 0   | 0   | 0    | 0   | 0       | 0      |
|   |              |             | CLR RT:         | 08  | 0%  | 08  | 08   | 08  | 08      | 08     |
|   | WILTON       | 0590800     | 1988:           | N/A | N/A | N/A | N/A  | N/A |         | N/A    |
|   |              |             | CLR:            | N/A | N/A | N/A | N/A  | N/A | N/A     | N/A    |
|   |              |             | CLR RT:         |     |     |     |      |     |         |        |

| STATE | UNIVERSITIES |
|-------|--------------|

| AUBURN UV     | 0430300 | 1988:<br>CLR: | 0<br>0 | 0  | 2    | 10<br>5 | 43<br>3 | 398<br>30 | 5<br>1 |  |
|---------------|---------|---------------|--------|----|------|---------|---------|-----------|--------|--|
|               |         | CLR RT:       | 0%     | 08 | 0%   | 50%     | 5<br>78 | 88        | 20%    |  |
| AUM           | 0030700 | 1988:         | 0      | 0  | 0    | 0       | 5       | 65        | 4      |  |
|               |         | CLR:          | 0      | 0  | 0    | 0       | 0       | 2         | 1      |  |
|               |         | CLR RT:       | 0%     | 0% | 0%   | 0%      | 0%      | 3%        | 25%    |  |
| JAX STATE     | 0110800 | 1988:         | 0      | 0  | 1    | 13      | 10      | 126       | 0      |  |
|               |         | CLR:          | 0      | 0  | 2    | 9       | 5       | 22        | 0      |  |
|               |         | CLR RT:       | 0%     | 0% | 200% | 69%     | 50%     | 17%       | 0%     |  |
| LIVINGSTON    | 0600500 | 1988:         | 0      | 0  | 0    | 0       | 0       | 1         | 0      |  |
|               |         | CLR:          | 0      | 0  | 0    | 0       | 0       | 0         | 0      |  |
|               |         | CLR RT:       | 08     | 0% | 08   | 0%      | 0%      | 0%        | 08     |  |
| TROY STATE    | 0550300 | 1988:         | 0      | 0  | 0    | 0       | 2       | 9         | 0      |  |
|               |         | CLR:          | 0      | 0  | 0    | 0       | 0       | 0         | 0      |  |
|               |         | CLR RT:       | 0%     | 0% | 0%   | 0%      | 0%      | 0%        | 0%     |  |
| UV OF ALABAMA | 0630300 | 1988:         | 0      | 1  | 2    | 6       | 54      | 512       | 12     |  |
|               |         | CLR:          | 0      | 0  | 0    | 3       | 6       | 56        | 3      |  |
|               |         | CLR RT:       | 0%     | 0% | 0%   | 50%     | 11%     | 11%       | 25%    |  |
| UA HUNTSVILLE | 0470700 | 1988:         | 0      | 0  | 0    | 0       | 1       | 7         | 0      |  |
|               |         | CLR:          | 0      | 0  | 0    | 0       | 0       | 0         | 0      |  |
|               |         | CLR RT:       | 0%     | 08 | 0%   | 0%      | 08      | 08        | 0%     |  |
| UV OF SO ALA  | 0021400 | 1988:         | 0      | 0  | 1    | 2       | 17      | 102       | 4      |  |
|               |         | CLR:          | 0      | 0  | 0    | 2       | 7       | 25        | 1      |  |
|               |         | CLR RT:       | 0%     | 0% | 08   | 100%    | 41%     | 25%       | 25%    |  |
| UV MONTEVALLO | 0591100 | 1988:         | 0      | 0  | 0    | 0       | 1       | 31        | 0      |  |
|               |         | CLR:          | 0      | 0  | 0    | 0       | 0       | 1         | 0      |  |
|               |         | CLR RT:       | 0%     | 08 | 0%   | 0%      | 0%      | 38        | 0%     |  |
|               |         |               |        |    |      |         |         |           |        |  |

# COUNTY DATA

Alabama is comprised of sixty-seven (67) counties, each averaging 756.8 square miles.

Incorporated and unincorporated areas not having a municipal police department are protected by the county sheriff and are included in his jurisdiction. Since UCR data deals with criminal activity in a particular geographic area rather than with law enforcement agencies' activities, we do not intend, nor recommend, that this data be used to evaluate or compare one agency with another.

So, due to the diverse demographic characteristics, the county data will be presented in alphabetical order rather than by population strata. It will include reported crime and clearance data submitted by Alabama's 67 county sheriffs. County data does <u>not</u> include crime data submitted by municipal police departments contained within the county boundaries. The numbers in parentheses, on the following pages, denote the number of months the agency reported to UCR if it was less than twelve.

101

COUNTY SHERIFF'S OFFICES

|          | AUTAUGA  | 0040000 | 1988:      | 0     | 4    | 7     | 10    | 75   | 68   | 4     |  |
|----------|----------|---------|------------|-------|------|-------|-------|------|------|-------|--|
|          | (14,430) |         | 1987:      | 0     | 2    | 1     | 12    | 74   | 45   | 11    |  |
|          |          |         | % Change   | -     | 100% | 600%  | -17%  | 18   | 51%  | -64%  |  |
|          | BALDWIN  | 0050000 | 1988:      | 2     | 8    | 14    | 114   | 381  | 494  | 47    |  |
|          | (63,115) | 1.00    | 1987:      | 6     | 10   | 8     | 101   | 467  | 472  | 56    |  |
| 100/110/ |          |         | % Change   | -67%  | -20% | 75%   | 13%   | -18% | 5%   | -16%  |  |
|          | BARBOUR  | 0060000 | 1988:      | 1     | 2    | 0     | 14    | 45   | 30   | 0     |  |
|          | (12,988) |         | 1987: (11) |       | 1    | 1     | 14    | 38   | 49   | 6     |  |
|          |          |         | & Change   | -50%  | 100% | -100% | 0%    | 18%  | -39% | -100% |  |
|          | BIBB     | 0070000 | 1988:      | N/A   | N/A  | N/A   | N/A   | N/A  | N/A  | N/A   |  |
|          | (9,617)  |         | 1987:      | N/A   | N/A  | N/A   | N/A   | N/A  | N/A  | N/A   |  |
|          |          |         | % Change   |       |      |       |       |      |      |       |  |
|          | BLOUNT   | 008000  | 1988:      | 1     | 2    | 6     | 40    | 201  | 179  | 33    |  |
|          | (31,805) |         | 1987:      | 0     | 0    | 1     | 1     | 201  | 176  | 24    |  |
|          |          |         | % Change   | -     | -    | 500%  | 3900% | 08   | 2%   | 38%   |  |
|          | BULLOCK  | 0090000 | 1988:      | N/A   | N/A  | N/A   | N/A   | N/A  | N/A  | N/A   |  |
|          | (6,071)  |         | 1987:      | N/A   | N/A  | N/A   | N/A   | N/A  | N/A  | N/A   |  |
|          |          |         | % Change   |       |      |       |       |      |      |       |  |
|          | BUTLER   | 0100000 | 1988:      | 2     | 0    | 0     | 0     | 5    | 61   | 3     |  |
|          | (12,437) |         | 1987: (5)  | 0     | 0    | 0     | 0     | 0    | 19   | 0     |  |
|          |          |         | % Change   | -     | 0%   | 08    | 0%    | -    | 2218 | -     |  |
|          | CALHOUN  | 0110000 |            | 0     | 6    | 5     | 67    | 152  | 191  | 33    |  |
|          | (65,634) |         | 1987:      | 2     | 1    | 4     | 72    | 175  | 240  | 15    |  |
|          |          |         | % Change   | -100% | 500% | 25%   | -78   | -138 | -20% | 120%  |  |
|          | CHAMBERS | 0120000 |            | 1     | 1    | 0     | 14    | 33   | 19   | 3     |  |
|          | (19,569) |         | 1987:      | 2     | 4    | 2     | 17    | 23   | 7    | 3     |  |
|          |          |         | % Change   | -50%  | -75% | -100% | -18%  | 43%  | 1718 | 08    |  |
|          | CHEROKEE | 0130000 | 1988: (8)  | 2     | 1    | 3     | 15    | 144  | 130  | 21    |  |
|          | (16,374) |         | 1987:      | 2     | 2    | 4     | 12    | 125  | 120  | 23    |  |
|          |          |         | % Change   | 0%    | -50% | -25%  | 25%   | 15%  | 88   | -98   |  |
|          | CHILION  | 0140000 | 1988:      | 0     | 2    | 4     | 8     | 164  | 148  | 30    |  |
|          | (20,039) |         | 1987: (11) |       | 0    | 1     | 14    | 182  | 103  | 20    |  |
|          |          |         | % Change   | -100% | -    | 300%  | -438  | -10% | 448  | 50%   |  |
|          | CHOCTAW  | 0150000 |            | 0     | 2    | 1     | 6     | 56   | 61   | 8     |  |
|          | (15,362) |         | 1987:      | 2     | 6    | 2     | 10    | 61   | 66   | 6     |  |
|          |          |         | % Change   | -1008 | -678 | -50%  | -40%  | -88  | -88  | 33%   |  |

| CLARKE<br>(15,053)   | 0160000 | 1988:<br>1987: (6)<br>% Change     | N/A<br>0       | N/A<br>0        | N/A<br>0        | N/A<br>5         | N/A<br>22          | N/A<br>9           | N/A<br>2        |
|----------------------|---------|------------------------------------|----------------|-----------------|-----------------|------------------|--------------------|--------------------|-----------------|
| CLAY<br>(9,237)      | 0170000 | 1988:<br>1987: (8)<br>% Change     | N/A<br>0       | N/A<br>0        | N/A<br>1        | N/A<br>0         | N/A<br>13          | N/A<br>16          | N/A<br>0        |
| CLEBURNE<br>(10,057) | 0180000 | 1988:<br>1987:(11)<br>% Change     | 0<br>0<br>0%   | 2<br>0<br>-     | 1<br>6<br>-83%  | 4<br>3<br>33%    | 54<br>57<br>−5%    | 44<br>52<br>-15%   | 6<br>16<br>-63% |
| COFFEE<br>(15,003)   | 0190000 | 1988:(10)<br>1987: (9)<br>% Change | 0<br>0<br>0%   | 0<br>1<br>-100% | 1<br>1<br>0%    | 0<br>3<br>-100%  | 16<br>12<br>33ቄ    | 20<br>21<br>-5%    | 6<br>2<br>200%  |
| COLBERT<br>(20,687)  | 0200000 | 1988:<br>1987:<br>% Change         | 2<br>2<br>0%   | 0<br>3<br>-100% | 0<br>0<br>0%    | 4<br>1<br>300%   | 40<br>65<br>-38%   | 54<br>36<br>50%    | 4<br>6<br>-33%  |
| CONECUH<br>(11,260)  | 0210000 | 1988:<br>1987:<br>% Change         | N/A<br>N/A     |                 |                 | N/A<br>N/A       | N/A<br>N/A         | N/A<br>N/A         | N/A<br>N/A      |
| COOSA<br>(9,479)     | 0220000 | 1988:<br>1987:<br>% Change         | 2<br>1<br>100% | 0<br>0<br>0%    | 0<br>2<br>-100% | 3<br>29<br>-90%  | 89<br>88<br>1%     | 39<br>45<br>-13%   | 12<br>3<br>300% |
| COVINGTON (17,123)   | 0230000 | 1988:(10)<br>1987:(11)<br>% Change | 0<br>0<br>0%   | 0<br>0<br>0%    | 0<br>0<br>0%    | 1<br>4<br>-75%   | 45<br>42<br>7웅     | 60<br>55<br>9%     | 3<br>6<br>-50%  |
| CRENSHAW<br>(10,272) | 0240000 | 1988:<br>1987:<br>% Change         | 1<br>0<br>-    | 1<br>0<br>-     | 0<br>1<br>-100% | 3<br>8<br>-63%   | 45<br>56<br>−20%   | 24<br>22<br>9%     | 3<br>2<br>50%   |
| CULLMAN<br>(51,506)  | 0250000 | 1988:<br>1987:<br>% Change         | 1<br>1<br>0%   | 4<br>1<br>300%  | 3<br>3<br>0%    | 14<br>6<br>133%  | 131<br>154<br>-15% | 195<br>222<br>-12% | 25<br>13<br>92% |
| DALE<br>(23,096)     | 0260000 | 1988:(11)<br>1987:(11)<br>% Change | 1              | 1<br>3<br>-67%  | 3<br>0<br>-     | 11<br>21<br>-48% | 32<br>31<br>3%     | 34<br>60<br>-43%   | 4<br>3<br>33%   |
| DALLAS<br>(27,580)   | 0270000 | 1988:<br>1987:<br>% Change         | 3<br>2<br>50%  | 1<br>7<br>-86%  | 7<br>3<br>133%  | 2<br>0<br>-      | 144<br>169<br>-15% | 109<br>165<br>-34% | 18<br>10<br>80% |

| DEKALB<br>(38,989)   | 0280000 | 1988:<br>1987:<br>% Change     | 2<br>1<br>100%  | 5<br>5<br>0%    | 1<br>3<br>-67%  | 35<br>49<br>-29% | 191<br>168<br>14% | 100<br>122<br>-18% | 29<br>36<br>-19% |
|----------------------|---------|--------------------------------|-----------------|-----------------|-----------------|------------------|-------------------|--------------------|------------------|
| ELMORE<br>(33,273)   | 0290000 | 1988:<br>1987:<br>% Change     | 2<br>2<br>0%    | 8<br>10<br>-20% | 19<br>15<br>27% | 96<br>77<br>25%  | 441<br>396<br>11% | 326<br>312<br>4%   | 44<br>32<br>38%  |
| ESCAMBIA<br>(16,171) | 0300000 | 1988:<br>1987:<br>% Change     | 0<br>2<br>-100% | 2<br>3<br>-33%  | 3<br>0<br>-     | 16<br>19<br>-16% | 49<br>60<br>-18%  | 80<br>82<br>-2%    | 10<br>7<br>43%   |
| ETOWAH<br>(28,753)   | 0310000 | 1988:<br>1987:<br>% Change     | 2<br>2<br>0%    | 3<br>4<br>-25%  | 2<br>1<br>100%  | 41<br>35<br>17%  | 115<br>140<br>-18 | 123<br>118<br>4    | 20<br>22<br>-9   |
| FAYETTE<br>(13,676)  | 0320000 | 1988:<br>1987:<br>% Change     | 0<br>1<br>-100% | 0<br>0<br>0%    | 0<br>0<br>0%    | 0<br>9<br>-100%  | 35<br>52<br>-33%  | 36<br>41<br>-12%   | 1<br>3<br>-67%   |
| FRANKLIN<br>(15,573) | 0330000 | 1988:<br>1987: (4)<br>% Change | N/A<br>0        | N/A<br>0        | N/A<br>1        | N/A<br>2         | N/A<br>20         | N/A<br>25          | N/A<br>2         |
| GENEVA<br>(12,037)   | 0340000 | 1988:<br>1987:<br>% Change     | 1<br>3<br>-67%  | 2<br>2<br>0%    | 0<br>1<br>-100% | 13<br>16<br>-19% | 56<br>70<br>-20%  | 50<br>94<br>-47%   | 8<br>7<br>14%    |
| GREENE<br>(8,605)    | 0350000 | 1988:<br>1987:<br>% Change     | 0<br>2<br>-100% | 1<br>5<br>-80%  | 7<br>6<br>17%   | 45<br>72<br>-38% | 76<br>63<br>21%   | 70<br>58<br>21%    | 5<br>6<br>-17%   |
| HALE<br>(11,200)     | 0360000 | 1988:<br>1987: (3)<br>% Change | 0<br>0<br>0%    | 0<br>0<br>0%    | 0<br>0<br>0%    | 1<br>0<br>-      | 32<br>5<br>540%   | 19<br>3<br>533%    | 1<br>0<br>-      |
| HENRY<br>(8,892)     | 0370000 | 1988:<br>1987:<br>% Change     | 0<br>0<br>0%    | 0<br>0<br>0%    | 1<br>0<br>-     | 1<br>4<br>-75%   | 29<br>35<br>-17%  | 28<br>42<br>-33%   | 3<br>2<br>50%    |
| HOUSTON<br>(23,812)  | 0380000 | 1988:<br>1987:<br>% Change     | 0<br>3<br>-100% | 3<br>3<br>0%    | 4<br>0<br>-     | 55<br>15<br>267% | 162<br>70<br>131% | 211<br>112<br>88%  | 19<br>13<br>46%  |
| JACKSON<br>(30,067)  | 0390000 | 1988:<br>1987:<br>% Change     | 6<br>2<br>200%  | 6<br>10<br>-40% | 3<br>1<br>200%  | 48<br>49<br>-2%  | 163<br>161<br>1%  | 132<br>193<br>-32% | 41<br>41<br>0%   |

| EFFERSON<br>161,113) | 0010000 | 1988:<br>1987:<br>% Change        | 13<br>12<br>8%   | 48<br>50<br>-4%   | 127<br>149<br>-15%   | 943<br>1041<br>-9%   | 1968<br>1895<br>4%  | 2816<br>2795<br>1%  | 489<br>425<br>15%   |   |
|----------------------|---------|-----------------------------------|--|---|--|--|---|---|---|---|
| AMAR<br>11,948)      | 0400000 | 1988:<br>1987:<br>% Change        | N/A<br>N/A   | N/A<br>N/A  |  | N/A<br>N/A   |   | 20.04   | N/A<br>N/A  |   |
| AUDERDALE<br>46,127) | 0410000 | 1988:<br>1987:<br>% Change        | 0<br>0<br>0%   | 0<br>3<br>-100%   | 2<br>8<br>-75%   | 15<br>18<br>-17%   | 247<br>265<br>-7%   | 221<br>228<br>-3%   | 39<br>51<br>-24%  |   |
| AWRENCE<br>26,306)   | 0420000 | 1988:<br>1987:<br>% Change        | 0<br>1<br>-100%  | 4<br>3<br>33%   | 0<br>1<br>-100%  | 43<br>64<br>-33%   | 68<br>121<br>-44%   | 64<br>122<br>-48%   | 11<br>27<br>-59%  |   |
| EE<br>27,024)        | 0430000 | 1988:<br>1987:(11)<br>% Change    | 2<br>0<br>-  | 3<br>0<br>-   | 5<br>2<br>150%   | 43<br>36<br>19%  | 280<br>151<br>85%   | 220<br>119<br>85%   | 16<br>7<br>129%   |   |
| IMESTONE<br>34,682)  | 0440000 | 1988:<br>1987:<br>% Change        | 1<br>1<br>0%   | 0<br>0<br>0%  | 3<br>2<br>50%  | 31<br>40<br>-23%   | 97<br>95<br>2%  | 96<br>122<br>-21%   | 20<br>23<br>-13%  |   |
| OWNDES<br>13,342)    | 0450000 | 1988:(10)<br>1987:<br>% Change    | 3<br>4<br>-25%   | 1<br>1<br>0%  | 3<br>0<br>-  | 6<br>7<br>-148   | 82<br>95<br>-14%  | 78<br>63<br>248   | 3<br>10<br>-70%   |   |
| ACON<br>12,681)      | 0460000 | 1988:<br>1987:(11)<br>% Change    | 2<br>0<br>-  | 2<br>4<br>-50%  | 8<br>2<br>300%   | 48<br>34<br>41%  | 150<br>125<br>20%   | 81<br>50<br>62%   | 11<br>5<br>120%   |   |
| ADISON<br>60,862)    | 0470000 | 1988:<br>1987:<br>% Change        | 4<br>2<br>100%   | 5<br>8<br>-38%  | 6<br>8<br>-25%   | 59<br>46<br>28%  | 176<br>153<br>15%   | 282<br>246<br>15%   | 28<br>27<br>4%  |   |
| ARENGO<br>13,730)    | 0480000 | 1988:<br>1987:<br>% Change        | 2<br>0<br>   | 2<br>2<br>0号  | 1<br>1<br>0%   | 12<br>7<br>71%   | 51<br>34<br>50%   | 34<br>22<br>55%   | 6<br>2<br>200%  |   |
| ARION<br>17,910)     | 0490000 | 1988:(9)<br>1987:(10)<br>% Change |  | 0<br>0<br>0%  |  | 0<br>1<br>-100%  | 13  | 33  | 5<br>4<br>25%   |   |
| ARSHALL<br>37,517)   | 0500000 | 1987:                             | 2  | 2   | 2  | 15   | 164   | 168<br>156<br>8%  | 35<br>21<br>67%   |   |
| A                    | RSHALL  | RSHALL 0500000                    | <pre>% Change % Change RSHALL 0500000 1988: 7,517) 1987:</pre> | % Change         0%           RSHALL         0500000         1988:         1           7,517)         1987:         2 | % Change         0%         0%           RSHALL         0500000         1988:         1         3           7,517)         1987:         2         2 | % Change         0%         0%         -           RSHALL         0500000         1988:         1         3         0           7,517)         1987:         2         2         2 | % Change         0%         -         -100%           RSHALL         0500000         1988:         1         3         0         17           7,517)         1987:         2         2         15 | % Change         0%         0%        100%         8%           RSHALL         0500000         1988:         1         3         0         17         203           7,517)         1987:         2         2         15         164 | % Change       0%       -       -100%       8%       -64%         RSHALL       0500000       1988:       1       3       0       17       203       168         7,517)       1987:       2       2       15       164       156 | % Change         0%         -         -100%         8%         -64%         25%           RSHALL         0500000         1988:         1         3         0         17         203         168         35           7,517)         1987:         2         2         15         164         156         21 |

| MOBILE<br>(109,532)    | 0020000 | 1988:<br>1987:<br>% Change         | 6<br>6<br>0୫   | 14<br>23<br>-39% | 36<br>20<br>80%  | 202<br>220<br>-8% | 575<br>831<br>-31% | 995<br>1303<br>-24% | 86<br>108<br>-20% |
|------------------------|---------|------------------------------------|----------------|------------------|------------------|-------------------|--------------------|---------------------|-------------------|
| MONROE<br>(17,381)     | 0510000 | 1988:<br>1987: (9)<br>% Change     | 2<br>0<br>-    | 2<br>0<br>-      | 5<br>0           | 13<br>4<br>225%   | 41<br>21<br>95%    | 85<br>35<br>143%    | 2<br>6<br>-67%    |
| MONTGOMERY<br>(21,128) | 0030000 | 1988:<br>1987:<br>% Change         | 2<br>5<br>-60% | 6<br>3<br>100%   | 10<br>13<br>-23% | 75<br>57<br>32%   | 242<br>235<br>3%   | 339<br>320<br>6%    | 26<br>32<br>-19%  |
| MORGAN<br>(40,234)     | 0520000 | 1988:<br>1987:<br>% Change         | 2<br>1<br>100% | 2<br>1<br>100%   | 3<br>1<br>200%   | 87<br>89<br>-2%   | 186<br>188<br>-1%  | 296<br>199<br>49%   | 34<br>26<br>31%   |
| PERRY<br>(8,329)       | 0530000 | 1988:<br>1987:(11)<br>% Change     | 1<br>0<br>-    | 0<br>1<br>-100%  | 0<br>0<br>0%     | 0<br>2<br>-100%   | 18<br>27<br>-33%   | 20<br>8<br>150%     | 3<br>1<br>200%    |
| PICKENS<br>(14,564)    | 0540000 | 1988:<br>1987:<br>% Change         | 1<br>0<br>-    | 3<br>1<br>200%   | 2<br>1<br>100%   | 23<br>17<br>35%   | 61<br>41<br>49%    | 50<br>61<br>-18%    | 7<br>5<br>40%     |
| PIKE<br>(12,045)       | 0550000 | 1988:(10)<br>1987: (1)<br>% Change | 2<br>0<br>-    | 2<br>0<br>-      | 4<br>0<br>       | 21<br>0<br>-      | 62<br>0<br>-       | 51<br>0<br>-        | 7<br>0<br>-       |
| RANDOLPH<br>(14,690)   | 0560000 | 1988:<br>1987:<br>% Change         | 1<br>0<br>-    | 3<br>0<br>-      | 1<br>1<br>0%     | 41<br>12<br>242%  | 72<br>61<br>18%    | 50<br>30<br>67%     | 6<br>5<br>20%     |
| RUSSELL<br>(21,726)    | 0570000 | 1988:<br>1987:<br>% Change         | 2<br>2<br>0%   | 9<br>8<br>13%    | 6<br>2<br>200%   | 98<br>86<br>14%   | 131<br>100<br>31%  | 124<br>79<br>57%    | 20<br>16<br>25%   |
| ST. CLAIR<br>(34,383)  | 0580000 | 1988:<br>1987:<br>% Change         | 2<br>0<br>-    | 4<br>1<br>300%   | 5<br>1<br>400%   | 24<br>32<br>-25%  | 120<br>155<br>-23% | 137<br>133<br>3%    | 27<br>19<br>42%   |
| SHELBY<br>(47,332)     | 0590000 | 1988:<br>1987:<br>% Change         | 5<br>3<br>67%  | 7<br>3<br>133%   | 10<br>14<br>-29% | 4<br>1<br>300%    | 254<br>215<br>18%  | 143<br>207<br>-31%  | 29<br>17<br>71%   |
| SUMTER<br>(10,244)     | 0600000 | 1988:<br>1987:<br>% Change         | 0<br>0<br>0%   | 0<br>0<br>0%     | 0<br>1<br>-100%  | 4<br>6<br>-33%    | 44<br>47<br>-6%    | 34<br>22<br>55%     | 1<br>2<br>-50%    |

| N | TY SHERIFF'S OF        | FICES (Co | ontinued)                      |                |                 |                  |                   |                    |                    |                  |  |
|---|------------------------|-----------|--------------------------------|----------------|-----------------|------------------|-------------------|--------------------|--------------------|------------------|--|
|   | TALLADEGA<br>(35,948)  | 0610000   | 1988:(10)<br>1987:<br>% Change | 3              | 0<br>8<br>-100% | 2<br>2<br>0%     | 40<br>56<br>-29%  | 125<br>142<br>-12% | 208<br>317<br>-34% | 23<br>18<br>28%  |  |
|   | TALLAPOOSA<br>(17,903) | 0620000   | 1988:<br>1987:<br>% Change     | 1<br>3<br>-67% | 2<br>3<br>-33%  | 0<br>2<br>-100%  | 14<br>24<br>-42%  | 118<br>166<br>-29% | 66<br>94<br>-30%   | 6<br>3<br>100%   |  |
|   | TUSCALOOSA<br>(53,338) | 0630000   | 1988:<br>1987:<br>% Change     | 2<br>6<br>-67% | 1<br>1<br>0%    | 16<br>23<br>-30% | 321<br>227<br>41% | 386<br>336<br>15%  | 570<br>393<br>45%  | 77<br>70<br>10%  |  |
|   | WALKER<br>(43,933)     | 0640000   | 1988:<br>1987:<br>% Change     | 1<br>0<br>-    | 1<br>3<br>-678  | 7<br>8<br>-13%   | 5<br>10<br>-50%   | 200<br>178<br>12%  | 242<br>194<br>25%  | 32<br>40<br>-20% |  |
|   | WASHINGTON<br>(16,146) | 0650000   | 1988:<br>1987:<br>% Change     | N/A<br>N/A     |                 |                  | n/a<br>n/a        | N/A<br>N/A         | N/A<br>N/A         | N/A<br>N/A       |  |
|   | WILCOX<br>(12,151)     | 0660000   | 1988:(7)<br>1987:<br>% Change  | 1<br>2<br>-50% | 3<br>3<br>0%    | 0<br>1<br>-100%  | 29<br>37<br>-22%  | 17<br>32<br>−47%   | 17<br>36<br>-53%   | 0<br>4<br>-100%  |  |
|   | WINSTON<br>(15,896)    | 0670000   | 1988:(9)<br>1987:<br>% Change  | 0<br>0<br>0%   | 0<br>0<br>0왕    | 0<br>1<br>-100%  | 0<br>0<br>0%      | 30<br>56<br>-46%   | 36<br>73<br>-51%   | 3<br>11<br>-73%  |  |

\* \* \* \* \* \* \*

A clearance is a measure of law enforcement activity whereby enough evidence is found to charge a suspect and take him into custody (an arrest) or when a crime is solved but no formal charges are brought against a suspect (clearance by exceptional means). The clearance rate is achieved by taking the number of offenses and dividing that number into the number of clearances.

# $\frac{\text{CLEARANCES}}{\text{REPORTED OFFENSES}} = \text{CLEARANCE RATE}$

It is important to note that clearance data is reported on a monthly basis to UCR and, therefore, it is possible for an arrest made in one month to clear a crime committed in previous months or years.

\* \* \* \* \* \* \*

67 11 12 13 22 23 24 HOMI RAPE ROBB ASSLT BURG LARC MVT COUNTY SHERIFF'S OFFICES 1988: 0040000 AUTAUGA 7 10 75 0 4 68 4 CLR: 0 0 0 4 0 1 0 CLR RT: 0% 0% -0% 5% 18 0% 0050000 BALDWIN 1988: 2 8 14 114 381 494 47 CLR: 1 4 3 39 35 47 17 CLR RT: 50% 50% 218 348 98 10% 36% BARBOUR 0060000 1988: 1 2 0 45 14 30 0 1 1 CLR: 14 0 14 2 0 CLR RT: 100% 50% ----100% 318 78 ---0070000 BIBB 1988: N/A N/A N/A N/A N/A N/A N/A CLR: N/A N/A N/A N/A N/A N/A N/A CLR RT: 008000 1 BLOUNT 1988: 2 6 40 201 179 33 1 1 2 CLR: 42 37 46 4 100% CLR RT: 50% 33% 105% 18% 26% 128 BULLOCK 0090000 1988: N/A N/A N/A N/A N/A N/A N/A CLR: N/A N/A N/A N/A N/A N/A N/A CLR RT: 0100000 BUTLER 1988: 2 0 0 0 5 61 3 CLR: 2 0 0 0 1 0 1 CLR RT: 100% -----208 08 33% 6 5 CALHOUN 0110000 1988: 0 67 152 191 33 CLR: 0 8 3 43 45 45 10 CLR RT: \_ 133% 60% 64% 30% 24% 30% CHAMBERS 0120000 1988: 1 1 0 14 33 19 3 CLR: 1 1 0 12 15 5 2 100% 100% CLR RT: \_ 868 45% 268 67% CHEROKEE 0130000 2 1988: 1 3 15 144 130 21 CLR: 1 1 1 21 4 20 1 CLR RT: 50% 100% 338 278 15% 15% 58 CHILTON 0140000 1988: 0 2 4 8 164 148 30 CLR: 0 0 0 1 2 0 0 CLR RT: -08 08 138 18 08 08 2 CHOCTAW 0150000 1988: 0 1 6 56 61 8 2 CLR: 0 1 5 17 9 4

-

100% 100%

838

30%

15%

50%

CLR RT:

| CLARKE    | 0160000 | 1988:<br>CLR:<br>CLR RT: | N/A<br>N/A     | N/A<br>N/A     | N/A<br>N/A     | N/A<br>N/A      | N/A<br>N/A       |                   | N/A<br>N/A      |
|-----------|---------|--------------------------|----------------|----------------|----------------|-----------------|------------------|-------------------|-----------------|
| CLAY      | 0170000 | 1988:<br>CLR:<br>CLR RT: | N/A<br>N/A     | N/A<br>N/A     | N/A<br>N/A     | N/A<br>N/A      | N/A<br>N/A       |                   | N/A<br>N/A      |
| CLEBURNE  | 0180000 | 1988:<br>CLR:<br>CLR RT: | 0<br>0<br>-    | 2<br>0<br>0ፄ   | 1<br>0<br>0왕   | 4<br>3<br>75%   | 54<br>16<br>30%  | 44<br>6<br>14%    | 6<br>5<br>83%   |
| COFFEE    | 0190000 | 1988:<br>CLR:<br>CLR RT: | 0<br>0<br>-    | 0<br>0<br>-    | 1<br>0<br>0%   | 0<br>0<br>-     | 16<br>5<br>31%   | 20<br>7<br>35%    | 6<br>5<br>83%   |
| COLBERT   | 0200000 | 1988:<br>CLR:<br>CLR RT: | 2<br>2<br>100% | 0<br>0<br>-    | 0<br>0<br>-    | 4<br>4<br>100%  | 40<br>8<br>20%   | 54<br>4<br>78     | 4<br>2<br>50%   |
| CONECUH   | 0210000 | 1988:<br>CLR:<br>CLR RT: | N/A<br>N/A     | N/A<br>N/A     | N/A<br>N/A     | N/A<br>N/A      | N/A<br>N/A       |                   | N/A<br>N/A      |
| COOSA     | 0220000 | 1988:<br>CLR:<br>CLR RT: | 2<br>2<br>100% | 0<br>0<br>-    | 0<br>0<br>-    | 3<br>0<br>0%    | 89<br>7<br>8%    | 39<br>3<br>8%     | 12<br>1<br>8%   |
| COVINGION | 0230000 | 1988:<br>CLR:<br>CLR RT: | 0<br>0         | 0<br>0<br>-    | 0<br>0<br>     | 1<br>0<br>0욱    | 45<br>2<br>48    | 60<br>5<br>8%     | 3<br>0<br>0%    |
| CRENSHAW  | 0240000 | 1988:<br>CLR:<br>CLR RT: | 1<br>1<br>100% | 1<br>0<br>0%   | 0<br>0         | 3<br>0<br>0ፄ    | 45<br>4<br>9%    | 24<br>1<br>4%     | 3<br>0<br>0%    |
| CULLMAN   | 0250000 | 1988:<br>CLR:<br>CLR RT: | 1<br>1<br>100% | 4<br>4<br>100% | 3<br>3<br>100% | 14<br>11<br>79% | 131<br>81<br>62% | 195<br>106<br>54% | 25<br>13<br>52% |
| DALE      | 0260000 | 1988:<br>CLR:<br>CLR RT: | 0<br>0<br>-    | 1<br>1<br>100% | 3<br>1<br>33%  | 11<br>3<br>27%  | 32<br>3<br>9%    | 34<br>1<br>3%     | 4<br>0<br>0웅    |
| DALLAS    | 0270000 | 1988:<br>CLR:<br>CLR RT: | 3<br>0<br>0왕   | 1<br>0<br>0ቼ   | 7<br>0<br>0웅   | 2<br>0<br>0%    | 144<br>0<br>0%   | 109<br>1<br>1%    | 18<br>1<br>68   |

| DEKALB   | 0280000 | 1988:   | 2    | 5    | 1    | 35   | 191 | 100 | 29  |  |
|----------|---------|---------|------|------|------|------|-----|-----|-----|--|
|          |         | CLR:    | 2    | 4    | 1    | 27   | 23  | 7   | 4   |  |
|          |         | CLR RT: | 100% | 80%  | 100% | 778  | 12% | 78  | 148 |  |
| ELMORE   | 0290000 | 1988:   | 2    | 8    | 19   | 96   | 441 | 326 | 44  |  |
|          |         | CLR:    | 2    | 2    | 6    | 16   | 27  | 21  | 7   |  |
|          |         | CLR RT: | 100% | 25%  | 32%  | 17%  | 6%  | 6%  | 16% |  |
| ESCAMBIA | 0300000 | 1988:   | 0    | 2    | 3    | 16   | 49  | 80  | 10  |  |
|          |         | CLR:    | 0    | 2    | 0    | 9    | 5   | 4   | 2   |  |
|          |         | CLR RT: | -    | 100% | 0%   | 56%  | 10% | 5%  | 20% |  |
| ETOWAH   | 0310000 | 1988:   | 2    | 3    | 2    | 41   | 115 | 123 | 20  |  |
|          |         | CLR:    | 2    | 3    | 1    | 28   | 25  | 16  | 2   |  |
|          |         | CLR RT: | 100% | 100% | 50%  | 68%  | 22% | 138 | 10% |  |
| FAYETTE  | 0320000 | 1988:   | 0    | 0    | 0    | 0    | 35  | 36  | 1   |  |
|          |         | CLR:    | 0    | 0    | 0    | 0    | 9   | 10  | 0   |  |
|          |         | CLR RT: | -    | 7    | -    | -    | 26% | 28% | 08  |  |
| FRANKLIN | 0330000 | 1988:   | N/A  | N/A  | N/A  | N/A  | N/A | N/A | N/A |  |
|          |         | CLR:    | N/A  | N/A  | N/A  | N/A  | N/A | N/A | N/A |  |
|          |         | CLR RT: |      |      |      |      |     |     |     |  |
| GENEVA   | 0340000 | 1988:   | 1    | 2    | 0    | 13   | 56  | 50  | 8   |  |
|          |         | CLR:    | 1    | 1    | 0    | 3    | 4   | 0   | 1   |  |
|          |         | CLR RT: | 100% | 50%  | -    | 23%  | 78  | 0%  | 13% |  |
| GREENE   | 0350000 | 1988:   | 0    | 1    | 7    | 45   | 76  | 70  | 5   |  |
|          |         | CLR:    | 0    | 1    | 2    | 14   | 2   | 4   | 0   |  |
|          |         | CLR RT: | -    | 100% | 29%  | 31%  | 38  | 6%  | 08  |  |
| HALE     | 0360000 | 1988:   | 0    | 0    | 0    | 1    | 32  | 1.9 | 1   |  |
|          |         | CLR:    | 0    | 0    | 0    | 1    | 4   | 1   | 0   |  |
|          |         | CLR RT: | -    |      | -    | 100% | 138 | 5%  | 08  |  |
| HENRY    | 0370000 | 1988:   | 0    | 0    | 1    | 1    | 29  | 28  | 3   |  |
|          |         | CLR:    | 0    | 0    | 0    | 0    | 3   | 1   | 2   |  |
|          |         | CLR RT: | -    | -    | 08   | 0%   | 10% | 48  | 67% |  |
| HOUSTON  | 0380000 | 1988:   |      | 3    | 4    | 55   |     |     | 19  |  |
|          |         | CLR:    |      | 3    | 1    |      |     |     | 5   |  |
|          |         | CLR RT: | -    | 100% | 25%  | 65%  | 17% | 278 | 26% |  |
| JACKSON  | 0390000 |         | 6    | 6    | 3    | 48   | 163 | 132 | 41  |  |
|          |         | CLR:    |      | 7    | 0    |      |     | 14  | 3   |  |
|          |         | CLR RT: | 1008 | 117% | 0%   | 35%  | 138 | 118 | 78  |  |

| COUNTY | SHERIFF'S | OFFICES | (Continued) |
|--------|-----------|---------|-------------|

| JEFFERSON  | 0010000 | 1988:<br>CLR:<br>CLR RT: | 13<br>15<br>115% | 48<br>43<br>90% | 127<br>70<br>55% | 943<br>506<br>54% | 1968<br>366<br>19% | 2816<br>695<br>25% | 489<br>130<br>27% |
|------------|---------|--------------------------|------------------|-----------------|------------------|-------------------|--------------------|--------------------|-------------------|
| LAMAR      | 0400000 | 1988:<br>CLR:<br>CLR RT: | N/A<br>N/A       | N/A<br>N/A      | N/A<br>N/A       | N/A<br>N/A        | N/A<br>N/A         | N/A<br>N/A         | N/A<br>N/A        |
| LAUDERDALE | 0410000 | 1988:<br>CLR:<br>CLR RT: | 0<br>0<br>-      | 0<br>1<br>0     | 2<br>1<br>50%    | 15<br>5<br>33%    | 247<br>21<br>9%    | 221<br>28<br>13%   | 39<br>11<br>28%   |
| LAWRENCE   | 0420000 | 1988:<br>CLR:<br>CLR RT: | 0<br>0<br>-      | 4<br>3<br>75%   | 0<br>0<br>0      | 43<br>8<br>19%    | 68<br>17<br>25%    | 64<br>11<br>17%    | 11<br>2<br>18%    |
| LEE        | 0430000 | 1988:<br>CLR:<br>CLR RT: | 2<br>1<br>50%    | 3<br>3<br>100%  | 5<br>3<br>60%    | 43<br>48<br>112%  | 280<br>94<br>34%   | 220<br>69<br>31%   | 16<br>9<br>56%    |
| LIMESTONE  | 0440000 | 1988:<br>CLR:<br>CLR RT: | 1<br>1<br>100%   | 0<br>0<br>-     | 3<br>3<br>100%   | 31<br>31<br>100%  | 97<br>61<br>63%    | 96<br>88<br>92%    | 20<br>23<br>115%  |
| LOWNDES    | 0450000 | 1988:<br>CLR:<br>CLR RT: | 3<br>1<br>33%    | 1<br>1<br>100%  | 3<br>0<br>0왕     | 6<br>0<br>0%      | 82<br>1<br>1%      | 78<br>0<br>0%      | 3<br>0<br>0%      |
| MACON      | 0460000 | 1988:<br>CLR:<br>CLR RT: | 2<br>0<br>0왕     | 2<br>1<br>50%   | 8<br>1<br>13%    | 48<br>11<br>23%   | 150<br>9<br>6%     | 81<br>5<br>6%      | 11<br>1<br>9%     |
| MADISON    | 0470000 | 1988:<br>CLR:<br>CLR RT: | 4<br>4<br>100%   | 5<br>6<br>120%  | 6<br>5<br>83%    | 59<br>53<br>90%   | 176<br>51<br>29%   | 282<br>92<br>33%   | 28<br>17<br>61%   |
| MARENGO    | 0480000 | 1988:<br>CLR:<br>CLR RT: | 2<br>1<br>50%    | 2<br>1<br>50%   | 1<br>1<br>100%   | 12<br>3<br>25%    | 51<br>6<br>12%     | 34<br>1<br>3%      | 6<br>2<br>33%     |
| MARION     | 0490000 | 1988:<br>CLR:<br>CLR RT: | 0                |                 | 1<br>0<br>0%     |                   | 1                  | 12<br>1<br>8%      | 5<br>0<br>0%      |
| MARSHALL   | 0500000 | 1988:<br>CLR:<br>CLR RT: | 1<br>1<br>100%   | 3<br>3<br>100%  | 0<br>0<br>-      | 17<br>14<br>82%   | 203<br>82<br>40%   | 168<br>38<br>23%   | 35<br>11<br>31%   |

| MOBILE     | 0020000 | 1988:           | 6         | 14       | 36        | 202        | 575       | 995        | 8  |
|------------|---------|-----------------|-----------|----------|-----------|------------|-----------|------------|----|
|            |         | CLR:<br>CLR RT: | 6<br>100% | 7<br>50ቄ | 6<br>17%  | 187<br>93% | 74<br>13% | 196<br>20% | 5  |
| MONROE     | 0510000 | 1988:           | 2         | 2        | 5         | 13         | 41        | 85         |    |
|            |         | CLR:<br>CLR RT: | 1<br>50%  | 1<br>50% | 5<br>100% | 7<br>54%   | 10<br>24% | 19<br>22%  | 5  |
| KONTROUTEN | 0020000 |                 |           |          |           |            |           |            |    |
| MONTGOMERY | 0030000 | 1988:<br>CLR:   | 2<br>2    | 6<br>4   | 10        | 75         | 242       | 339        | 2  |
|            |         | CLR RT:         | 100%      | 4<br>678 | 5<br>50%  | 21<br>28%  | 25<br>10% | 18<br>5%   | 10 |
| MORGAN     | 0520000 | 1988:           | 2         | 2        | 3         | 87         | 186       | 296        | 3  |
|            |         | CLR:            | 3         | 2        | 2         | 86         | 54        | 83         | 1  |
|            |         | CLR RT:         | 150%      | 100%     | 67%       | 99%        | 29%       | 28%        | 4  |
| PERRY      | 0530000 | 1988:           | 1         | 0        | 0         | 0          | 18        | 20         |    |
|            |         | CLR:            | 2         | 0        | 0         | 0          | 0         | 1          |    |
|            |         | CLR RT:         | 200%      | -        | -         | -          | 5%        | 08         |    |
| PICKENS    | 0540000 | 1988:           | 1         | 3        | 2         | 23         | 61        | 50         |    |
|            |         | CLR:            | 1         | 3        | 0         | 10         | 17        | 3          |    |
|            |         | CLR RT:         | 100%      | 100%     | 08        | 43%        | 28%       | 68         | 3  |
| PIKE       | 0550000 | 1988:           | 2         | 2        | 4         | 21         | 62        | 51         |    |
|            |         | CLR:            | 3         | 3        | 2         | 20         | 32        | 12         |    |
|            |         | CLR RT:         | 150%      | 150%     | 50%       | 95%        | 52%       | 24%        | 4  |
| RANDOLPH   | 0560000 | 1988:           | 1         | 3        | 1         | 41         | 72        | 50         |    |
|            |         | CLR:            | 0         | 0        | 0         | 5          | 0         | 2          |    |
|            |         | CLR RT:         | 0%        | 0%       | 08        | 12%        | 08        | 48         | ]  |
| RUSSELL    | 0570000 | 1988:           | 2         | 9        | 6         | 98         | 131       | 124        | 2  |
|            |         | CLR:            | 2         | 7        | 6         | 97         | 39        | 67         | 2  |
|            |         | CLR RT:         | 100%      | 788      | 100%      | 99%        | 308       | 548        | 11 |
| ST. CLAIR  | 0580000 | 1988:           | 2         | 4        | 5         | 24         | 120       | 137        | 2  |
|            |         | CLR:            | 1         | 1        | 0         | 7          | 16        | 18         |    |
|            |         | CLR RT:         | 50%       | 25%      | 08        | 29%        | 13%       | 13%        | ]  |
| SHELBY     | 0590000 | 1988:           | 5         | 7        | 10        | 4          | 254       | 143        | 2  |
|            |         | CLR:<br>CLR RT: | 4<br>80ቄ  | 3<br>43% | 7<br>70ዓ  | 1<br>25%   | 83<br>33% | 34<br>24%  | 1  |
|            |         |                 |           |          |           |            |           |            |    |
| SUMTER     | 0600000 | 1988:           | 0         | 0        | 0         | 4          | 44        | 34         |    |
|            |         | CLR:            | 0         | 0        | 0         | 2          | 4         | 2          |    |
|            |         | CLR RT:         | -         | -        |           | 50%        | 98        | 68         |    |

| COUNTY | SHERIFF'S | OFFICES | (Continued) |
|--------|-----------|---------|-------------|

| TALLADEGA  | 0610000 | 1988:   | 0    | 0      | 2    | 40   | 125 | 208 | 23  |  |
|------------|---------|---------|------|--------|------|------|-----|-----|-----|--|
|            |         | CLR:    | 0    | 0      | 4    | 26   | 37  | 48  | 8   |  |
|            |         | CLR RT: | -    | -      | 200% | 65%  | 30% | 23% | 35% |  |
| TALLAPOOSA | 0620000 | 1988:   | 1    | 2      | 0    | 14   | 118 | 66  | 6   |  |
|            |         | CLR:    | 1    | 1      | 0    | 13   | 34  | 14  | 0   |  |
|            |         | CLR RT: | 100% | 50%    | -    | 938  | 29% | 21% | 08  |  |
| TUSCALOOSA | 0630000 | 1988:   | 2    | 1      | 16   | 321  | 386 | 570 | 77  |  |
|            |         | CLR:    | 1    | 1      | 9    | 151  | 83  | 119 | 22  |  |
|            |         | CLR RT: | 50%  | 100%   | 56%  | 478  | 22% | 21% | 29% |  |
| WALKER     | 0640000 | 1988:   | 1    | 1      | 7    | 5    | 200 | 242 | 32  |  |
|            |         | CLR:    | 1    | 0      | 0    | 0    | 0   | 2   | 0   |  |
|            |         | CLR RT: | 100% | 0%     | 0%   | 08   | 0୫  | 18  | 0%  |  |
| WASHINGTON | 0650000 | 1988:   | N/A  | N/A    | N/A  | N/A  | N/A | N/A | N/A |  |
|            |         | CLR:    | N/A  | N/A    | N/A  | N/A  | N/A | N/A | N/A |  |
|            |         | CLR RT: |      |        |      |      |     |     |     |  |
| WILCOX     | 0660000 | 1988:   | 1    | 3<br>3 | 0    | 29   | 17  | 17  | 0   |  |
|            |         | CLR:    | 1    | 3      | 0    | 29   | 4   | 10  | 0   |  |
|            |         | CLR RT: | 100% | 100%   | -    | 100% | 24% | 59% | -   |  |
| WINSTON    | 0670000 | 1988:   | 0    | 0      | 0    | 0    | 30  | 36  | 3   |  |
|            |         | CLR:    | 0    | 0      | 0    | 0    | 0   | 0   | 0   |  |
|            |         | CLR RT: | -    | -      | -    | -    | 08  | 0%  | 08  |  |
|            |         |         |      |        |      |      |     |     |     |  |

# METROPOLITAN STATISTICAL AREAS

Metropolitan Statistical Areas (MSA) are comprised of a county or contiguous counties containing a central city of 50,000 residents or more. MSA's take their name from the central city.

Alabama has nine MSA's made up of eighteen counties. They cover a total of 14,437 square miles and contain 62% of Alabama's population with an average of 177.9 people per square mile. Alabama's MSA's include:

Anniston - Calhoun County

Birmingham - Blount, Jefferson, St. Clair, Shelby, and Walker Counties

Dothan - Dale and Houston Counties

Florence - Colbert and Lauderdale Counties

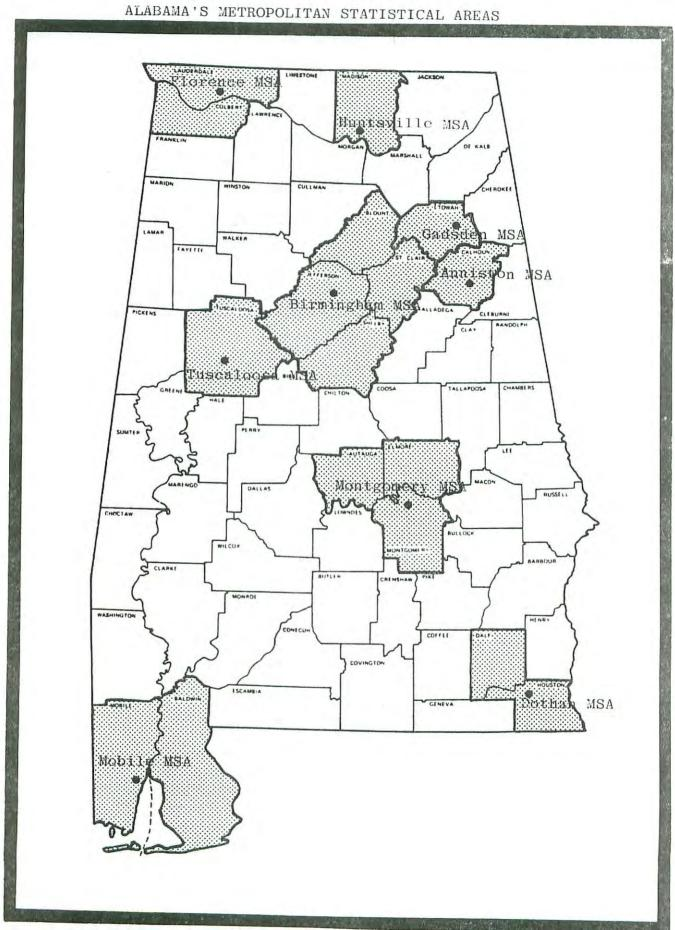
Gadsden - Etowah County

Huntsville - Madison County

Mobile - Baldwin and Mobile Counties

Montgomery - Autauga, Elmore, and Montgomery Counties

Tuscaloosa - Tuscaloosa County



The nine MSA's combined, account for 78% of the state's total Part I Index Crime. The following table gives a breakdown of the individual MSA's compared to the total MSA crime and the state's total index crime.

1

#### MSA

## REPORTED CRIME

|            | Described          | ° ~£               | 0                      |
|------------|--------------------|--------------------|------------------------|
| MSA        | Reported<br>Part I | % of<br>MSA Part I | % of<br>State's Part I |
|            | Offenses           |                    |                        |
| Anniston   | 5,529              | 4%                 | 3%                     |
| Birmingham | 49,234             | 36%                | 28%                    |
| Dothan     | 6,976              | 5%                 | 48                     |
| Florence   | 4,213              | 38                 | 28                     |
| Gadsden    | 2,924              | 28                 | 28                     |
| Huntsville | 14,975             | 118                | 98                     |
| Mobile     | 32,536             | 24%                | 18%                    |
| Montgomery | 14,348             | 10%                | 8%                     |
| Tuscaloosa | 7,058              | 5%                 | 4%                     |
| TOTAL      | 137,793            | 100%               | 78%                    |

#### ANNISTON MSA CRIME TRENDS 1984-1988

| OFFENSES | YEAR | NUMBER OF<br>OFFENSES | PERCENT<br>CHANGE | RATE/100,000<br>POPULATION | PERCEN<br>CHANGE |
|----------|------|-----------------------|-------------------|----------------------------|------------------|
| TOTAL    | 1984 | 5071                  | +4%               | 4234.3                     | +4%              |
|          | 1985 | 5413                  | +7%               | 4519.8                     | +7%              |
|          | 1986 | 5856                  | +8%               | 4585.2                     | +1%              |
|          | 1987 | 5354                  | -9%               | 4292.2                     | -6%              |
|          | 1988 | 5529                  | +3%               | 4432.5                     | +3%              |
| PROPERTY | 1984 | 4300                  | +4%               | 3590.5                     | +4%              |
|          | 1985 | 4537                  | +6%               | 3788.4                     | +6%              |
|          | 1986 | 4702                  | +4%               | 3681.7                     | -3%              |
|          | 1987 | 4371                  | -7%               | 3504.1                     | -5%              |
|          | 1988 | 4641                  | +6%               | 3720.6                     | +6%              |
| VIOLENT  | 1984 | 771                   | +2%               | 643.8                      | +2%              |
|          | 1985 | 876                   | +14%              | 731.5                      | +14%             |
|          | 1986 | 1154                  | +32%              | 903.6                      | +24%             |
|          | 1987 | 983                   | -1%               | 788.1                      | -13%             |
|          | 1988 | 888                   | -10%              | 711.9                      | -10%             |
| HOMICIDE | 1984 | 9                     | +29%              | 7.5                        | +29%             |
|          | 1985 | 10                    | +11%              | 8.3                        | +11%             |
|          | 1986 | 16                    | +60%              | 12.5                       | +51%             |
|          | 1987 | 14                    | -13%              | 11.2                       | -10%             |
|          | 1988 | 9                     | -36%              | 7.2                        | -36%             |
| RAPE *   | 1984 | 25                    | +9%               | 40.1                       | +9%              |
|          | 1985 | 35                    | +40%              | 56.2                       | +40%             |
|          | 1986 | 42                    | +20%              | 63.2                       | +12%             |
|          | 1987 | 29                    | -31%              | 44.7                       | -29%             |
|          | 1988 | 41                    | +41%              | 63.2                       | +41%             |
| ROBBERY  | 1984 | 106                   | -19%              | 88.5                       | -19%             |
|          | 1985 | 93                    | -12%              | 77.7                       | -12%             |
|          | 1986 | 110                   | +18%              | 86.1                       | +11%             |
|          | 1987 | 146                   | +33%              | 117.0                      | +36%             |
|          | 1988 | 138                   | -5%               | 110.6                      | -5%              |
| ASSAULT  | 1984 | 631                   | +6%               | 526.9                      | +6%              |
|          | 1985 | 738                   | +17%              | 616.2                      | +17%             |
|          | 1986 | 986                   | +34%              | 772.0                      | +25%             |
|          | 1987 | 794                   | -19%              | 636.5                      | -18%             |
|          | 1988 | 700                   | -12%              | 561.2                      | -12%             |
| BURGLARY | 1984 | 1197                  | -3%               | 999.5                      | -3%              |
|          | 1985 | 1318                  | +10%              | 1100.5                     | +10%             |
|          | 1986 | 1364                  | +3%               | 1068.0                     | -3%              |
|          | 1987 | 1250                  | -8%               | 1002.1                     | -6%              |
|          | 1988 | 1305                  | +4%               | 1046.2                     | +4%              |
| LARCENY  | 1984 | 2874                  | +8%               | 2399.8                     | +8%              |
|          | 1985 | 3001                  | +4%               | 2505.8                     | +4%              |
|          | 1986 | 3102                  | +3%               | 2428.9                     | -3%              |
|          | 1987 | 2914                  | -6%               | 2336.1                     | -4%              |
|          | 1988 | 3055                  | +5%               | 2449.1                     | +5%              |
| MVT      | 1984 | 229                   | 0%                | 191.2                      | 0%               |
|          | 1985 | 218                   | 5%                | 182.0                      | 5%               |
|          | 1986 | 236                   | +8%               | 184.8                      | +2%              |
|          | 1987 | 207                   | -12%              | 165.9                      | -10%             |
|          | 1988 | 281                   | +36%              | 225.3                      | +36%             |

#### BIRMINGHAM MSA CRIME TRENDS 1984-1988

| OFFENSES | YEAR                                 | NUMBER OF<br>OFFENSES                     | PERCENT<br>CHANGE          | RATE/100,000<br>POPULATION                     | PERCENI                        |
|----------|--------------------------------------|---|----------------------------|--|--------------------------------|
| TOTAL    | 1984                                 | 44920                                     | +1%                        | 5081.8   | +1%                            |
|          | 1985                                 | 47398                                     | +6%                        | 5362.1   | +6%                            |
|          | 1986                                 | 49105                                     | +4%                        | 5488.3   | +2%                            |
|          | 1987                                 | 49768                                     | +1%                        | 5569.2   | +1%                            |
|          | 1988                                 | 49234                                     | -1%                        | 5363.8   | -4%                            |
| PROPERTY | 1984                                 | 40000                                     | +1%                        | 4525.2   | +1%                            |
|          | 1985                                 | 41690                                     | +4%                        | 4716.4   | +4%                            |
|          | 1986                                 | 42654                                     | +2%                        | 4767.3   | +1%                            |
|          | 1987                                 | 43367                                     | +2%                        | 4852.9   | +2%                            |
|          | 1988                                 | 42984                                     | -1%                        | 4682.9   | -4%                            |
| VIOLENT  | 1984                                 | 4920                                      | +5%                        | 556.6  | +5%                            |
|          | 1985                                 | 5708                                      | +16%                       | 645.7  | +16%                           |
|          | 1986                                 | 6451                                      | +13%                       | 721.0  | +12%                           |
|          | 1987                                 | 6401                                      | -1%                        | 716.3  | -1%                            |
|          | 1988                                 | 6250                                      | -2%                        | 680.9  | -5%                            |
| HOMICIDE | 1984<br>1985<br>1986<br>1987<br>1988 | 90<br>144<br>128<br>128<br>136            | -9%<br>+60%<br>-11%<br>+6% | 10.2<br>16.3<br>14.3<br>14.3<br>14.8           | -98<br>+608<br>-128<br>+48     |
| RAPE *   | 1984                                 | 325                                       | -2%                        | 70.7   | -2%                            |
|          | 1985                                 | 380                                       | +17%                       | 82.7   | +17%                           |
|          | 1986                                 | 434                                       | +14%                       | 93.3   | +13%                           |
|          | 1987                                 | 428                                       | -1%                        | 92.1   | -1%                            |
|          | 1988                                 | 379                                       | -11%                       | 79.4   | -14%                           |
| ROBBERY  | 1984                                 | 1574                                      | -2%                        | 178.1  | -2%                            |
|          | 1985                                 | 1903                                      | +21%                       | 215.3  | +21%                           |
|          | 1986                                 | 2106                                      | +11%                       | 235.4  | +9%                            |
|          | 1987                                 | 2166                                      | +3%                        | 242.4  | +3%                            |
|          | 1988                                 | 1877                                      | -13%                       | 204.5  | -16%                           |
| ASSAULT  | 1984                                 | 2931                                      | +10%                       | 331.6  | +10%                           |
|          | 1985                                 | 3281                                      | +12%                       | 371.2  | +12%                           |
|          | 1986                                 | 3783                                      | +15%                       | 422.8  | +14%                           |
|          | 1987                                 | 3679                                      | -3%                        | 411.7  | -3%                            |
|          | 1988                                 | 3858                                      | +5%                        | 420.3  | +2%                            |
| EURGLARY | 1984                                 | 10998                                     | -6%                        | 1244.2   | -6%                            |
|          | 1985                                 | 12049                                     | +10%                       | 1363.1   | +10%                           |
|          | 1986                                 | 13265                                     | +10%                       | 1482.6   | +9%                            |
|          | 1987                                 | 13052                                     | -2%                        | 1460.6   | -1%                            |
|          | 1988                                 | 12586                                     | -4%                        | 1371.2   | -6%                            |
| LARCENY  | 1984<br>1985<br>1986<br>1987<br>1988 | 24352<br>24326<br>24287<br>25399<br>25704 | +3%<br>0%<br>+5%<br>+1%    | 2754.9<br>2752.0<br>2714.5<br>2842.2<br>2800.3 | +3%<br>0%<br>-1%<br>+5%<br>-1% |
| MVT      | 1984                                 | 4650                                      | +8%                        | 526.1  | +8%                            |
|          | 1985                                 | 5315                                      | +14%                       | 601.3  | +14%                           |
|          | 1986                                 | 5102                                      | -4%                        | 570.2  | -5%                            |
|          | 1987                                 | 4916                                      | -4%                        | 550.1  | -4%                            |
|          | 1988                                 | 4694                                      | -5%                        | 511.4  | -7%                            |

#### DOTHAN MSA CRIME TRENDS 1984-1988

| OFFENSES | YEAR | NUMBER OF<br>OFFENSES | PERCENT<br>CHANGE | RATE/100,000<br>POPULATION | PERCENT<br>CHANGE |
|----------|------|-----------------------|-------------------|----------------------------|-------------------|
| TOTAL    | 1984 | 4687                  | -38               | 3827.6                     | -3%               |
|          | 1985 | 5001                  | +78               | 4084.0                     | +7%               |
|          | 1986 | 5709                  | +148              | 4611.4                     | +13%              |
|          | 1987 | 5812                  | +28               | 4549.2                     | -1%               |
|          | 1988 | 6976                  | +208              | 5329.9                     | +17%              |
| PROPERTY | 1984 | 4110                  | -2%               | 3356.4                     | -2%               |
|          | 1985 | 4393                  | +7%               | 3587.5                     | +7%               |
|          | 1986 | 4978                  | +13%              | 4021.0                     | +12%              |
|          | 1987 | 5247                  | +5%               | 4106.9                     | +2%               |
|          | 1988 | 6167                  | +18%              | 4711.8                     | +15%              |
| VIOLENT  | 1984 | 577                   | -9%               | 471.2                      | -9%               |
|          | 1985 | 608                   | +5%               | 496.5                      | +5%               |
|          | 1986 | 731                   | +20%              | 590.5                      | +19%              |
|          | 1987 | 565                   | -23%              | 442.2                      | -25%              |
|          | 1988 | 809                   | +43%              | 618.1                      | +40%              |
| HOMICIDE | 1984 | 10                    | +43%              | 8.2                        | +44%              |
|          | 1985 | 11                    | +10%              | 9.0                        | +10%              |
|          | 1986 | 6                     | -45%              | 4.8                        | -47%              |
|          | 1987 | 11                    | +83%              | 8.6                        | +79%              |
|          | 1988 | 6                     | -45%              | 4.6                        | -47%              |
| RAPE *   | 1984 | 23                    | -45%              | 36.1                       | -45%              |
|          | 1985 | 21                    | -9%               | 33.0                       | -9%               |
|          | 1986 | 41                    | +95%              | 63.7                       | +93%              |
|          | 1987 | 24                    | -41%              | 36.1                       | -43%              |
|          | 1988 | 27                    | +13%              | 39.7                       | +10%              |
| ROBBERY  | 1984 | 64                    | -21%              | 52.3                       | -21%              |
|          | 1985 | 87                    | +36%              | 71.0                       | +36%              |
|          | 1986 | 91                    | +5%               | 73.5                       | +4%               |
|          | 1987 | 60                    | -34%              | 47.0                       | -36%              |
|          | 1988 | 96                    | +60%              | 73.3                       | +56%              |
| ASSAULT  | 1984 | 480                   | -4%               | 392.0                      | -4%               |
|          | 1985 | 489                   | +2%               | 399.3                      | +2%               |
|          | 1986 | 593                   | +21%              | 479.0                      | +20%              |
|          | 1987 | 470                   | -21%              | 367.9                      | -23%              |
|          | 1988 | 680                   | +45%              | 519.5                      | +41%              |
| BURGLARY | 1984 | 1227                  | -6%               | 1002.0                     | -6%               |
|          | 1985 | 1086                  | -11%              | 886.9                      | -11%              |
|          | 1986 | 1168                  | +8%               | 943.4                      | +6%               |
|          | 1987 | 1277                  | +9%               | 999.5                      | +6%               |
|          | 1988 | 1512                  | +18%              | 1155.2                     | +16%              |
| LARCENY  | 1984 | 2762                  | 0%                | 2255.6                     | 0%                |
|          | 1985 | 3162                  | +14%              | 2582.2                     | +14%              |
|          | 1986 | 3621                  | +15%              | 2924.9                     | +13%              |
|          | 1987 | 3813                  | +5%               | 2984.5                     | +2%               |
|          | 1988 | 4467                  | +17%              | 3412.9                     | +14%              |
| MVT      | 1984 | 121                   | -4%               | 98.8                       | -4%               |
|          | 1985 | 145                   | +20%              | 118.4                      | +20%              |
|          | 1986 | 189                   | +30%              | 152.7                      | +29%              |
|          | 1987 | 157                   | -17%              | 122.9                      | -20%              |
|          | 1988 | 188                   | +20%              | 143.6                      | +17%              |

#### FLORENCE MSA CRIME TRENDS 1984-1988

| OFFENSES | YEAR                                 | NUMBER OF<br>OFFENSES  | PERCENT<br>CHANGE            | RATE/100,000<br>POPULATION      | PERCENT                      |
|----------|--------------------------------------|------------------------|------------------------------|---------------------------------|------------------------------|
| TOTAL    | 1984                                 | 4223                   | 8%                           | 3126.6                          | -8%                          |
|          | 1985                                 | 4156                   | 2%                           | 3077.0                          | -2%                          |
|          | 1986                                 | 3748                   | -10%                         | 2719.6                          | -12%                         |
|          | 1987                                 | 4429                   | +18%                         | 3214.4                          | +18%                         |
|          | 1988                                 | 4213                   | -5%                          | 3036.5                          | -6%                          |
| PROPERTY | 1984                                 | 4009                   | -9%                          | 2968.2                          | -9%                          |
|          | 1985                                 | 3903                   | -3%                          | 2889.7                          | -3%                          |
|          | 1986                                 | 3481                   | -11%                         | 2525.8                          | -13%                         |
|          | 1987                                 | 4131                   | +19%                         | 2998.1                          | +19%                         |
|          | 1988                                 | 3898                   | -6%                          | 2809.5                          | -6%                          |
| VIOLENT  | 1984                                 | 214                    | +118                         | 158.4                           | +11%                         |
|          | 1985                                 | 253                    | +188                         | 187.3                           | +18%                         |
|          | 1986                                 | 267                    | +68                          | 193.7                           | +3%                          |
|          | 1987                                 | 298                    | +128                         | 216.3                           | +12%                         |
|          | 1988                                 | 315                    | +68                          | 227.0                           | +5%                          |
| HOMICIDE | 1984<br>1985<br>1986<br>1987<br>1988 | 11<br>6<br>6<br>8<br>5 | +38%<br>-45%<br>+33%<br>-38% | 8.1<br>4.4<br>4.4<br>5.8<br>3.6 | +37%<br>-46%<br>+32%<br>-38% |
| RAPE *   | 1984                                 | 18                     | +64%                         | 25.6                            | +63%                         |
|          | 1985                                 | 5                      | -72%                         | 7.1                             | -72%                         |
|          | 1986                                 | 12                     | +140%                        | 16.7                            | +135%                        |
|          | 1987                                 | 18                     | +50%                         | 25.1                            | +50%                         |
|          | 1988                                 | 13                     | -28%                         | 18.0                            | -28%                         |
| ROBBERY  | 1984                                 | 62                     | +68%                         | 45.9                            | +68%                         |
|          | 1985                                 | 50                     | -19%                         | 37.0                            | -19%                         |
|          | 1986                                 | 49                     | -2%                          | 35.6                            | -4%                          |
|          | 1987                                 | 46                     | -6%                          | 33.4                            | -6%                          |
|          | 1988                                 | 54                     | +17%                         | 38.9                            | +17%                         |
| ASSAULT  | 1984                                 | 123                    | -10%                         | 91.1                            | -10%                         |
|          | 1985                                 | 192                    | +56%                         | 142.2                           | +56%                         |
|          | 1986                                 | 200                    | +4%                          | 145.1                           | +2%                          |
|          | 1987                                 | 226                    | +13%                         | 164.0                           | +13%                         |
|          | 1988                                 | 243                    | +8%                          | 175.1                           | +7%                          |
| BURGLARY | 1984                                 | 1200                   | +6%                          | 888.5                           | +6%                          |
|          | 1985                                 | 1012                   | -16%                         | 749.3                           | -16%                         |
|          | 1986                                 | 912                    | -10%                         | 661.8                           | -12%                         |
|          | 1987                                 | 1021                   | +12%                         | 741.0                           | +12%                         |
|          | 1988                                 | 924                    | -10%                         | 666.0                           | -10%                         |
| LARCENY  | 1984                                 | 2619                   | -15%                         | 1939.1                          | -15%                         |
|          | 1985                                 | 2669                   | +2%                          | 1976.1                          | +2%                          |
|          | 1986                                 | 2368                   | -11%                         | 1718.2                          | -13%                         |
|          | 1987                                 | 2820                   | +19%                         | 2046.7                          | +19%                         |
|          | 1988                                 | 2719                   | -4%                          | 1959.7                          | -4%                          |
| MVT      | 1984                                 | 190                    | -10%                         | 140.7                           | -10%                         |
|          | 1985                                 | 222                    | +17%                         | 164.4                           | +17%                         |
|          | 1986                                 | 201                    | -9%                          | 145.8                           | -11%                         |
|          | 1987                                 | 290                    | +44%                         | 210.5                           | +44%                         |
|          | 1988                                 | 255                    | -12%                         | 183.8                           | -13%                         |

#### GADSDEN MSA CRIME TRENDS 1984-1988

| OFFENSES | YEAR                                 | NUMBER OF<br>OFFENSES                | PERCENT<br>CHANGE          | RATE/100,000<br>POPULATION                     | PERCEN.<br>CHANGE                  |
|----------|--------------------------------------|--------------------------------------|----------------------------|--|------------------------------------|
| TOTAL    | 1984                                 | 4305                                 | +3%                        | 4177.3   | +3%                                |
|          | 1985                                 | 3529                                 | -18%                       | 3424.3   | -18%                               |
|          | 1986                                 | 3656                                 | +4%                        | 3488.7   | +2%                                |
|          | 1987                                 | 3886                                 | +6%                        | 3786.7   | +9%                                |
|          | 1988                                 | 3424                                 | -12%                       | 3321.9   | -12%                               |
| PROPERTY | 1984<br>1985<br>1986<br>1987<br>1988 | 3866<br>3075<br>3077<br>3338<br>2924 | +2%<br>-20%<br>+8%<br>-12% | 3751.3<br>2983.8<br>2936.2<br>3252.7<br>2836.8 | +2%<br>-20%<br>-2%<br>+11%<br>-13% |
| VIOLENT  | 1984                                 | 439                                  | +12%                       | 426.0  | +12%                               |
|          | 1985                                 | 454                                  | +3%                        | 440.5  | +3%                                |
|          | 1986                                 | 579                                  | +28%                       | 552.5  | +25%                               |
|          | 1987                                 | 548                                  | -5%                        | 534.0  | -3%                                |
|          | 1988                                 | 500                                  | -9%                        | 485.1  | -9%                                |
| HOMICIDE | 1984<br>1985<br>1986<br>1987<br>1988 | 17<br>9<br>9<br>9<br>9               | +55%<br>−47%               | 16.5<br>8.7<br>8.6<br>8.8<br>8.7               | +54%<br>-47%<br>-1%<br>+2%<br>-1%  |
| RAPE *   | 1984                                 | 15                                   | -29%                       | 28.0   | -29%                               |
|          | 1985                                 | 24                                   | +60%                       | 44.8   | +60%                               |
|          | 1986                                 | 25                                   | +4%                        | 45.9   | +2%                                |
|          | 1987                                 | 29                                   | +16%                       | 54.3   | +18%                               |
|          | 1988                                 | 41                                   | +41%                       | 76.5   | +41%                               |
| ROBBERY  | 1984                                 | 91                                   | +28%                       | 88.3   | +28%                               |
|          | 1985                                 | 47                                   | -48%                       | 45.6   | -48%                               |
|          | 1986                                 | 75                                   | +60%                       | 71.6   | +57%                               |
|          | 1987                                 | 68                                   | -9%                        | 66.3   | -7%                                |
|          | 1988                                 | 55                                   | -19%                       | 53.4   | -20%                               |
| ASSAULT  | 1984                                 | 316                                  | +9%                        | 306.6  | +9%                                |
|          | 1985                                 | 374                                  | +18%                       | 362.9  | +18%                               |
|          | 1986                                 | 470                                  | +26%                       | 448.5  | +24%                               |
|          | 1987                                 | 442                                  | -6%                        | 430.7  | -4%                                |
|          | 1988                                 | 395                                  | -11%                       | 383.2  | -11%                               |
| BURGLARY | 1984                                 | 1045                                 | +6%                        | 1014.0   | +6%                                |
|          | 1985                                 | 781                                  | -25%                       | 757.8  | -25%                               |
|          | 1986                                 | 772                                  | -1%                        | 736.7  | -3%                                |
|          | 1987                                 | 864                                  | +12%                       | 841.9  | +14%                               |
|          | 1988                                 | 741                                  | -14%                       | 718.9  | -15%                               |
| LARCENY  | 1984<br>1985<br>1986<br>1987<br>1988 | 2598<br>2108<br>2092<br>2249<br>1966 | 0%<br>-19%<br>+8%<br>-13%  | 2520.9<br>2045.5<br>1996.3<br>2191.5<br>1907.3 | 0%<br>-19%<br>-2%<br>+10%<br>-13%  |
| MVT      | 1984                                 | 223                                  | +12%                       | 216.4  | +12%                               |
|          | 1985                                 | 186                                  | -17%                       | 180.5  | -17%                               |
|          | 1986                                 | 213                                  | +15%                       | 203.3  | +13%                               |
|          | 1987                                 | 225                                  | +6%                        | 219.3  | +8%                                |
|          | 1988                                 | 217                                  | -4%                        | 210.5  | -4%                                |

#### HUNTSVILLE MSA CRIME TRENDS 1984-1988

| OFFENSES | YEAR                                 | NUMBER OF<br>OFFENSES                     | PERCENT<br>CHANGE                   | RATE/100,000<br>POPULATION                     | PERCENT                            |
|----------|--------------------------------------|---|-------------------------------------|--|------------------------------------|
| TOTAL    | 1984<br>1985<br>1986<br>1987<br>1988 | 12262<br>11692<br>12737<br>13791<br>14975 | +1%<br>-5%<br>+9%<br>+8%<br>+9%     | 6225.4<br>5936.0<br>5970.7<br>5856.8<br>6359.6 | +1%<br>-5%<br>+1%<br>-2%<br>+8%    |
| PROPERTY | 1984<br>1985<br>1986<br>1987<br>1988 | 11461<br>10921<br>11835<br>12914<br>13950 | 5%<br>+8%<br>+9%<br>+8%             | 5818.8<br>5544.6<br>5547.9<br>5484.4<br>5924.3 | -5%<br>-1%<br>+8%                  |
| AIOTEML  | 1984<br>1985<br>1986<br>1987<br>1988 | 801<br>771<br>902<br>877<br>1025          | +18%<br>-4%<br>+17%<br>-3%<br>+17%  | 406.7<br>391.4<br>422.8<br>372.4<br>435.3      | +19%<br>-4%<br>+8%<br>-12%<br>+17% |
| HOMICIDE | 1984<br>1985<br>1986<br>1987<br>1988 | 17<br>12<br>23<br>19<br>19                | -23३<br>-29३<br>+92३<br>-17३        | 8.6<br>6.1<br>10.8<br>8.1<br>8.1               | -23%<br>-29%<br>+77%<br>-25%       |
| RAPE *   | 1984<br>1985<br>1986<br>1987<br>1988 | 75<br>74<br>71<br>78<br>90                | ++44%<br>-1%<br>-4%<br>+10%<br>+15% | 73.2<br>72.3<br>64.0<br>63.7<br>73.5           | +44%<br>-1%<br>-11%<br>+15%        |
| ROBBERY  | 1984<br>1985<br>1986<br>1987<br>1988 | 259<br>213<br>212<br>227<br>234           | +36%<br>-18%<br>+7%<br>+3%          | 131.5<br>108.1<br>99.4<br>96.4<br>99.4         | +36%<br>-18%<br>-8%<br>-3%<br>+3%  |
| ASSAULT  | 1984<br>1985<br>1986<br>1987<br>1988 | 450<br>472<br>596<br>553<br>682           | +9%<br>+5%<br>+26%<br>-7%<br>+23%   | 228.5<br>239.6<br>279.4<br>234.8<br>289.6      | +9%<br>+5%<br>+17%<br>-16%<br>+23% |
| BURGLARY | 1984<br>1985<br>1986<br>1987<br>1988 | 2735<br>2534<br>2650<br>2500<br>2747      | -7%<br>+5%<br>-6%<br>+10%           | 1388.6<br>1286.5<br>1242.2<br>1061.7<br>1166.6 | -7%<br>-3%<br>-15%<br>+10%         |
| LARCENY  | 1984<br>1985<br>1986<br>1987<br>1988 | 8229<br>7857<br>8667<br>9831<br>10637     | -5%<br>+10%<br>+13%<br>+8%          | 4177.9<br>3989.0<br>4062.8<br>4175.1<br>4517.3 | 5%<br>+2%<br>+3%<br>+8%            |
| мут      | 1984<br>1985<br>1986<br>1987<br>1988 | 497<br>530<br>518<br>583<br>566           | +1%<br>+7%<br>-2%<br>+13%<br>-3%    | 252.3<br>269.1<br>242.8<br>247.6<br>240.4      | +1%<br>+7%<br>-10%<br>+2%<br>-3%   |

MOBILE MSA CRIME TRENDS 1984-1988

| OFFENSES | YEAR                                 | NUMBER OF<br>OFFENSES                     | PERCENT<br>CHANGE            | RATE/100,000<br>POPULATION                     | PERCENT<br>CHANGE            |
|----------|--------------------------------------|---|------------------------------|--|------------------------------|
| TOTAL    | 1984                                 | 26195                                     | -13%                         | 5905.9   | -13%                         |
|          | 1985                                 | 25829                                     | -1%                          | 5823.4   | -1%                          |
|          | 1986                                 | 30529                                     | +18%                         | 6454.3   | +11%                         |
|          | 1987                                 | 32358                                     | +6%                          | 6832.9   | +6%                          |
|          | 1988                                 | 32536                                     | +1%                          | 6870.5   | +1%                          |
| PROPERTY | 1984<br>1985<br>1986<br>1987<br>1988 | 22596<br>22472<br>25490<br>27790<br>27679 | -15%<br>-1%<br>+13%<br>+9%   | 5094.5<br>5066.6<br>5388.9<br>5868.3<br>5844.9 | -15%<br>-1%<br>+6%<br>+9%    |
| VIOLENT  | 1984                                 | 3599                                      | +3%                          | 811.4  | +3%                          |
|          | 1985                                 | 3357                                      | -7%                          | 756.9  | -7%                          |
|          | 1986                                 | 5039                                      | +50%                         | 1065.3   | +41%                         |
|          | 1987                                 | 4568                                      | -9%                          | 964.6  | -9%                          |
|          | 1988                                 | 4857                                      | +6%                          | 1025.6   | +6%                          |
| HOMICIDE | 1984<br>1985<br>1986<br>1987<br>1988 | 62<br>53<br>72<br>56<br>56                | +13%<br>-15%<br>+36%<br>-22% | 14.0<br>11.9<br>15.2<br>11.8<br>11.8           | +13%<br>-15%<br>+28%<br>-22% |
| RAPE *   | 1984                                 | 198                                       | +24%                         | 85.8   | +24%                         |
|          | 1985                                 | 181                                       | -9%                          | 78.5   | -9%                          |
|          | 1986                                 | 189                                       | +4%                          | 76.8   | -2%                          |
|          | 1987                                 | 202                                       | +7%                          | 82.0   | +7%                          |
|          | 1988                                 | 198                                       | -2%                          | 80.4   | -2%                          |
| ROBBERY  | 1984                                 | 922                                       | -8%                          | 207.9  | -8%                          |
|          | 1985                                 | 973                                       | +6%                          | 219.4  | +6%                          |
|          | 1986                                 | 1052                                      | +8%                          | 222.4  | +1%                          |
|          | 1987                                 | 1008                                      | -4%                          | 212.9  | -4%                          |
|          | 1988                                 | 1216                                      | +21%                         | 256.8  | +21%                         |
| ASSAULT  | 1984                                 | 2417                                      | +6%                          | 544.9  | +6%                          |
|          | 1985                                 | 2150                                      | -11%                         | 484.7  | -11%                         |
|          | 1986                                 | 3726                                      | +73%                         | 787.7  | +63%                         |
|          | 1987                                 | 3302                                      | -11%                         | 697.3  | -11%                         |
|          | 1988                                 | 3387                                      | +3%                          | 715.2  | +3%                          |
| BURGLARY | 1984                                 | 7625                                      | -128                         | 1719.1   | -12%                         |
|          | 1985                                 | 9002                                      | +188                         | 2029.6   | +18%                         |
|          | 1986                                 | 11100                                     | +238                         | 2346.7   | +16%                         |
|          | 1987                                 | 12811                                     | +158                         | 2705.3   | +15%                         |
|          | 1988                                 | 12912                                     | +18                          | 2726.6   | +1%                          |
| LARCENY  | 1984                                 | 13788                                     | -17%                         | 3108.7   | -17%                         |
|          | 1985                                 | 12214                                     | -11%                         | 2753.8   | -11%                         |
|          | 1986                                 | 12940                                     | +6%                          | 2735.7   | -1%                          |
|          | 1987                                 | 13581                                     | +5%                          | 2867.9   | +5%                          |
|          | 1988                                 | 13322                                     | -2%                          | 2813.2   | -2%                          |
| MVT      | 1984                                 | 1183                                      | -8%                          | 266.7  | -8%                          |
|          | 1985                                 | 1256                                      | +6%                          | 283.2  | +6%                          |
|          | 1986                                 | 1450                                      | +15%                         | 306.6  | +8%                          |
|          | 1987                                 | 1398                                      | -4%                          | 295.2  | -4%                          |
|          | 1988                                 | 1445                                      | +3%                          | 305.1  | +3%                          |

#### MONTGOMERY MSA CRIME TRENDS 1984-1988

| OFFENSES | YEAR                                 | NUMBER OF<br>OFFENSES                | PERCENT<br>CHANGE                 | RATE/100,000<br>POPULATION                     | PERCEN                              |
|----------|--------------------------------------|--------------------------------------|-----------------------------------|--|-------------------------------------|
| TOTAL    | 1984                                 | 11932                                | 7%                                | 4375.3   | -7%                                 |
|          | 1985                                 | 12969                                | +9%                               | 4756.0   | +9%                                 |
|          | 1986                                 | 13314                                | +3%                               | 4602.6   | -3%                                 |
|          | 1987                                 | 13591                                | +2%                               | 4512.8   | -2%                                 |
|          | 1988                                 | 14348                                | +6%                               | 4764.2   | +6%                                 |
| PROPERTY | 1984                                 | 11171                                | -7%                               | 4096.6   | -7%                                 |
|          | 1985                                 | 12060                                | +8%                               | 4422.7   | +8%                                 |
|          | 1986                                 | 12409                                | +3%                               | 4289.8   | -3%                                 |
|          | 1987                                 | 12771                                | +3%                               | 4240.5   | -1%                                 |
|          | 1988                                 | 13339                                | +4%                               | 4429.1   | +4%                                 |
| VIOLENT  | 1984<br>1985<br>1986<br>1987<br>1988 | 761<br>909<br>905<br>820<br>1009     | -14%<br>+19%<br>-9%<br>+23%       | 278.7<br>333.3<br>312.9<br>272.3<br>335.0      | -15%<br>+20%<br>-6%<br>-13%<br>+23% |
| HOMICIDE | 1984<br>1985<br>1986<br>1987<br>1988 | 34<br>32<br>31<br>31<br>31<br>31     | -15%<br>-6%<br>-3%                | 12.5<br>11.7<br>10.7<br>10.3<br>10.3           | -18%<br>-6%<br>-9%<br>-4%           |
| RAPE *   | 1984                                 | 60                                   | -5%                               | 42.3   | -5%                                 |
|          | 1985                                 | 89                                   | +48%                              | 62.8   | +48%                                |
|          | 1986                                 | 53                                   | -40%                              | 35.2   | -44%                                |
|          | 1987                                 | 35                                   | -34%                              | 22.3   | -37%                                |
|          | 1988                                 | 84                                   | +140%                             | 53.6   | +141%                               |
| ROBBERY  | 1984<br>1985<br>1986<br>1987<br>1988 | 201<br>287<br>233<br>234<br>264      | -26%<br>+43%<br>-19%<br>+13%      | 73.7<br>105.2<br>80.5<br>77.7<br>87.7          | -26%<br>+43%<br>-23%<br>-3%<br>+13% |
| ASSAULT  | 1984                                 | 466                                  | -9%                               | 170.9  | -9%                                 |
|          | 1985                                 | 501                                  | +8%                               | 183.7  | +7%                                 |
|          | 1986                                 | 588                                  | +17%                              | 203.3  | +11%                                |
|          | 1987                                 | 520                                  | -12%                              | 172.7  | -15%                                |
|          | 1988                                 | 630                                  | +21%                              | 209.2  | +21%                                |
| BURGLARY | 1984                                 | 3412                                 | +2%                               | 1251.3   | +2%                                 |
|          | 1985                                 | 3223                                 | -6%                               | 1181.9   | -6%                                 |
|          | 1986                                 | 3067                                 | -5%                               | 1060.3   | -10%                                |
|          | 1987                                 | 3029                                 | -1%                               | 1005.8   | -5%                                 |
|          | 1988                                 | 3451                                 | +14%                              | 1145.9   | +14%                                |
| LARCENY  | 1984<br>1985<br>1986<br>1987<br>1988 | 7282<br>8315<br>8709<br>9030<br>9142 | -10%<br>+14%<br>+5%<br>+4%<br>+1% | 2670.5<br>3049.3<br>3010.7<br>2998.4<br>3035.5 | -10%<br>+14%<br>-1%<br>+1%          |
| мут      | 1984                                 | 477                                  | -7%                               | 174.9  | -78                                 |
|          | 1985                                 | 522                                  | +9%                               | 191.4  | +98                                 |
|          | 1986                                 | 633                                  | +21%                              | 218.8  | +148                                |
|          | 1987                                 | 712                                  | +12%                              | 236.4  | +88                                 |
|          | 1988                                 | 746                                  | +5%                               | 247.7  | +58                                 |

#### TUSCALOOSA MSA CRIME TRENDS 1984-1988

| OFFENSES | YEAR                                 | NUMBER OF<br>OFFENSES                | PERCENT<br>CHANGE         | RATE/100,000<br>POPULATION                     | PERCENI<br>CHANGE                 |
|----------|--------------------------------------|--------------------------------------|---------------------------|--|-----------------------------------|
| TOTAL    | 1984                                 | 6641                                 | +4%                       | 4828.4   | +4%                               |
|          | 1985                                 | 6736                                 | +1%                       | 4897.4   | +1%                               |
|          | 1986                                 | 7017                                 | +4%                       | 4975.4   | +2%                               |
|          | 1987                                 | 8883                                 | +27%                      | 6241.1   | +25%                              |
|          | 1988                                 | 7058                                 | -21%                      | 4957.5   | -21%                              |
| PROPERTY | 1984                                 | 6010                                 | +5%                       | 4369.6   | +5%                               |
|          | 1985                                 | 6017                                 | 0%                        | 4374.7   | 0%                                |
|          | 1986                                 | 6135                                 | +2%                       | 4350.0   | -1%                               |
|          | 1987                                 | 7179                                 | +17%                      | 5043.9   | +16%                              |
|          | 1988                                 | 6138                                 | -15%                      | 4311.3   | -15%                              |
| VIOLENT  | 1984                                 | 631                                  | -2%                       | 458.8  | -2%                               |
|          | 1985                                 | 719                                  | +14%                      | 522.8  | +14%                              |
|          | 1986                                 | 882                                  | +23%                      | 625.4  | +20%                              |
|          | 1987                                 | 1704                                 | +93%                      | 1197.2   | +91%                              |
|          | 1988                                 | 920                                  | -46%                      | 646.2  | -46%                              |
| HOMICIDE | 1984                                 | 13                                   | +44%                      | 9.5  | +46%                              |
|          | 1985                                 | 5                                    | -62%                      | 3.6  | -62%                              |
|          | 1986                                 | 3                                    | -40%                      | 2.1  | -42%                              |
|          | 1987                                 | 15                                   | +400%                     | 10.5   | +400%                             |
|          | 1988                                 | 6                                    | -60%                      | 4.2  | -60%                              |
| RAPE *   | 1984                                 | 46                                   | +218                      | 64.3   | +21%                              |
|          | 1985                                 | 41                                   | -118                      | 57.3   | -11%                              |
|          | 1986                                 | 39                                   | -58                       | 53.2   | -7%                               |
|          | 1987                                 | 51                                   | +318                      | 68.9   | +30%                              |
|          | 1988                                 | 31                                   | -398                      | 41.9   | -39%                              |
| ROBBERY  | 1984                                 | 117                                  | +39%                      | 85.1   | +-39%                             |
|          | 1985                                 | 136                                  | +16%                      | 98.9   | +16%                              |
|          | 1986                                 | 132                                  | -3%                       | 93.6   | -5%                               |
|          | 1987                                 | 173                                  | +31%                      | 121.5  | +30%                              |
|          | 1988                                 | 134                                  | -23%                      | 94.1   | -23%                              |
| ASSAULT  | 1984                                 | 455                                  | -11%                      | 330.8  | -11%                              |
|          | 1985                                 | 537                                  | +18%                      | 390.4  | +18%                              |
|          | 1986                                 | 708                                  | +32%                      | 502.0  | +29%                              |
|          | 1987                                 | 1465                                 | +107%                     | 1029.3   | +105%                             |
|          | 1988                                 | 749                                  | -49%                      | 526.1  | -49%                              |
| BURGLARY | 1984                                 | 1455                                 | -5%                       | 1057.9   | -5%                               |
|          | 1985                                 | 1515                                 | +4%                       | 1101.5   | +4%                               |
|          | 1986                                 | 1625                                 | +7%                       | 1152.2   | +5%                               |
|          | 1987                                 | 1904                                 | +17%                      | 1337.7   | +16%                              |
|          | 1988                                 | J.651                                | -13%                      | 1159.7   | -13%                              |
| LARCENY  | 1984<br>1985<br>1986<br>1987<br>1988 | 4251<br>4171<br>4160<br>4848<br>4207 | +9%<br>2%<br>+17%<br>-13% | 3090.7<br>3032.6<br>2949.6<br>3406.2<br>2955.0 | +9%<br>-2%<br>-3%<br>+15%<br>-13% |
| MVT      | 1984                                 | 304                                  | -1%                       | 221.0  | -1%                               |
|          | 1985                                 | 331                                  | +9%                       | 240.7  | +9%                               |
|          | 1986                                 | 350                                  | +6%                       | 248.2  | +3%                               |
|          | 1987                                 | 427                                  | +22%                      | 300.0  | +21%                              |
|          | 1988                                 | 280                                  | -34%                      | 196.7  | -34%                              |

## PART II ARREST DATA

Part II Offenses include crimes other than those defined as Part I Offenses. The nature of many Part II Offenses is such that they go undetected until an arrest is made; therefore, for UCR purposes, only arrest data is collected.

\*A total of 153,442 persons were arrested in Alabama in 1988 for Part II offenses.

\*This is down .8% from 1987's figure of 153,634.

\*59% of Part II arrestees were white and 41% were black.

\*94% of the Part II arrests were adults.

\*Males made up 82% of Part II arrests.

\*Liquor violations (DUI, drunkenness, liquor laws violations) made up 39% of the Part II arrests.

\*Narcotics violations made up 6% of the Part II arrests.

Part II Offenses include:

Other assaults - non-aggravated assaults.

Forgery and counterfeiting - making, altering, uttering, or possessing with intent to defraud, anything false which is made to appear true, includes attempts.

Fraud - fraudulent conversion and obtaining money or property by false pretenses.

Embezzlement - misappropriation or misapplication of money or property entrusted to one's care, custody, or control.

Stolen property - buying, receiving, and possessing stolen property, includes attempts.

Vandalism - willful or malicious destruction, injury, disfigurement or defacement of property without the consent of the owner or person having custody or control. <u>Weapons</u> - all violations of regulations or statutes controlling the carrying, using, possessing, furnishing and manufacturing of deadly weapons or silencers, includes attempts.

**Prostitution** and commercialized vice - sex offenses of a commercial nature.

Sex offenses (other than rape, prostitution, and commercialized vice) - statutory rape, offenses against chastity, common decency, morals, etc.

Narcotic drug laws - offenses relating to narcotics, i.e., possession, sale, use, growing and manufacturing of narcotic drugs.

<u>Gambling</u> - promoting, permitting, or engaging in illegal gambling.

Offenses against the family and children - non-support, neglect, desertion, or abuse of family and children.

Driving under the influence - driving or operating any motor vehicle or common carrier while drunk or under the influence of liquor or narcotics.

Liquor laws - violations of state or local liquor laws.

Drunkenness - drunkenness or intoxication.

Disorderly conduct - breach of the peace.

Vagrancy - begging, loitering, etc.

All other offenses - all violations of state or local laws, excepting categories mentioned above, Part I Offenses, and traffic violations. Including, but not limited to bigamy, blackmail, bribery, contempt of court, discrimination, perjury, possession or sale of obscene material, quarantine violations, etc.

#### Liquor Laws Violations

\*25,405 people were arrested for DUI with 98% being 18 and over.

\*90% of the DUI arrests were males.

\*72% of DUI arrests were white.

\*There were <u>11,232</u> people arrested for liquor laws violations (bootlegging, buying or selling to minors, etc.) <u>14%</u> were juveniles, 88% were males and 83% were white.

\*There were 22,730 people arrested in 1988 for public drunkenness. 2% were juveniles, 92% were males and 65% were white.

#### Drug Violations

\*There were 9,430 persons arrested for drug violations, 19% were for sale of narcotics and 81% were for possession.

\*4% of the drug arrests were juveniles, 84% were males and 56% were white.

\*Marijuana sale and possession resulted in the greatest number of arrests for drug violations, 5,948 for 63% of the drug arrests.

\*Cocaine arrests were up 112% over 1987.

TOTAL PART II ARRESTS BY AGE

| AGE                              | UNDER<br>18   | 18       | 18  | 23     | 21    | 2   | 3     | 24   | ***  | 34   | 35<br>25<br>26<br>26<br>26<br>26<br>26<br>26<br>26<br>26<br>26<br>26<br>26<br>26<br>26 | 44     | 44   | 28-    | Ra  | 82  | SS S |
|----------------------------------|---------------|----------|-----|--------|-------|-----|-------|------|------|------|--|--------|------|--------|-----|-----|------|
| OTHER ASSAULTS                   | 570           | 496      | 515 | 561    | 560   | 536 | 607   | 606  | 2740 | 2034 | 1297   | 875    | 500  | 281    | 194 | 135 | 163  |
| FDRGERY                          | 122           | 82       | 112 | 109    | 66    | 86  | 78    | 77   | 344  | 256  | 116  | 54     | 19   | 18     | ∞   | 5   | -    |
| FRAUD                            | 49            | 113      | 322 | 451    | 573   | 662 | 710   | 688  | 3468 | 2675 | 2227   | 1260   | 524  | 297    | 151 | 73  | 108  |
| BREZLEMENT                       | 0             | 0        | 0   | 0      | Г     | 0   | 0     | 0    | 1    | 1    | 1  | 1      | 1    | 2      | 0   | 0   | -    |
| STOLEN PROPERTY                  | 355           | 153      | 128 | 138    | 103   | 92  | 96    | 105  | 364  | 265  | 135  | 82     | 45   | 19     | 19  | 11  | 9    |
| ANDALTSA                         | 270           | 171      | 148 | 130    | 122   | 106 | 119   | 131  | 496  | 336  | 234  | 119    | 64   | 34     | 25  | 16  | 18   |
| <b>VEAPORS</b>                   | 431           | 83       | 87  | 68     | 69    | 82  | 78    | 82   | 331  | 294  | 179  | 123    | 64   | 59     | 38  | 16  | 28   |
| PROSTITUTION/COMMERCIALIZED VICE | C)            | 4        | 8   | 2      | 9     | 5   | 9     | 11   | 32   | 33   | 14   | 9      | 4    | 4      |     | 0   | 0    |
| SEX OFFICES                      | ~1<br>co      | 29       | 26  | 36     | 38    | 33  | 32    | 33   | 143  | 104  | 67   | 41     | 26   | 16     | 10  | 6   | 11   |
| CONTROLLED SLBSTANCES            | 406           | 394      | 428 | 476    | 453   | 511 | 534   | 513  | 2390 | 1671 | 865  | 437    | 181  | 77     | 45  | 26  | 19   |
| EAVER TAS                        | 1             | -1       | 2   | Ŀ0     | 9     | 5   | m     | 5    | 29   | 29   | 32   | 16     | 10   | 6      | 9   | 5   | 0    |
| FAKILY GFTERSES                  | 66            | 6        | 11  | 11     | 23    | 30  | 24    | 41   | 188  | 182  | 117  | 73     | 35   | 14     | 9   | 4   | 9    |
| DUI                              | 401           | 593      | 708 | 771    | 910   | 923 | 992   | 1138 | 5078 | 4365 | 3174   | 2196   | 1480 | 1054   | 739 | 519 | 354  |
| STIPLES THIS                     | 1602          | 11871047 | 047 | 844    | 497   | 453 | 417   | 381  | 1496 | 1028 | 713  | 491    | 383  | 245    | 224 | 121 | 103  |
| PUBLIC DAURDRESS                 | 389           | 502      | 527 | 523    | 652   | 583 | 690   | 695  | 4814 | 3533 | 2995   | 2223   | 1616 | 1369 1 | 224 | 787 | 608  |
| discretely computed vision       | 768           | 404      | 375 | 384    | 410   | 441 | 422   | 417  | 1759 | 1323 | 828  | 537    | 280  | 206    | 171 | 82  | 79   |
| VAGRANCY                         | 1             | 4        | 5   | 6      | 2     | 6   | 11    | 7    | 32   | 26   | 15   | -1     | 1    | 0      | 1   | 1   | -    |
| OTHER OFFENSES                   | 1759 1268 490 | 12681.   |     | Í646 1 | 771 1 | 069 | 841 1 | 1835 | 7965 | 6181 | 3882   | 2411 1 | 229  | 850    | 583 | 368 | 311  |

Drug abuse violations involve the illegal sale, possession, manufacture, use, cultivation, etc. of narcotic and non-narcotic drugs.

Illegal drugs are divided into four categories:

- 1. Opium or cocaine and their derivatives such as morphine, heroin, codeine.
- 2. Marijuana.
- 3. Synthetic narcotics which are manufactured narcotics which cause true drug addiction such as demerol, and methadones.
- 4. Dangerous non-narcotic drugs which include barbiturates, benzedrine, etc.

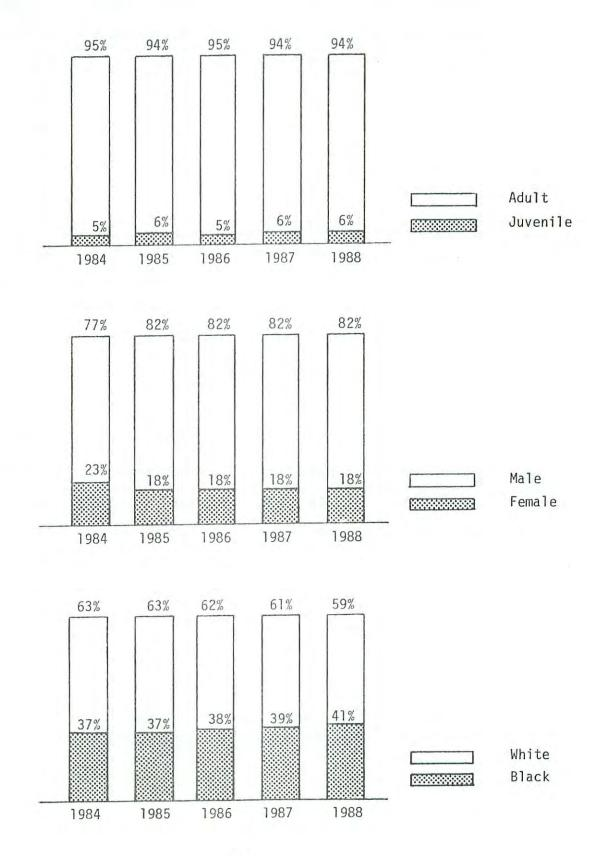
| SEX/RACE OF<br>PERSONS | OPIU  | M/COCAINE | MAR   | IJUANA   | SYNTHE. | TIC DRUGS | OT    | HER      |
|------------------------|-------|-----------|-------|----------|---------|-----------|-------|----------|
| ARRESTED               | Adult | Juvenile  | Adult | Juvenile | Adult   | Juvenile  | Adult | Juvenile |
| White Male             | 144   | 3         | 349   | 19       | 5       | 0         | 136   | 1        |
| White Female           | 49    | 0         | 72    | 4        | 5       | 0         | 48    | 0        |
| Black Male             | 393   | 8         | 175   | 1        | 10      | 3         | 204   | 2        |
| Black Female           | 82    | 1         | 19    | 0        | 1       | 0         | 36    | 0        |
| Other Male             | 1     | 0         | 0     | 0        | 0       | 0         | 0     | 0        |
| Other Female           | 0     | 0         | 0     | 0        | 0       | 0         | 0     | 0        |
| TOTAL                  | 669   | 12        | 615   | 24       | 21      | 3         | 424   | 3        |
| GRAND TOTAL            | 68    | 81        | 63    | 39       |         | 24        |       | 427      |

#### SALE ADULT AND JUVENILE ARRESTS 1988

#### POSSESSION ADULT AND JUVENILE ARRESTS 1988

| SEX/RACE OF<br>PERSONS | OPIU  | M/COCAINE | MAR   | IJUANA   | SYNTHE | FIC DRUGS | OTHER |          |  |     |
|------------------------|-------|-----------|-------|----------|--------|-----------|-------|----------|--|-----|
| ARRESTED               | Adult | Juvenile  | Adult | Juvenile | Adult  | Juvenile  | Adult | Juvenile |  |     |
| White Male             | 229   | 9         | 2815  | 203      | 46 1   |           | 362   | 1        |  |     |
| White Female           | 70    | 1         | 506   | 30       | 24     | 24 0      |       | 118 1    |  |     |
| Black Male             | 741   | 12        | 1427  | 89       | 91     | 2         | 397   | 5        |  |     |
| Black Female           | 165   | 0         | 223   | 9        | 5      | 0         | 66    | 1        |  |     |
| Other Male             | 0     | 0         | 7     | 0        | 0 0    |           | 1     | 0        |  |     |
| Other Female           | 2     | 0         | 0     | 0        | 0      | 0         | 0     | 0        |  |     |
| TOTAL                  | 1207  | 22        | 4978  | 331      | 166    | 3         | 944   | 8        |  |     |
| GRAND TOTAL            | 12    | 229       | 53    | 309      | 169    |           | 169   |          | 12 12 10 10 10 10 10 10 10 10 10 10 10 10 10 | 952 |

PART II ARREST TRENDS



# LAW ENFORCEMENT EMPLOYEE DATA

#### STATEWIDE

There were 379 law enforcement agencies\* in Alabama in 1988 employing approximately 9,486 people - 6,827 sworn and 2,659 civilian. Considering only sworn employees, this provides a ratio of 1.7 officers per 1,000 population in Alabama. The national average approximates 2 officers per 1,000 population.

#### COUNTY SHERIFF'S OFFICES

There are 67 county sheriff's offices in Alabama employing a total of 2,601 employees.

| TOTAL PERSONNEL (sworn and civilian) | 2,601 |
|--------------------------------------|-------|
| FULL TIME SWORN MALES                | 1,487 |
| FULL TIME SWORN FEMALES              | 147   |
| FULL TIME CIVILIAN MALES             | 465   |
| FULL TIME CIVILIAN FEMALES           | 502   |

<sup>\*</sup>Data used in this section were obtained from the employee data sheet submitted by law enforcement agencies to UCR. Over 99% of Alabama's law enforcement agencies completed this form. Please note that there are more law enforcement agencies than reporting agencies. This is due to the fact that many small agencies report crime through the county sheriff's office.

#### CITIES

Law enforcement employee data are listed by population strata with the total number of employees contained within each strata included.

### Total Personnel (Sworn and Civilian)

| Greater than 250,000 (1 agency)     |
|-------------------------------------|
| 50,000 to 250,000 (5 agencies)1,797 |
| 25,000 to 50,000 (9 agencies)741    |
| 10,000 to 25,000 (29 agencies)1169  |
| 5,000 to 10,000 (40 agencies)       |
| 1,000 to 5,000 (112 agencies)       |
| Less than 1,000 (105 agencies)      |

#### Full-Time Sworn Males

| Greater than 250,000 | 4 |
|----------------------|---|
| 50,000 to 250,000    | 1 |
| 25,000 to 50,000     | 1 |
| 10,000 to 25,000     | 3 |
| 5,000 to 10,000610   | 5 |
| 1,000 to 5,00063     | 7 |
| Less than 1,00021    |   |

#### Full-Time Sworn Females

| Greater than 250,000110 |
|-------------------------|
| 50,000 to 250,000103    |
| 25,000 to 50,000        |
| 10,000 to 25,000        |
| 5,000 to 10,000         |
| 1,000 to 5,00010        |
| Less than 1,0004        |

## Full-Time Civilian Males

| Greater than 250,000 |
|----------------------|
| 50,000 to 250,000    |
| 25,000 to 50,000     |
| 10,000 to 25,000     |
| 5,000 to 10,00065    |
| 1,000 to 5,000111    |
| Less than 1,00025    |

## Full-Time Civilian Females

| Greater than 250,000 |
|----------------------|
| 50,000 to 250,000    |
| 25,000 to 50,000     |
| 10,000 to 25,000151  |
| 5,000 to 10,000105   |
| 1,000 to 5,000178    |
| Less than 1,000      |
|                      |

#### MSA'S

The nine MSA's include 159 law enforcement agencies and employ 4,705 sworn and 1,679 civilian personnel. These MSA's contain 69% of the sworn personnel and 67% of the total law enforcement personnel in Alabama. Sworn employees provide a ratio of 1.80 officers per 1,000 population.

A breakdown of employee data by MSA follows:

#### Anniston MSA (9 agencies)

| Full-Time  | Sworn  | Male | 5    |    | <br> |   |  | • • |  | • | .] | 18 | 1 |
|------------|--------|------|------|----|------|---|--|-----|--|---|----|----|---|
| Full-Time  | Sworn  | Fema | les. |    | <br> |   |  |     |  |   |    |    | 9 |
| Full-Time  | Civili | an M | ales |    | <br> |   |  |     |  |   |    | .2 | 7 |
| Full-Time  | Civili | an F | emal | es | <br> | • |  |     |  |   |    | 4  | 5 |
| (Total Emp | loyees | )    |      |    |      |   |  |     |  |   | 2  | 26 | 2 |

Birmingham MSA (61 agencies)

| Full-Time Swo | orn Males       |
|---------------|-----------------|
| Full-Time Swo | orn Females     |
| Full-Time Civ | vilian Males218 |
| Full-Time Civ | vilian Females  |
| (Total Employ | yees) 2,344     |

#### Dothan MSA

(17 agencies)

| Full-Time  | Sworn  | Males      | 186  |
|------------|--------|------------|------|
| Full-Time  | Sworn  | Females    | 8    |
| Full-Time  | Civili | an Males   | .55  |
| Full-Time  | Civili | an Females | .71  |
| (Total Emp | loyees | )          | 32.0 |

#### Florence MSA

(14 agencies)

| Full-Time  | Sworn   | 1 Males     | 190 |
|------------|---------|-------------|-----|
| Full-Time  | Sworn   | Females     | . 9 |
| Full-Time  | Civili  | ian Males   | 31  |
| Full-Time  | Civili  | ian Females | .34 |
| (Total Emp | ployees | 25) 2       | 264 |

| Gadsden | MSA |
|---------|-----|
|---------|-----|

### (10 agencies)

| Full-Time  | Sworn Ma | les    |     |      | <br> |   |   |   |   | .157 | i. |
|------------|----------|--------|-----|------|------|---|---|---|---|------|----|
| Full-Time  | Sworn Fe | males. |     |      | <br> |   | 2 |   | Ĩ |      | ŀ  |
| Full-Time  | Civiliar | Males  |     |      | <br> |   | 2 | Ĵ |   |      | í  |
| Full-Time  | Civiliar | Femal  | es. | <br> | <br> | Ĵ |   |   | 2 |      | į. |
| (Total Emp | loyees)  |        |     |      |      |   |   | 0 |   | 221  |    |

## Huntsville MSA (7 agencies)

| Full-Time Swor | n Males        |
|----------------|----------------|
| Full-Time Swor | n Females18    |
| Full-Time Civi | lian Males33   |
| Full-Time Civi | lian Females95 |
| (Total Employe | es) 521        |

#### Mobile MSA

(23 agencies)

| Full-Time  | Sworn Ma  | les    |   | <br> | 709   |  |
|------------|-----------|--------|---|------|-------|--|
| Full-Time  | Sworn Fer | males  |   | <br> |       |  |
| Full-Time  | Civilian  | Males. |   | <br> | 128   |  |
| Full-Time  | Civilian  | Female | S | <br> | 238   |  |
| (Total Emp | oloyees)  |        |   |      | 1,127 |  |

Montgomery MSA (12 agencies)

| Full-Time Sworn  | Males         | 2 |
|------------------|---------------|---|
| Full-Time Sworn  | Females       | 8 |
| Full-Time Civil. | ian Males5    | 8 |
| Full-Time Civil  | ian Females17 | 6 |
| (Total Employee: | s) 94         |   |

#### Tuscaloosa MSA

(Total Employees)

(6 agencies)

381

Eleven universities in Alabama submit employee data for campus security. Employee data are broken down as follows:

Total Personnel (Sworn and Civilian)

| labama State University             | )<br> - |
|-------------------------------------|---------|
| ivingston State University          | r       |
| roy State University                | 3       |
| miversity of Alabama - Birmingham91 | 1       |
| niversity of Alabama - Huntsville13 |         |
| miversity of Alabama - Tuscaloosa40 | )       |
| miversity of Montevallo15           | ,       |
| niversity of South Alabama24        | ŀ       |

## Full-Time Sworn Males

| Alabama State University             |
|--------------------------------------|
| Auburn University                    |
| Auburn University - Montgomery       |
| Jacksonville State University12      |
| Livingston State University4         |
| Troy State University                |
| University of Alabama - Birmingham   |
| University of Alabama - Huntsville9  |
| University of Alabama - Tuscaloosa25 |
| University of Montevallo7            |
| University of South Alabama16        |

## Full-Time Sworn Females

| Alabama Sta | te  | University2           |
|-------------|-----|-----------------------|
| Auburn Univ | ers | sity0                 |
| Auburn Univ | ers | sity - Montgomery1    |
|             |     | State University2     |
| Livingston  | Sta | ate University0       |
| Troy State  | Uni | versity               |
| University  | of  | Alabama - Birmingham4 |
| University  | of  | Alabama - Huntsville1 |
| University  | of  | Alabama - Tuscaloosa2 |
| University  | of  | Montevallol           |
| University  | of  | South Alabama0        |

## Full-Time Civilian Males

## Full-Time Civilian Females

| Alabama State University1             |
|---------------------------------------|
| Auburn University10                   |
| Auburn University - Montgomery        |
| Jacksonville State University1        |
| Livingston State University           |
| Troy State University1                |
| University of Alabama - Birmingham 19 |
| University of Alabama - Huntsville    |
| University of Alabama - Tuscaloosa9   |
| University of Montevallo4             |
| University of South Alabama           |

| POLICE         | SWC  | CD 22.84 |      | LIAN   | POLICE         | SWC    |        | CIVILI | AN     |
|----------------|------|----------|------|--------|----------------|--------|--------|--------|--------|
| DEPARTMENT     | Male | Female   | Male | Female | DEPARTMENT     | Male   | Female | Male   | Female |
| Abbeville      | 7    | 0        | 0    | 4      | Citronelle     | 8      | 0      | 1      | 4      |
| Adamsville     | 9    | 0        | 1    | 2      | Clanton        | 19     | 0      | 1<br>3 | 4      |
| Addison        | 3    | 0        | 0    | 1      | Clayhatchee    |        | 0      | 0      | 1      |
| Alabaster      | 16   | 0        | 2    | 2      | Clayton        | 2<br>3 | 0      |        | 0      |
| Albertville    | 26   | 0        | 1    | 4      | Cleveland      | 1      | 0      | 0<br>0 | 0      |
| Alex City      | 33   | 0        | i    | 3      | Clio           |        | 0      |        | 1      |
| Aliceville     | 5    | 0        | i    | 3      | Collinsville   | 1<br>3 |        | 0      | 0      |
| Altoona        | 2    | 0        | 0    | 0      | Columbia       | 2      | 0      | 3      | 0      |
| Andalusia      | 27   | 2        | 4    | 2      |                |        | 0      | 0      | 0      |
|                |      |          | -    |        | Columbiana     | 6      | 0      | 1      | 3      |
| Anderson       | 1    | 0        | 0    | 0      | Coosada        | 2      | 0      | 0      | 1      |
| Anniston       | 77   | 4        | 6    | 23     | Cordova        | 4      | 0      | 2      | 0      |
| Arab           | 15   | 0        | 4    | 1      | Cottonwood     | 2      | 0      | 0      | 0      |
| Ardmore        | 5    | 0        | 0    | 6      | Courtland      | 6      | 0      | 0      | 0      |
| Ariton         | 2    | 0        | 0    | 0      | Creola         | 5      | 0      | 1      | 3      |
| Arley          | 1    | 0        | 1    | 0      | Crossville     | 4      | 0      | 0      | 0      |
| Ashford        | 4    | 0        | 1    | 4      | Cullman        | 25     | 1      | 3      | 7      |
| Ashland        | 4    | 0        | 0    | 3      | Dadeville      | 8      | 0      | 0      | 0      |
| Ashville       | 4    | 0        | 0    | 0      | Daleville      | 14     | 0      | 1      | 6      |
| Athens         | 29   | 0        | 0    | 6      | Daphne         | 15     | 0      | ō      | 5      |
| Atmore         | 17   | 1        | 5    | 2      | Decatur        | 80     | 6      | 7      | 5      |
| Attalla        | 16   | 0        | 2    | 2      | Demopolis      | 17     | 0      | ò      | 6      |
| Auburn         | 50   | õ        | 5    | 6      | Dora           | 4      | 0      | 3      | 1      |
| Bay Minette    | 16   | 0        | 0    | 0      | Dothan         | 82     | 6      | 10     | 14     |
| Bayou La Batre |      | 0        | 1    | 3      | Double Springs | 3      | 0      | 0      | 14     |
| Bear Creek     | 3    | 0        | Ō    | 0      | Dozier         | 1      | 0      | 0      | 0      |
| Berry          | 2    | 0        | 0    | Ö      | East Brewton   | 4      | 0      | 0      |        |
|                | 64   | 5        | 5    | 7      |                |        |        |        | 2      |
| Bessemer       |      |          | 63   |        | Eclectic       | 4      | 0      | 3      | 0      |
| Birmingham     | 534  | 110      |      | 137    | Elba           | 10     | 0      | 2      | 3      |
| Blountsville   | 4    | 0        | 3    | 0      | Elberta        | 2      | 0      | 0      | 0      |
| Boaz           | 18   | 0        | 0    | 5      | Enterprise     | 29     | 3      | 1      | 10     |
| Brantley       | 4    | 0        | 0    | 0      | Eufaula        | 25     | 1      | 3      | 3      |
| Brent          | 3    | 0        | 0    | 0      | Eutaw          | 8      | 0      | 0      | 4      |
| Brewton        | 18   | 0        | 2    | 2      | Evergreen      | 10     | 2      | 3      | 1      |
| Bridgeport     | 4    | 0        | 3    | 0      | Excel          | 1      | 0      | 0      | 0      |
| Brilliant      | 2    | 0        | 0    | 0      | Fairfield      | 23     | 1      | 2      | 4      |
| Brookside      | 2    | 0        | 0    | 1      | Fairhope       | 12     | 1      | 2      | 4      |
| Brookwood      | 1    | 0        | 0    | 0      | Falkville      | 3      | 0      | 0      | 0      |
| Brundidge      | 7    | 0        | 0    | 4      | Fayette        | 9      | 0      | 0      | 0      |
| Butler         | 4    | 0        | 0    | 3      | Flint City     | 3      | 0      | 0      | 0      |
| Calera         | 6    | 0        | 4    | 0      | Flomaton       | 6      | 1      | 0      | 4      |
| Camden         | 4    | 0        | 1    | 3      | Florala        | 4      | Ō      | 2      | i      |
| Camp Hill      | 3    | 0        | 0    | Ő      | Florence       | 62     | 5      | 9      | 11     |
| Carbon Hill    | 6    | 0        | 2    | 3      | Foley          | 13     | 1      | 3      | 2      |
| Carrollton     | 2    | 0        | 1    | 0      | Fort Deposit   | 1      | 0      | 0      | 0      |
| Cedar Bluff    | 2    | 0        | 2    | 1      | Fort Payne     | 26     | 0      |        |        |
| Centre         | 8    | 0        | 4    | 0      | Frisco City    | 20     | 0      | 1<br>0 | 6      |
| Centreville    |      |          | 4    |        |                |        |        |        | 0      |
|                | 4    | 0        |      | 0      | Fulton         | 1      | 0      | 0      | 0      |
| Chatom         | 3    | 0        | 0    | 0      | Fultondale     | 11     | 0      | 3      | 1      |
| Cherokee       | 3    | 0        | 0    | 0      | Fyffe          | 4      | 0      | 1      | 5      |
| Chickasaw      | 15   | 1        | 0    | 0      | Gadsden        | 83     | 12     | 2      | 9      |
| Childersburg   | 11   | 0        | 0    | 4      | Garden City    | 1      | 0      | 0      | 0      |

| POLICE       |      | VORN   |      | LIAN   | POLICE         |      | ORN    |        | TLIAN  |
|--------------|------|--------|------|--------|----------------|------|--------|--------|--------|
| DEPARTMENT   | Male | Female | Male | Female | DEPARIMENT     | Male | Female | Male   | Female |
| Gardendale   | 16   | 0      | 3    | 2      | Lanett         | 18   | 1      | 1      | c      |
| Geneva       | 8    | 0      | 3    | 3      | Leeds          | 15   | 1<br>2 | 1<br>3 | 6<br>2 |
| Georgiana    | 5    | 0      | 2    | 0      | Leighton       | 4    | 0      | 0      |        |
| Geraldine    | 3    | 0      | 2    | 1      | Level Plains   | 2    | 0      | 1      | 1      |
| Gilbertown   | 2    | 0      | 0    | 0      | Lexington      |      | 0      |        | 3      |
| Glencoe      | 6    | 0      | 0    | 1      |                | 2    |        | 0      | 0      |
| Goodwater    | 6    | 0      | 3    | 1      | Lincoln        | 5    | 0      | 0      | 4      |
| Gordo        | 3    | 0      |      |        | Linden         | 6    | 0      | 0      | 0      |
|              |      |        | 0    | 0      | Lineville      | 5    | 0      | 2      | 1      |
| Gordon       | 1    | 0      | 0    | 1      | Lipscomb       | 4    | 0      | 2      | 2      |
| Grant        | 2    | 0      | 0    | 0      | Littleville    | 5    | 1      | 3      | 1      |
| Graysville   | 6    | 0      | 0    | 0      | Livingston     | 7    | 0      | 1      | 4      |
| Greensboro   | 6    | 1      | 0    | 2      | Lockhart       | 1    | 0      | 0      | 1      |
| Greenville   | 20   | 2      | 0    | 6      | Louisville     | 3    | 0      | 0      | 0      |
| Grove Hill   | 5    | 0      | 0    | 1      | Loxley         | 3    | 0      | 0      | 0      |
| Guin         | 4    | 0      | 0    | 0      | Luverne        | 10   | 0      | 0      | 4      |
| Gulf Shores  | 18   | 0      | 3    | 3      | Madison        | 23   | 1      | 0      | 7      |
| Guntersville | 20   | 0      | 1    | 4      | Maplesville    | 2    | 0      | 1      | 2      |
| Gurley       | 4    | 0      | 0    | 0      | Margaret       | 1    | 0      | 0      | 0      |
| Hackleburg   | 4    | 0      | 0    | 0      | Marion         | 8    | 0      | 3      | 3      |
| Haleyville   | 10   | 1      | 7    | 1      | McIntosh       | 5    | 0      | 0      | 2      |
| Hamilton     | 10   | ō      | Ó    | Ō      | McKenzie       | ĩ    | Õ      | ĩ      | õ      |
| Hanceville   | 5    | 1      | ĩ    | 3      | Mentone        | ī    | Ö      | ō      | 0      |
| Harpersville | 1    | 0<br>0 | 0    | Ő      | Midfield       | 14   | Ő      | 2      | 2      |
| Hartford     | 5    | 0      | 0    | 0      | Midland City   | 4    | 0      | 1      | 4      |
| Hartselle    | 16   | 0      | 2    | 2      | Millbrook      | 10   | 0      | 2      | 2      |
|              |      |        |      |        |                |      | 0      | 0      |        |
| Hayneville   | 2    | 0      | 0    | 0      | Millport       | 1    |        |        | 0      |
| Headland     | 6    | 0      | 0    | 4      | Millry         | 1    | 0      | 0      | 2      |
| Heflin       | 8    | 0      | 1    | 3      | Mobile         | 331  | 34     | 45     | 86     |
| Helena       | 5    | 0      | 0    | 4      | Monroeville    | 17   | 0      | 3      | 2      |
| Henegar      | 4    | 0      | 2    | 2      | Montevallo     | 7    | 0      | 1      | 3      |
| Hillsboro    | 1    | 0      | 0    | 2      | Montgomery     | 385  | 37     | 38     | 132    |
| Hobson City  | 3    | 0      | 1    | 0      | Moody          | 9    | 0      | 2      | 2      |
| Hokes Bluff  | 5    | 0      | 0    | 0      | Morris         | 2    | 0      | 0      | 0      |
| Hollywood    | 1    | 0      | 0    | 0      | Moulton        | 8    | 0      | 0      | 1      |
| Homewood     | 51   | 1      | 4    | 4      | Moundville     | 4    | 0      | 0      | 2      |
| Hoover       | 63   | 6      | 7    | 8      | Mount Vernon   | 4    | 0      | 0      | 1      |
| Hueytown     | 16   | 0      | 0    | 4      | Mountain Brook | 44   | 1      | 2      | 8      |
| Huntsville   | 279  | 13     | 29   | 67     | Muscle Shoals  | 24   | 2      | 0      | 0      |
| Hurtsboro    | 2    | 0      | 0    | 0      | Myrtlewood     | 1    | 0      | 0      | 0      |
| Ider         | 2    | 0      | 0    | 0      | Napier Field   | 1    | 0      | 0      | 0      |
| Irondale     | 20   | 1      | 1    | 4      | New Brockton   | 4    | 0      | 0      | 1      |
| Jackson      | 14   | 0      | 2    | 2      | New Hope       | 4    | 0      | 0      | 0      |
| Jackson Gap  | 1    | Õ      | õ    | õ      | New Site       | i    | õ      | Õ      | 1      |
| Jacksonville | 16   | l      | 2    | 4      | Newton         | 2    | 0      | 1      | 3      |
| Jasper       | 32   | 3      | 10   | 9      | Newville       | ĩ    | 0      | 0<br>0 | 0      |
| Jemison      | 2    | 0      | 0    | 0      | North Courtlan |      | õ      | õ      | 2      |
| Kennedy      | 1    | 0      | 0    | 0      | Northport      | 30   | 3      | 0      | 6      |
| Killen       | 3    | 0      | 0    | 1      | Notasulga      | 4    | 0      | 3      | 0      |
|              | 2    |        |      |        |                | 42   | 0      | 0      |        |
| Kimberly     |      | 0      | 0    | 0      | Oakman         |      | -      | -      | 0      |
| Kinsey       | 1    | 0      | 0    | 0      | Odenville      | 2    | 0      | 0      | T      |
| Kinston      | 2    | 0      | 0    | 0      | Ohatchee       | 3    | 0      | 0      | 0      |
| LaFayette    | 10   | 0      | 1    | 3      | Oneonta        | 10   | 1      | 1      | 3      |

| POLICE         |      | ORN    |        | ILIAN  | POLICE         |      | ORN    |      | ILIAN  |
|----------------|------|--------|--------|--------|----------------|------|--------|------|--------|
| DEPARTMENT     | Male | Female | Male   | Female | DEPARTMENT     | Male | Female | Male | Female |
|                | 50   | F      | 6      | 6      | St. Florian    | 2    | 0      | 0    | 0      |
| Opelika        | 58   | 5<br>1 | 6<br>3 | 2      | Steele         | 2    | 0      | 0    | Ő      |
| gqq            | 17   |        |        | 4      | Stevenson      | 5    | 0      | 2    | 2      |
| Drange Beach   | 4    | 0      | 0      |        | Sulligent      | 3    | 0      | 0    | 0      |
| Owens Cross Rd |      | 0      | 0      | 0      | Sumiton        | 5    | 0      | 4    | 0      |
| Oxford         | 30   | 1      | 1      | 5      | Summerdale     | 2    | 0      | 0    | 0      |
| Ozark          | 28   | 0      | 2      | 8      |                | 31   | 3      | 1    | 5      |
| Parrish        | 2    | 0      | 0      | 0      | Sylacauga      |      | 0      | 0    | 1      |
| Pelham         | 29   | 1      | 3      | 2      | Sylvania       | 2    |        |      | 7      |
| Pell City      | 17   | 1      | 3      | 3      | Talladega      | 37   | 4      | 5    |        |
| Pennington     | 1    | 0      | 0      | 0      | Tallassee      | 15   | 0      | 2    | 3      |
| Phenix City    | 44   | 10     | 3      | 14     | Tarrant City   | 15   | 2      | 2    | 3      |
| Phil Campbell  | 4    | 0      | 0      | 0      | Thomaston      | 1    | 0      | 0    | 0      |
| Pickensville   | 4    | 0      | 1      | 3      | Thomasville    | 9    | 0      | 0    | 4      |
| Piedmont       | 11   | 0      | 0      | 3      | Thorsby        | 2    | 0      | 0    | 0      |
| Pinckard       | 1    | 0      | 0      | 0      | Town Creek     | 4    | 0      | 1    | 2      |
| Pine Hill      | 2    | 0      | 0      | 0      | Triana         | 1    | 0      | 3    | 0      |
| Pisgah         | 1    | 0      | 0      | 1      | Trinity        | 2    | 0      | 0    | 0      |
| Pleasant Grove | 8    | 1      | 3      | 1      | Troy           | 35   | 1      | 5    | 7      |
| Powell's Cross |      |        |        |        | Trussville     | 11   | 0      | 3    | 1      |
| Roads          | 1    | 0      | 0      | 4      | Tuscaloosa     | 144  | 13     | 14   | 38     |
| Prattville     | 33   | 4      | 4      | 6      | Tuscumbia      | 16   | 0      | 0    | 4      |
| Priceville     | 4    | 0      | 0      | 0      | Tuskegee       | 32   | 4      | 1    | 8      |
| Prichard       | 37   | 4      | 1      | 10     | Union Springs  | 14   | 1      | 0    | 0      |
| Ragland        | 4    | 0      | 1      | 2      | Uniontown      | 4    | 0      | 0    | 1      |
| Rainbow City   | 12   | 1      | 1      | 3      | Valley         | 15   | 1      | 0    | 5      |
| Rainsville     | 8    | 0      | 4      | 1      | Valley Head    | 2    | 0      | 0    | 0      |
| Ranburne       | 3    | 0      | 0      | 1      | Vance          | 1    | 0      | 0    | 0      |
| Red Bay        | 8    | 0      | 4      | 1      | Vernon         | 3    | 0      | 0    | 0      |
| Red Level      | 1    | 0      | 0      | 0      | Vestavia Hills | 30   | 1      | 0    | 1      |
| Reform         | 3    | õ      | 0      | 0      | Vincent        | 2    | 0      | 0    | 0      |
| Riverside      | 3    | 0      | Ő      | Ő      | Wadley         | 3    | 0      | Õ    | 2      |
| Roanoke        | 13   | 1      | 0      | 2      | Walnut Grove   | ĩ    | 0      | 0    | ō      |
| Robertsdale    | 5    | 0      | 2      | 3      | Warrior        | 5    | 1      | 1    | 3      |
| Rockford       | 2    | 0      | õ      | 1      | Weaver         | 6    | Ō      | ō    | 1      |
|                | 2    | 0      | 2      | 1      | Wedowee        | 3    | Ő      | õ    | Ō      |
| Rogersville    | 17   |        | 1      | 4      | West Blocton   | 2    | 0      | 0    | 0      |
| Russellville   |      | 0      | 3      | 1      | Weston         | 1    | 0      | 0    | 1      |
| Samson         | 5    | 0      |        | 4      |                | 11   | 1      | ı    | 3      |
| Saraland       | 18   | 0      | 1      |        | Wetumpka       |      | 0      | 0    | 0      |
| Sardis         | 3    | 0      | 2      | 2      | White Hall     | 1    |        |      |        |
| Satsuma        | 8    | 0      | 1      | 3      | Wilmer         | 4    | 4      | 0    | 2      |
| Scottsboro     | 26   | 0      | 7      | 2      | Wilsonville    | 2    | 0      | 0    | 1      |
| Section        | 1    | 0      | 1      | 0      | Wilton         | 1    | 0      | 0    | 1      |
| Selma          | 54   | 2      | 5      | 14     | Winfield       | 6    | 0      | 0    | 1      |
| Sheffield      | 24   | 1      | 2      | 2      | Woodville      | 1    | 0      | 0    | 0      |
| Silas          | 1    | 0      | 0      | 0      | York           | 5    | 0      | 4    | 0      |
| Sipsey         | 2    | 0      | 0      | 1      |                |      |        |      |        |
| Slocomb        | 4    | 0      | 0      | 0      |                |      |        |      |        |
| Snead          | 3    | 0      | 0      | 0      |                |      |        |      |        |
| Somerville     | 2    | 0      | 0      | 0      |                |      |        |      |        |
| Southside      | 4    | 0      | 2      | 2      |                |      |        |      |        |
| Springville    | 4    | 0      | 0      | 0      |                |      |        |      |        |

| SHERIFF'S  | S        | WORN             | CIV              | ILIAN   |
|------------|----------|------------------|------------------|---|
| DEPARTMENT | Male     | Female           | Male             | Female  |
|            |          |                  | 0                | •   |
| Autauga    | 19       | 1                | 0                | 0   |
| Baldwin    | 36 ·     | 2                | 25               | 30  |
| Barbour    | 8        | 0                | 3                | 2   |
| Bibb       | 5        | 0                | 3<br>5<br>4      | 1<br>2  |
| Blount     | 14       | 1                | 4                | 2   |
| Bullock    | 4        | 0                | 1                | 4   |
| Butler     | 5        | 0                | 0                | 1<br>8<br>2<br>3                                    |
| Calhoun    | 23       | 1                | 17               | 8   |
| Chambers   | 14       | 0                | 9<br>3<br>5      | 2   |
| Cherokee   | 8        | 0                | 3                | 3   |
| Chilton    | 10       | 0                | 5                | 6   |
| Choctaw    | 5        | 0                | 6                | 1   |
| Clarke     | 9        | 0                | 4                | 1   |
| Clay       | 4        | 0                | 4                | 3   |
| Cleburne   | 5        | 1                | 3                | 0   |
| Coffee     | 8        | 0                | 6                | 7<br>5<br>2<br>3<br>2<br>5<br>1<br>2<br>2<br>5<br>6 |
| Colbert    | 19       | 0                | 7                | 5   |
| Conecuh    | 7        | 0                | 2                | 5   |
| Coosa      | 5        | 0                | 2                | 2   |
| Covington  | 10       | 0                | 7<br>2<br>2<br>6 | 3   |
| Crenshaw   | 5        | 0                | 3                | 2   |
| Cullman    | 44       | 1                | õ                | 5   |
|            | 10       | i                | 4                | ĩ   |
| Dale       |          | 2                | 2                | 2   |
| Dallas     | 31       | 4                | 2<br>9           | 2   |
| DeKalb     | 14       | 0<br>1<br>2<br>4 | 4                | E   |
| Elmore     | 13       | 1                |                  | 5   |
| Escambia   | 12<br>25 | 2                | 6                | 8   |
| Etowah     | 25       |                  | 11               |   |
| Fayette    | 7        | 0                | 3                | 1   |
| Franklin   | 8        | 0                | 4                | 0   |
| Geneva     | 5        | 0                | 5                | 6<br>3<br>3<br>1                                    |
| Greene     | 4        | 0                | 4                | 3   |
| Hale       | 5<br>5   | 0                | 2<br>3           | 3   |
| Henry      | 5        | 0                |                  | 1   |
| Houston    | 33       | 2                | 34               | 27  |
| Jackson    | 20       | 0                | 5                | 8   |
| Jefferson  | 335      | 57               | 42               | 63  |
| Lamar      | 6        | 0                | 5                | 6   |
| Lauderdale | 23       | 0                | 8                | 8   |
| Lawrence   | 12       | 1                | 5                | 6   |
| Lee        | 24       | 2<br>1           | 15               | 15  |
| Limestone  | 15       | 1                | 5<br>1           | 6   |
| Lowndes    | 3        | 1                | 1                | 7   |
| Macon      | 4        | 1                | 6                | 4   |
| Madison    | 63       | 4                | 6<br>1           | 21  |
| Marengo    | 7        | 0                | 4<br>5           | 3<br>4  |
| Marion     | 7        | 0                | 5                |   |
| Marshall   | 21       | 1                | 6                | 8   |
| Mobile     | 126      | 5                | 37               | 68  |
| Monroe     | 11       | 0                | 5                | 6   |
| Montgomery | 104      | 41               | 3                | 20  |
| Morgan     | 28       | 4                | 12               | 10  |
| norgan     | 20       |                  |                  |   |

| SHERIFF'S  | S    | WORN   | CIVILIAN |        |  |
|------------|------|--------|----------|--------|--|
| DEPARTMENT | Male | Female | Male     | Female |  |
| Perry      | 4    | 0      | 4        | 1      |  |
| Pickens    | 5    | 0      | 3        | 3      |  |
| Pike       | 7    | 0      | 0        | 2      |  |
| Randolph   | 7    | 0      | 7        | 0      |  |
| Russell    | 16   | 0      | 26       | 9      |  |
| Shelby     | 46   | 0      | 6        | 12     |  |
| St. Clair  | 16   | 1      | 2        | 4      |  |
| Sumter     | 5    | 0      | 0        | 1      |  |
| Talladega  | 22   | 0      | 10       | 15     |  |
| Tallapoosa | 12   | 1      | 7        | 2      |  |
| Tuscaloosa | 62   | 7      | 11       | 11     |  |
| Walker     | 18   | 0      | 12       | , 6    |  |
| Washington | 6    | 0      | 2        | 4      |  |
| Wilcox     | 5    | 0      | 2        | 5      |  |
| Winston    | 8    | 1      | 2        | 3      |  |

|                           | S    | WORN   | CIVILIAN |        |  |
|---------------------------|------|--------|----------|--------|--|
| UNIVERSITY                | Male | Female | Male     | Female |  |
| ASU                       | 17   | 2      | 0        | 1      |  |
| AUM                       | 9    | 1      | 1        | 3      |  |
| Auburn                    | 22   | 0      | 8        | 10     |  |
| Jacksonville              |      |        |          |        |  |
| State                     | 12   | 2      | 0        | 1      |  |
| Livingston                | 4    | 0      | 0        | 3      |  |
| Montevallo                | 7    | 1      | 3        | 4      |  |
| Troy State                | 7    | 0      | 0        | 1      |  |
| UAB                       | 38   | 4      | 30       | 19     |  |
| UAH                       | 9    | 1      | 2        | 1      |  |
| University                |      |        |          |        |  |
| of Alabama                | 25   | 2      | 4        | 9      |  |
| University<br>of South AL | 16   | 0      | 5        | 3      |  |

# OFFICERS KILLED OR ASSAULTED

#### Killed

In 1988, three law enforcement officers were killed in accidents in the line of duty in Alabama.

| May 9, 1988 -        | A Dale County deputy was killed<br>in a helicopter crash. |
|----------------------|---|
| May 12, 1988 -       | A Florence police officer was struck by a vehicle.        |
| September 17, 1988 - | A Jefferson County deputy was accidentally killed.        |

#### Assaulted

In 1988, 322 law enforcement officers were assaulted in the line of duty. Ninety-seven, or 30%, received serious injuries. The remainder received minimal or no injuries.

Hands, fists or feet were used in 253 assaults or 79% of the incidents. Firearms were used in 31 cases for 10%.

Disturbance calls were the most dangerous police activity, resulting in 34% of the assaults. The next most dangerous activity was attempting to arrest a suspect for 20% of the assaults.

Ninety-two percent of the assaults on police officers were cleared.

## SERIOUSNESS OF ASSAULT

| Seriousness      | Firearm | Cutting<br>Instrument | Other<br>Weapon | Hands, Fist<br>Feet, etc. |
|------------------|---------|-----------------------|-----------------|---------------------------|
| With Injury      | 8       | 3                     | 12              | 74                        |
| % of Weapon Type | 2%      | 1%                    | 4%              | 23%                       |
| Without Injury   | 23      | 3                     | 20              | 179                       |
| % of Weapon Type | 7%      | 18                    | 6%              | 56%                       |
| TOTAL            | 31      | 6                     | 32              | 253                       |
| % TOTAL ASSAULTS | 10%     | 2%                    | 10%             | 78%                       |

Disturbance calls proved to be the most dangerous activity for law enforcement officers, resulting in 34% of the assaults.

## ASSAULTS Activities by Weapon Type

|  |          | Cutting     | Other   | Personal | & Assaults    |
|--|----------|-------------|---------|----------|---------------|
| Type of Activity   | Firearms | Instruments | Weapons | Weapons  | (by Activity) |
| Disturbances   | 10       | 3           | 8       | 88       | 34%           |
| Burglaries   | 0        | 0           | 1       | 1        | 18            |
| Robberies  | 4        | 2           | 0       | 1        | 2%            |
| Attempt Other<br>Arrests   | 3        | 0           | 7       | 56       | 20%           |
| Civil Disorders  | 1        | 0           | 1       | 4        | 2%            |
| Handling/Trans-<br>porting/Custody<br>of Prisoners<br>Investigating Sus- | 0        | 1           | 4       | 31       | 118           |
| picious Persons/<br>Circumstances  | 6        | 0           | 3       | 12       | 78            |
| Ambush   | 3        | 0           | 0       | 0        | 18            |
| Mentally Deranged  | 2        | 0           | 0       | 8        | 38            |
| Traffic  | 1        | 0           | 5       | 27       | 10%           |
| All Other  | 1        | 0           | 3       | 25       | 9%            |
| TOTAL  | 31       | 6           | 32      | 253      | 100%          |
| % Weapon Type  | 10%      | 2%          | 10%     | 78%      |               |

Vehicles assisted had the greatest number of assaults on police officers with 103 for 32%.

|   | 2-Man   | 1-Man  | Vehicle  | Det/Spec | Assignment | Ot    | her         |
|---|---------|--------|----------|----------|------------|-------|-------------|
|   | Vehicle | Alone  | Assisted | Alone    | Assisted   | Alone | Assisted    |
| Disturbances  | 34      | 27     | 36       | 0        | 3          | 2     | 7           |
| Burglaries  | 05      | 1<br>2 | 1        | 0        | 0          | 0     | 0           |
| Robberies   | 5       | 2      | 0        | 0        | 0          | 0     | 0           |
| Attempting  |         |        |          |          |            |       | ,           |
| Other Arrests   | 13      | 17     | 28       | 0        | 2          | 2     | 4           |
| Civil Disorder  | 4       | 1      | 0        | 0        | 2<br>1     | 0     | 0           |
| Handling/Trans-<br>porting/Custody                      |         |        |          |          |            |       |             |
| of Prisoners<br>Investigating<br>Suspicious<br>Persons/ | 3       | 3      | 10       | 0        | 0          | 6     | 14          |
| Circumstances   | 5       | 9      | 5        | 1        | 1          | 0     | 0           |
| Ambush  | 5<br>2  | 9<br>0 | 5<br>1   | 1<br>0   | õ          | Ő     | 0           |
| Mentally  |         |        |          |          | U          | v     | U           |
| Deranged  | 5       | 0      | 3        | 0        | 0          | 0     | 2           |
| Traffic   | 63      | 12     | 14       |          | Ő          | 0     | 1           |
| All Other   | 3       | 3      | 14<br>5  | 0<br>1   | 4          | 8     | 2<br>1<br>5 |
| TOTAL   | 80      | 75     | 103      | 2        | 11         | 18    | 33          |
| % of Assignment<br>Type                                 | 25%     | 23%    | 32%      | 18       | 38         | 68    | 10%         |

### ASSAULTS Type of Assignment

A total of 297 assaults were cleared for a 92% clearance rate.

| Activity   | Assaults | Clearances | Clearance Rate |
|--|----------|------------|----------------|
| Disturbances   | 109      | 103        | 94%            |
| Burglaries   | 2        | 2          | 100%           |
| Robberies  | 7        | 7          | 100%           |
| Attempting Other Arrests                                   | 66       | 64         | 978            |
| Civil Disorder   | 6        | 5          | 83%            |
| Handling/Transporting Prisoner<br>Investigating Suspicious | 36       | 33         | 92%            |
| Persons Circumstances                                      | 21       | 16         | 76%            |
| Ambush   | 3        | 0          |                |
| Mentally Deranged  | 10       | 8          | 80%            |
| Traffic  | 33       | 30         | 918            |
| All Other  | 29       | 29         | 1.00%          |
| Total  | 322      | 297        | 928            |

## ASSAULTS Clearances by Activity Type

Forty-five percent of the law enforcement officers who were assaulted were assaulted between the hours of 10:00 p.m. and 2:00 a.m.

### ASSAULTS

|      | 12-2 | (웅)   | 2-4 | (원)  | 4-6 (%)  | 6-8 | (%)   | 8-1 | 0 (%) | 10-1 | .2 (%) |
|------|------|-------|-----|------|----------|-----|-------|-----|-------|------|--------|
| a.m. | 50   | (16%) | 29  | (9%) | 11 (3%)  | 9   | (3%)  | 14  | (5%)  | 11   | (3%)   |
| p.m. | 20   | (6%)  | 19  | (6%) | 33 (10%) | 32  | (10%) | 42  | (13%) | 52   | (16%)  |

## Time-of-Day

| se are preliminary statis<br>led in the U.S. in 1988.<br>orting Unit, February 15, | (Source: F     | BI - Uniform Crim |
|--|----------------|-------------------|
| Region   | Number         | 8                 |
| Northeast  | 7              | 98                |
| South  | 35             | 45%               |
| Midwest  | 12             | 16%               |
| West   | 23             | 30%               |
|  | 77             | 100%              |
| Type of Weapon   | Number         | 8                 |
| Handgun  | 61             | 79%               |
| Rifle  | 12             | 16%               |
| Shotgun  | 2              | 38                |
| Vehicle  | 1              | 1%<br>1%          |
| Beaten   | $\frac{1}{77}$ | 100%              |
| Location   | Number         | 8                 |
| Head-front   | 32             | 428               |
| Head-back  | 5              | 68                |
| Torso-front  | 32             | 428               |
| Torso-back   | 4              | 5%                |
| Waist  | 2<br>1         | 38                |
| Front  |                | 1%                |
| Rear   | $\frac{1}{77}$ | <u>18</u><br>100% |
| Distance   | Number         | 육                 |
| 0 - 5'   | 48             | 64%               |
| 6 - 10'  | 9              | 12%               |
| 11 - 20'   | 11             | 15%               |
| 21 - 50'   | 5              | 78                |
| Over 50'   | 2              | 28                |
|  | 75*            | 100%              |
| Circumstances  | Number         | 8                 |
| Disturbance  | 7              | 98<br>48          |
| Burglary   | 3              | 48                |
| Robbery<br>Drug-related  | 13             | 178               |
| Other arrests  | 11             | 148               |
| Handling Prisoners   | 2              | 38                |
| Investigating suspicious<br>persons/circumstances                                  | 21             | 278               |
| Ambush   | 6              | 88                |
| Mentally deranged offende  |                | 1%                |
| Marking traffic stops  | 7              | 9%                |
|  | 77             | 100%              |
| Other statistics   |                |                   |
| Killed with own weapon   | 14             |                   |
| Wearing body armor   | 20             |                   |

\*Two officers not included: one killed by a vehicle and one beaten to death.

# APPENDIX A

Appendix A contains a 1988 Crime by County Report. This report gives a breakdown of the seven index offenses by agency with composite county totals and rates.

÷.

| AU    | LARC    | BURG    | ASSLT   | ROBB   | RAPE  | HOMI   | INDEX   | ULATION | NAME POP          | ORI    |
|-------|---------|---------|---------|--------|-------|--------|---------|---------|-------------------|--------|
| ***** | ******* | ******* | ******* | *****  | ***** | ****** | ******* | ******  | *********         | ****** |
| 4     | 2816    | 1968    | 943     | 127    | 48    | 13     | 6404    | 161113  | JEFFERSON COUNTY  | AL0100 |
| 1     | 1541    | 751     | 222     | 125    | 18    | 11     | 2829    | 32395   |                   |        |
| 29    | 13235   | 6783    | 1789    | 1292   | 246   | 92     |         |         | BESSEMER          | AL0101 |
|       | 268     | 80      | 1/85    | 3      | 240   | 92     | 26397   | 283237  | BIRMINGHAM        | AL0102 |
| 1     | 662     | 238     | 121     | 75     |       |        | 380     | 20490   | MOUNTAIN BROOK    | AL0103 |
|       | 172     | 238     |         |        | 10    | 3      | 1245    | 13027   | FAIRFIELD         | AL0104 |
|       | 281     |         | 6       | 4      | 2     | 0      | 262     | 9194    | GARDENDALE        | AL0105 |
|       |         | 58      | 21      | 10     | 4     | 0      | 401     | 9628    | LEEDS             | AL0106 |
|       | 295     | 61      | 13      | 22     | 0     | 1      | 454     | 6169    | MIDFIELD          | AL0107 |
|       | 307     | 121     | 29      | 18     | 2     | 2      | 518     | 8213    | TARRANT CITY      | AL010B |
|       | 327     | 126     | 12      | 11     | 2     | 0      | 499     | 17497   | VESTAVIA HILL     | AL0109 |
| 1     | 1381    | 382     | 116     | 58     | 9     | 0      | 2107    | 22251   | HOMEWOOD          | AL0110 |
|       | 108     | 51      | 15      | 8      | 0     | 0      | 204     | 6220    | FULTONDALE        | ALO111 |
| 1     | 1039    | 266     | 33      | 27     | 4     | 0      | 1509    | 30493   | HOOVER            | AL0112 |
|       | 252     | 97      | 17      | 9      | 2     | 0      | 415     | 9638    | IRONDALE          | ALO113 |
|       | 114     | 20      | 14      | 1      | 0     | 0      | 154     | 7656    | PLEASANT GROVE    | ALO114 |
|       | 61      | 17      | 18      | з      | 0     | 0      | 107     | 2660    | GRAYSVILLE        | AL0116 |
|       | 1       | 0       | 0       | 0      | 0     | 0      | 1       | 0       | BRIGHTON          | ALO118 |
|       | 343     | 144     | 37      | 16     | 0     | 0      | 559     | 16748   | HUEYTOWN          | AL0119 |
|       | 2       | 3       | 0       | 0      | õ     | õ      | 6       | 0       | LIPSCOMB          | ALO120 |
|       | 94      | 33      | 8       | 2      | 1     | õ      | 142     | 4359    | TRUSSVILLE        | AL0120 |
|       | 83      | 24      | 35      | 2      | Ó     | õ      | 153     | 4774    | ADAMSVILLE        |        |
|       | 47      | 10      | 9       | õ      | õ     | õ      | 73      | 3874    |                   | ALO122 |
|       | 17      | 5       | 5       | õ      | 0     | ŏ      | 27      | 0       | WARRIOR           | ALO123 |
|       | 0       | 6       | õ       | 1      | 0     | 0      |         |         | MORRIS            | ALO126 |
|       | 0       | 0       | 0       | 1      | 0     | 0      | 8       | 1032    | KIMBERLY          | AL0129 |
| 43    | 23446   | 11295   | 3478    | 1011   |       | 100    |         |         | JEFFERSON COUNTY  |        |
| 648   | 3495.90 | 1684.10 |         | 1814   | 348   | 122    | 44854   | 670668  | GRAND TOTAL       |        |
| 040   | 3495.50 | 1684.10 | 518.60  | 270.50 | 51.90 | 18.20  | 6688.00 |         | PER/100,000       |        |
|       | 995     | 575     | 202     | 36     | 14    | 6      | 1914    | 109532  | MOBILE COUNTY     | AL0200 |
| 9     | 8167    | 9872    | 2367    | 954    | 131   | 40     | 22511   | 211206  | MOBILE            | AL0201 |
|       | 1287    | 1199    | 526     | 176    | 34    | 4      | 3423    | 40337   | PRICHARD          | AL0202 |
|       | 44      | 48      | 3       | 1      | 0     | 0      | 99      | 3325    | CITRONELLE        | AL0202 |
|       | 451     | 131     | 21      | 12     | 3     | 1      | 625     | 10619   | SARALAND          | AL0204 |
|       | 156     | 60      | 64      | 1      | õ     | ò      | 297     | 2254    | -                 |        |
|       | 151     | 38      | 6       | 2      | 1     | 0      |         |         | BAYOU LA BATRE    | AL0206 |
|       | 5       | 4       | 5       | 0      | ò     | 0      | 202     | 4499    | SATSUMA           | AL0207 |
|       | 3       | 8       | 0       |        |       | -      | 14      | 1091    | MOUNT VERNON      | AL0208 |
|       | 47      | 30      | -       | 0      | 0     | 0      | 11      | 0       | WILMER            | AL0209 |
|       | 102     |         | 1       | 2      | 0     | 0      | 82      | 2193    | CREOLA            | AL0212 |
|       | 102     | 17      | 2       | 1      | 0     | 0      | 126     | 0       | NODILE CONNEY     | AL0214 |
| 1     | 11408   | 11982   | 3197    | 4405   | 100   |        | 00004   |         | MOBILE COUNTY     |        |
| 337   | 2962.70 | 3111.80 |         | 1185   | 183   | 51     | 29304   | 385056  | GRAND TOTAL       |        |
| 337   | 2902.70 | 3111.80 | 830.30  | 307.70 | 47.50 | 13.20  | 7610.30 |         | PER/100,000       |        |
|       | 339     | 242     | 75      | 10     | 6     | 2      | 700     | 21128   | MONTGOMERY COUNTY | AL0300 |
| 3     | 7241    | 2340    | 181     | 191    | 59    | 25     | 10625   | 194460  | MONTGOMERY        | AL0301 |
|       | 65      | 5       | 0       | 0      | 0     | 0      | 7.4     | 0       | AUM               | AL0307 |
|       | 5       | 1       | 0       | 0      | o     | õ      | 6       | õ       | ST CAPITOL POLICE | AL0313 |
|       |         |         | -       | ~      | 0     | v      | U       | U       | MONTGOMERY COUNTY | ALUGIO |
| 1.13  | 7650    | 2588    | 256     | 201    | 65    | 27     | 11405   | 215588  | GRAND TOTAL       |        |
| 286   | 3548.40 | 1200.40 | 118.70  | 93.20  | 30.20 | 12.50  | 5290.20 |         | PER/100,000       |        |

| ******             | *******                         | DPULATION<br>******** | INDEX<br>******** | HOMI<br>******* | RAPE  | ROBB<br>******* | ASSLT        | BURG<br>******* | LARC   | AUT<br>****** |
|--------------------|---------------------------------|-----------------------|-------------------|-----------------|-------|-----------------|--------------|-----------------|--|---------------|
| AL0400             | AUTAUGA COUNTY                  | 14400                 | 100               |                 |       | -               | 10           |                 |  |               |
|                    |                                 | 14430                 | 168               | 0               | 4     | 7               | 10           | 15              | 68   |               |
| AL0401             | PRATTVILLE<br>AUTAUGA COUNTY    | 21047                 | 1081              | 0               | 3     | 24              | 158          | 195             | 649  | 5             |
|                    | GRAND TOTAL                     | 35477                 | 1249              | 0               | 7     | 31              | 168          | 270             | 717  | 5             |
|                    | PER/100,000                     |                       | 3520.60           | .00             | 19.70 | 87.40           | 473.50       | 761.10          | 2021.00  | 157.8         |
| AL0500             | BALDWIN COUNTY                  | 63115                 | 1060              | 2               | 8     | 14              | 114          | 381             | 494  | 4             |
| AL0501             | BAY MINETTE                     | 8066                  | 140               | 2               | 0     | 3               | 3            | 27              | 97   |               |
| AL0502             | FAIRHOPE                        | 8295                  | 376               | 0               | 4     | 4               | 14           | 100             | 231  | 2             |
| AL0503             | FOLEY                           | 4786                  | 285               | õ               | 1     | 3               | 34           | 88              | 150  | 2             |
| AL0504             | GULF SHORES                     | 2522                  | 452               | 0               | ò     | 1               | 6            | 7.77            |  |               |
| AL0505             | ROBERTSDALE                     |                       |                   |                 |       |                 |              | 99              | 332  | 1             |
|                    |                                 | 2544                  | 96                | 0               | 0     | 0               | 10           | 39              | 40   |               |
| AL0508             | DAPHNE                          | 4340                  | 524               | 0               | 1     | 6               | 4            | 116             | 369  | 2             |
| AL0512             | ORANGE BEACH<br>BALDWIN COUNTY  | 1474                  | 298               | 0               | 1     | 0               | 5            | 80              | 201  | 1             |
|                    | GRAND TOTAL                     | 95142                 | 3231              | 4               | 15    | 31              | 190          | 930             | 1914   | 14            |
|                    | PER/100,000                     |                       | 3396.00           | 4.20            | 15.80 | 32.60           | 199.70       | 977.50          | 2011.70  | 154.5         |
| AL0600             | BARBOUR COUNTY                  | 12988                 | 92                | 1               | 2     | 0               | 14           | 45              | 30   |               |
| AL0601             | EUFAULA<br>BARBOUR COUNTY       | 12988                 | 515               | 1               | 3     | 7               | 75           | 92              | 325  | 1             |
|                    | GRAND TOTAL                     | 25976                 | 607               | 2               | -     | -               |              | 100             | 100  |               |
|                    |                                 | 23970                 |                   |                 | 5     | 7               | 89           | 137             | 355  | 1             |
|                    | PER/100,000                     |                       | 2336.80           | 7.70            | 19.20 | 26.90           | 342.60       | 527.40          | 1366.60  | 46.2          |
| AL0701             | CENTREVILLE<br>BIBB COUNTY      | 2548                  | 7                 | 0               | 0     | 0               | 1            | 2               | 4  | 19            |
|                    | GRAND TOTAL                     | 2548                  | 7                 | 0               | 0     | 0               | 1            | 2               | 4  |               |
|                    | PER/100,000                     |                       | 274.70            | .00             | .00   | .00             | 39.20        | 78.50           | 157.00   | .0            |
| AL0800             | BLOUNT COUNTY                   | 31805                 | 462               | 1               | 2     | 6               | 40           | 201             | 179  | 3             |
| AL0801             | ONEONTA                         | 4967                  | 152               | 0               | 1     | 0               | 32           | 13              | 97   |               |
| AL0802             | BLOUNTSVILLE                    | 1660                  | 28                | 0               | 1     | õ               | 2            | 8               | 10   |               |
| AL0804             | SNEAD<br>BLOUNT COUNTY          | 784                   | 5                 | õ               | ò     | õ               | õ            | 3               | 1  |               |
|                    | GRAND TOTAL                     | 39216                 | 647               | 1               | 4     | ~               |              | 0.05            |  | -             |
|                    | PER/100,000                     | 35210                 | 1649.80           | 2.50            | 10.20 | 6<br>15.30      | 74<br>188.70 | 225<br>573.70   | 287<br>731.80  | 50<br>127.50  |
| AL0901             | UNION SPRINGS<br>BULLOCK COUNTY | 4339                  | 235               | 0               | 0     | 1               | 1            | 133             | 100  | c             |
|                    | GRAND TOTAL                     | 4339                  | 005               |                 | -     | 4               |              |                 | 100 million (100 m |               |
|                    |                                 | 4339                  | 235               | 0               | 0     | 1               | 1            | 133             | 100  | (             |
|                    | PER/100,000                     |                       | 5416.00           | .00             | .00   | 23.00           | 23.00        | 3065.20         | 2304.70  | . 00          |
| AL 1000<br>AL 1001 | BUTLER COUNTY                   | 12437                 | 71                | 2               | 0     | 0               | 0            | 5               | 61   | 3             |
| AL 1001            | GREENVILLE<br>BUTLER COUNTY     | 8372                  | 637               | 4               | 2     | 9               | 145          | 126             | 333  | 18            |
|                    | GRAND TOTAL                     | 20809                 | 708               | 6               | 2     | 9               | 145          | 131             | 394  | 21            |
|                    | PER/100,000                     | 1.000                 | 3402.40           | 28.80           | 9.60  | 43.30           | 696.80       | 629.50          | 1893.40  | 100.90        |
| AL1100             | CALHOUN COUNTY                  | 65634                 | 454               | 0               | 6     | 5               | 67           | 152             | 191  | 33            |
| AL1101             | ANNISTON                        | 29350                 | 3521              | 7               | 33    | 115             | 441          | 879             | 1886   | 160           |

|                   | *************************************** | POPULATION  | INDEX   | HOMI  | RAPE  | ROBB   | ASSLT  | BURG    | LARC     | AUTO      |
|-------------------|---|---|---------|-------|-------|--------|--------|---------|----------|-----------|
| ORI               | NAME<br>***********************         | the second se |         |       |       |        |        |         | ******** | ******    |
| ********          | *************************************** |   |         |       |       |        |        |         |          |           |
| AL1102            | JACKSONVILLE                            | 9793  | 444     | 0     | 1     | 6      | 41     | 79      | 304      | 1:        |
| AL1102<br>AL1103  | PIEDMONT                                | 5536  | 218     | 2     | Ó     | 2      | 33     | 37      | 119      | 2         |
| AL1103            | WEAVER                                  | 2928  | 112     | 0     | õ     | õ      | 19     | 26      | 59       | 1         |
| AL1104            | OXFORD                                  | 10472   | 630     | õ     | Ť     | 9      | 86     | 122     | 370      | 4:        |
| AL 1105           | JAX STATE U.                            | 0472  | 150     | o     | 0     | 1      | 13     | 10      | 126      | (         |
| ALTIUS            | CALHOUN COUNTY                          | 0   |         | •     |       |        |        |         |          |           |
|                   | GRAND TOTAL                             | 123713  | 5529    | 9     | 41    | 138    | 700    | 1305    | 3055     | 28        |
|                   | PER/100.000                             |   | 4469.20 | 7.30  | 33.10 | 111.50 | 565.80 | 1054.90 | 2469.40  | 227.10    |
|                   |   |   |         |       |       |        |        |         |          | - ° 6     |
| AL 1200           | CHAMBERS COUNTY                         | 19569   | 71      | 1     | 1     | 0      | 14     | 33      | 19       |           |
| AL1201            | LAFAYETTE                               | 3428  | 189     | 2     | 1     | 1      | 49     | 25      | 109      |           |
| AL 1202           | LANETT                                  | 7975  | 167     | 0     | 0     | 5      | 39     | 40      | 82       |           |
| AL1204            | VALLEY                                  | 9154  | 393     | 1     | 3     | 8      | 30     | 77      | 264      | 10        |
|                   | CHAMBERS COUNTY                         | Y   |         |       |       |        |        |         |          |           |
|                   | GRAND TOTAL                             | 40126   | 820     | 4     | 5     | 14     | 132    | 175     | 474      | 1         |
|                   | PER/100,000                             |   | 2043.60 | 10.00 | 12.50 | 34.90  | 329.00 | 436.10  | 1181.30  | 39.9      |
| the second second |   |   |         |       |       | -      | 15     | 144     | 130      | 2         |
| AL1300            | CHEROKEE COUNTY                         | 16374   | 316     | 2     | 1     | 3      |        | 31      | 53       | 2         |
| AL1301            | CENTRE                                  | 2270  | 99      | 0     | 0     | 1      | 6      | 31      | 9        |           |
| AL1302            | CEDAR BLUFF<br>CHEROKEE COUNT           | 1166<br>Y   | 16      | 0     |       |        | 1 C.   |         |          |           |
|                   | GRAND TOTAL                             | 19810   | 431     | 2     | 1.    | 4      | 24     | 179     | 192      | 2         |
|                   | PER/100,000                             |   | 2175.70 | 10.10 | 5.00  | 20.20  | 121.20 | 903.60  | 969.20   | 146.4     |
|                   | OUT TOU COUNTY                          | 20039   | 356     | 0     | 2     | 4      | 8      | 164     | 148      | 3         |
| AL1400            | CHILTON COUNTY                          | 7678  | 285     | 0     | 1     | 6      | 49     | 72      | 144      | 1         |
| AL 1401           | CLANTON                                 | 900   | 200     | 0     | Ó     | 0      | 0      | 0       | 1        |           |
| AL 1402           | MAPLESVILLE<br>JEMISON                  | 1891  | 24      | 0     | 0     | 0      | 1      | 12      | 9        |           |
| AL 1403           | THORSBY                                 | 1633  | 6       | Ő     | 0     | 0      | 1      | 2       | 3        |           |
| AL1404            | CHILTON COUNTY                          | 1000  | 0       | 0     | U     | •      |        |         |          |           |
|                   | GRAND TOTAL                             | 32141   | 672     | 0     | 3     | 10     | 59     | 250     | 305      | 4         |
|                   | PER/100.000                             | 52141   | 2090.80 | .00   | 9.30  | 31.10  | 183.60 | 777.80  | 948.90   | 140.0     |
|                   | 120,100,000                             |   | 2030.00 |       |       |        |        |         |          |           |
| AL 1500           | CHOCTAW COUNTY                          | 15362   | 134     | 0     | 2     | 1      | 6      | 56      | 61       |           |
|                   | CHOCTAW COUNTY                          | 10000   |         |       |       |        | 6      | 56      | 61       |           |
|                   | GRAND TOTAL                             | 15362   | 134     | 0     | 2     | 6.50   | 39.10  | 364.50  | 397.10   | 52.1      |
|                   | PER/100,000                             |   | 872.30  | .00   | 13.00 | 6.50   | 39.10  | 364.50  | 357.10   | 52.1      |
| AL 1601           | JACKSON                                 | 6194  | 221     | 1     | 2     | 1      | 35     | 50      | 124      |           |
| AL 1601           | THOMASVILLE                             | 0154  | 12      | 0     | 0     | 0      | 1      | 2       | 8        |           |
| AL 1002           | CLARKE COUTNY                           | U   | 12      | 5     | 5     | 5      |        |         |          |           |
|                   | GRAND TOTAL                             | 6194  | 233     | 1     | 2     | 1      | 36     | 52      | 132      |           |
|                   | PER/100,000                             | ,   | 3761.70 | 16.10 | 32.30 | 16.10  | 581.20 | 839.50  | 2131.10  | 145.3     |
| AL1701            | ASHLAND                                 | 1844  | 21      | 0     | 0     | 0      | 1      | 3       | 15       |           |
|                   | CLAY COUNTY                             |   |         |       |       |        |        |         | 100      |           |
|                   | GRAND TOTAL                             | 1844  | 21      | 0     | 0     | 0      | 1      | 3       | 15       | and a lot |
|                   | PER/100,000                             |   | 1138.80 | .00   | .00   | .00    | 54.20  | 162.70  | 813.40   | 108.5     |
| AL1800            | CLEBURNE COUNTY                         | 10057   | 111     | 0     | 2     | 1      | 4      | 54      | 44       |           |

| DRI     | NAME             | POPULATION | INDEX   | HOMI    | RAPE  | ROBB   | ASSLT                 | BURG   | LARC    | AUTO   |
|---------|------------------|------------|---------|---------|-------|--------|-----------------------|--------|---------|--------|
| ******* | *******          |            | *****   | ******* | ***** | ****** | *****                 | *****  | *****   | ****** |
|         |                  |            |         |         |       |        |                       |        |         |        |
| AL1801  | HEFLIN           | 2981       | 25      | 0       | 0     | 1      | 0                     | 6      | 10      | 8      |
|         | CLEBURNE COUTNY  |            | 100     |         |       |        |                       |        |         |        |
|         | GRAND TOTAL      | 13038      | 136     | 0       | 2     | 2      | 4                     | 60     | 54      | 14     |
|         | PER/100,000      |            | 1043.10 | .00     | 15.30 | 15.30  | 30.70                 | 460.20 | 414.20  | 107.40 |
| L1900   | COFFEE COUNTY    | 15003      | 43      | 0       | 0     | 1      | 0                     | 16     | 20      | 6      |
| L1901   | ELBA             | 4226       | 136     | 0       | 0     | 1      | 15                    | 39     | 80      | 1      |
| L 1902  | ENTERPRISE       | 20101      | 1364    | 3       | 7     | 16     | 169                   | 239    | 892     | 38     |
| AL 1903 | NEW BROCKTON     | 1503       | 14      | 0       | 0     | 1      | 2                     | 7      | 3       | 1      |
|         | COFFEE COUNTY    |            |         |         |       |        |                       |        |         |        |
|         | GRAND TOTAL      | 40833      | 1557    | 3       | 7     | 19     | 186                   | 301    | 995     | 46     |
|         | PER/100,000      |            | 3813.10 | 7.30    | 17.10 | 46.50  | 455.50                | 737.10 | 2436.80 | 112.70 |
| L2000   | COLBERT COUNTY   | 20687      | 104     | 2       | 0     | 0      | 4                     | 40     | 54      | 4      |
| L20001  | SHEFFIELD        | 10845      | 632     | õ       | 3     | 5      | 52                    | 93     | 454     | 25     |
| L2002   | TUSCUMBIA        | 8926       | 319     | õ       | 0     | 3      | 32                    | 71     | 197     | 16     |
| L2002   |                  | 9523       | 525     | õ       | 1     | 12     | 21                    | 81     | 369     | 41     |
|         | MUSCLE SHOALS    | 1580       | 3       | 0       | ò     | 0      | - 1                   | 0      | 2       | 0      |
| L2004   | CHEROKEE         |            | 1       | 0       | 0     | 0      | 0                     | 1      | 0       | 0      |
| L2006   | COLBERT COUNTY   | 1253       |         | 0       | U     | U      | U                     |        | U       | 0      |
|         | GRAND TOTAL      | 52814      | 1584    | 2       | 4     | 20     | 110                   | 286    | 1076    | 86     |
|         | PER/100,000      |            | 2999.20 | 3.80    | 7.60  | 37.90  | 208.30                | 541.50 | 2037.30 | 162.80 |
| L2101   | EVERGREEN        | 4103       | 81      | 0       | 1     | 4      | 7                     | 23     | 42      | 4      |
| AL2101  | CONECUH COUNTY   | 4103       | 01      | 0       |       | -4     | 1                     | 25     | 42      | 4      |
|         | GRAND TOTAL      | 4103       | 81      | 0       | 1     | 4      | 7                     | 23     | 42      | 4      |
|         | PER/100,000      |            | 1974.20 | .00     | 24.40 | 97.50  | 170.60                | 560.60 | 1023.60 | 97.50  |
| 12200   | COOSA COUNTY     | 9479       | 145     | 2       | 0     | 0      | 3                     | 89     | 39      | 12     |
| L2200   | GOODWATER        | 1841       | 18      | 2       | 0     | õ      | 1                     | 4      | 11      | 0      |
| L2201   | ROCKFORD         | 0          | 1       | 0       | 0     | 0      | 0                     | 0      | 0       | 1      |
| AL2202  |                  | 0          | ,       | 0       | 0     | 0      | U                     | 0      | U       | 1      |
|         | COOSA COUNTY     | 44000      | 164     | 4       | 0     | 0      | 4                     | 93     | 50      | 13     |
|         | GRAND TOTAL      | 11320      |         |         |       |        | and the second second |        |         | 114.80 |
|         | PER/100,000      |            | 1448.80 | 35.30   | .00   | .00    | 35.30                 | 821.60 | 441.70  | 114.80 |
| L2300   | COVINGTON COUNTY | 17123      | 109     | 0       | 0     | 0      | 1                     | 45     | 60      | 3      |
| L2301   | ANDALUSIA        | 10966      | 441     | 1       | 2     | 4      | 61                    | 93     | 266     | 14     |
| L2302   | OPP              | 7074       | 214     | 0       | 1     | 2      | 23                    | 67     | 110     | 11     |
| L2303   | FLORALA          | 1830       | 22      | 0       | 0     | 0      | 0                     | 17     | 5       | 0      |
|         | COVINGTON COUNT  |            |         | A.      |       |        |                       |        | 1.00    |        |
|         | GRAND TOTAL      | 36993      | 786     | 1       | 3     | 6      | 85                    | 222    | 441     | 28     |
|         | PER/100,000      |            | 2124.70 | 2.70    | 8.10  | 16.20  | 229.80                | 600.10 | 1192.10 | 75.70  |
| L2400   | CRENSHAW COUNTY  | 10272      | 77      | 1       | 1     | 0      | 3                     | 45     | 24      | 3      |
| L2401   | LUVERNE          | 2439       | 48      | 1       | 0     | 1      | 7                     | 9      | 29      | 1      |
|         | CRENSHAW COUNTY  |            |         | -       |       |        |                       |        |         |        |
|         | GRAND TOTAL      | 12711      | 125     | 2       | 1     | 1      | 10                    | 54     | 53      | 4      |
|         | PER/100,000      |            | 983.40  | 15.70   | 7.90  | 7.90   | 78.70                 | 424.80 | 417.00  | 31.50  |
| L2500   | CULLMAN COUNTY   | 51506      | 373     | 1       | 4     | 3      | 14                    | 131    | 195     | 25     |

| AUTO   | LARC    | BURG    | ASSLT   | ROBB   | RAPE  | HOMI  | INDEX   | OPULATION | NAME                        | RI     |
|--------|---------|---------|---------|--------|---|-------|---------|-----------|-----------------------------|--------|
| ****** | *****   | ******* | ******  | ****** | ******  | ***** | *****   | *****     | ****                        |        |
| 43     | 349     | 118     |         |        |   |       |         |           |                             |        |
| 2      | 345     |         | 38      | 4      | 1   | 0     | 553     | 12769     | CULLMAN                     | L2501  |
|        |         | 6       | 0       | 0      | 0   | 0     | 17      | 2356      | HANCEVILLE                  | L2502  |
| 0      | 0       | 0       | 1       | 0      | 0   | 0     | 1       | 683       | GARDEN CITY                 | L2503  |
| 70     | 553     | 255     | 53      | 7      | 5   |       | 244     | 07011     | CULLMAN COUNTY              |        |
| 104.00 | 821.50  | 378.80  |         |        |   | 1     | 944     | 67314     | GRAND TOTAL                 |        |
| 104.00 | 821.50  | 378.80  | 78.70   | 10.40  | 7.40  | 1.50  | 1402.40 |           | PER/100,000                 |        |
| 4      | 34      | 32      | 11      | 3      | 1   | 0     | 85      | 23096     | DALE COUNTY                 | L2600  |
| 26     | 586     | 199     | 147     | 20     | 6   | 1     | 985     | 14979     | OZARK                       | L2601  |
| 7      | 138     | 42      | 7       | 0      | 2   | 0     | 196     | 5375      | DALEVILLE                   | 12602  |
| 1      | 17      | 15      | 0       | 1      | 0   | 0     | 34      | 1085      | LEVEL PLAINS                |        |
| 2      | 5       | 3       | 2       | 0      | õ   | õ     | 12      | 0000      |                             | L2603  |
| 0      | 7       | 1       | 13      | 1      | õ   | 0     | 22      | 1617      | NAPIER FIELD                | L2604  |
|        |         |         |         |        | 0   | 0     | 22      | 1017      | NEWTON                      | L2605  |
| 40     | 787     | 292     | 180     | 25     | 9   | 1     | 1004    | 40450     | DALE COUNTY                 |        |
| 86.70  | 1705.20 | 632.70  | 390.00  |        | the second se |       | 1334    | 46152     | GRAND TOTAL                 |        |
|        | 1705.20 | 032.10  | 390.00  | 54.20  | 19.50   | 2.20  | 2890.40 |           | PER/100,000                 |        |
| 18     | 109     | 144     | 2       | 7      | 1   | 3     | 284     | 27580     | DALLAS COUNTY               | L2700  |
| 54     | 1174    | 663     | 551     | 63     | 25  | 3     | 2533    | 26191     | SELMA                       | AL2700 |
|        | 1       |         |         |        |   |       |         |           | DALLAS COUNTY               |        |
| 72     | 1283    | 807     | 553     | 70     | 26  | 6     | 2817    | 53771     | GRAND TOTAL                 |        |
| 133.90 | 2386.00 | 1500.80 | 1028.40 | 130.20 | 48.40   | 11.20 | 5238.90 |           | PER/100,000                 |        |
| 29     | 100     | 191     | 35      | 1      | 5   | 2     | 000     |           |                             |        |
| 36     | 326     | 100     | 62      | 6      |   |       | 363     | 38989     | DEKALB COUNTY               | AL2800 |
| 9      | 23      | 25      | 7       | 1      | 3   | 0     | 533     | 12020     | FORT PAYNE                  | AL2801 |
|        |         | 20      | /       | 1      | 0   | 0     | 65      | 4177      | RAINSVILLE<br>DEKALB COUNTY | AL2807 |
| 74     | 449     | 316     | 104     | 8      | 8   | 2     | 961     | 55186     | GRAND TOTAL                 |        |
| 134.10 | 813.60  | 572.60  | 188.50  | 14.50  | 14.50   | 3.60  | 1741.40 |           | PER/ 100,000                |        |
| 44     | 326     | 441     | 96      | 19     | 8   | 2     | 936     | 00070     |                             |        |
| 14     | 197     | 49      | 20      | 5      | 1   | 1     |         | 33273     | ELMORE COUNTY               | AL2900 |
| 14     | 218     | 89      | 84      | 3      | 2   |       | 287     | 5087      | WETUMPKA                    | AL2901 |
| 0      | 29      | 10      | 6       |        |   | 0     | 410     | 3815      | TALLASSEE                   | AL2902 |
| õ      | 2       | 0       |         | 1      | 1   | 1     | 48      | 1230      | ECLECTIC                    | AL2903 |
| 0      | 3       |         | 0       | 0      | 0   | 0     | 2       | 1158      | COOSADA                     | AL2904 |
|        |         | 4       | 0       | 4      | 0   | 0     | 11      | 4963      | MILLBROOK<br>ELMORE COUNTY  | AL2906 |
| 72     | 775     | 593     | 206     | 32     | 12  | 4     | 1694    | 49526     | GRAND TOTAL                 |        |
| 145.40 | 1564.80 | 1197.40 | 415.90  | 64.60  | 24.20   | 8.10  | 3420.40 | 40020     | PER/100,000                 |        |
| 10     | 80      | 49      | 16      | 3      | 2   | 0     | 160     | 16171     | FROMMET & COUNTY            |        |
| 12     | 236     | 112     | 48      | 10     | 1   | 1     | 420     |           | ESCAMBIA COUNTY             | AL3000 |
| 1      | 221     | 22      | 0       | 0      | 0   | ò     |         | 8682      | ATMORE                      | AL3001 |
| 2      | 43      | 24      | 9       | 0      |   | -     | 244     | 6944      | BREWTON                     | AL3002 |
| 1      | 45      | 24      |         |        | 1   | 0     | 79      | 3133      | EAST BREWTON                | AL3003 |
|        | 40      | 8       | 8       | 1      | 0   | 0     | 64      | 1860      | FLOMATON<br>ESCAMBIA COUNTY | AL3004 |
| 26     | 626     | 215     | 81      | 14     | 4   | 1     | 967     | 36790     | GRAND TOTAL                 |        |
| 70.70  | 1701.50 | 584.40  | 220.20  | 38.10  | 10.90   | 2.70  | 2628.40 | 30750     | PER/100,000                 |        |
| 20     | 123     | 115     | 41      | 2      | 3   | 2     | 306     | 28753     | ETOWAH COUNTY               | AL3100 |

| ORI      | NAME                                | POPULATION | INDEX    | HOMI   | RAPE   | ROBB   | ASSLT  | BURG    | LARC    | AUT     |
|----------|-------------------------------------|------------|----------|--------|--------|--------|--------|---------|---------|---------|
| *****    | ********                            | *******    | ******** | ****** | ****** | ****** | ****** | ******  | ******  | ******* |
| AL3101   | ATTALLA                             | 7546       | 331      | 0      | 2      | 7      | 59     | 57      | 190     |         |
| AL3102   | GADSDEN                             | 45888      | 2414     | 6      | 33     | 44     | 275    | 474     | 1417    | 16      |
| AL3104   | GLENCOE                             | 4956       | 121      | 1      | 0      | 1      | 10     | 32      | 71      | 10      |
| AL3105   | RAINBOW CITY                        | 7222       | 159      | ò      | 2      | 1      | 3      | 31      | 116     |         |
| AL3106   | HOKES BLUFF                         | 3738       | 35       | 0      | 1      | ò      | 2      |         |         |         |
| AL3107   | SOUTHSIDE                           | 5343       | 58       | 0      | 0      |        |        | 18      | 13      |         |
| ALS 107  | ETOWAH COUNTY                       |            |          |        |        | 0      | 5      | 14      | 36      |         |
|          | GRAND TOTAL                         | 103446     | 3424     | 9      | 41     | 55     | 395    | 741     | 1966    | 21      |
|          | PER/100,000                         |            | 3309.90  | 8.70   | 39.60  | 53.20  | 381.80 | 716.30  | 1900.50 | 209.8   |
| AL3200   | FAYETTE COUNTY                      | 13676      | 72       | 0      | 0      | 0      | 0      | 35      | 36      |         |
| AL3201   | FAYETTE                             | 5487       | 193      | ō      | 1      | 1      | 26     | 44      | 116     |         |
| 0.0000   | FAYETTE COUNTY                      | 0.0.       |          | 0      |        |        | 20     |         | 110     |         |
|          | GRAND TOTAL                         | 19163      | 265      | 0      | 1      | 1      | 26     | 79      | 152     |         |
|          | PER/100.000                         | 15100      | 1382.90  | .00    | 5.20   | 5.20   | 135.70 | 412.30  | 793.20  |         |
|          | FER/ 100,000                        |            | 1362.50  | .00    | 5.20   | 5.20   | 135.70 | 412.30  | 793.20  | 31.3    |
| AL3301   | RUSSELLVILLE                        | 8447       | 238      | 2      | 0      | 5      | 37     | 51      | 133     | 1       |
| AL3302   | PHIL CAMPBELL                       | 1681       | 25       | 0      | 0      | 1      | 2      | 3       | 19      |         |
| AL3303   | RED BAY                             | 3004       | 1        | 0      | 0      | 0      | 0      | 1       | 0       |         |
|          | FRANKLIN COUNTY                     |            |          |        |        |        |        |         |         |         |
|          | GRAND TOTAL                         | 13132      | 264      | 2      | 0      | 6      | 39     | 55      | 152     | 1       |
|          | PER/100.000                         |            | 2010.40  | 15.20  | .00    | 45.70  | 297.00 | 418.80  | 1157.50 | 76.1    |
|          |                                     |            | 2010110  | 10.20  |        | 40.70  | 201.00 | 410.00  | 1137.30 | 70.1    |
| AL3400   | GENEVA COUNTY                       | 12037      | 130      | 1      | 2      | 0      | 13     | 56      | 50      |         |
| AL3401   | GENEVA                              | 4771       | 91       | 3      | 1      | 0      | 14     | 17      | 52      |         |
| AL3402   | SAMSON                              | 2265       | 42       | 0      | 0      | 0      | 7      | 22      | 12      |         |
| AL3403   | HARTFORD                            | 2657       | 1        | 0      | 0      | 0      | 0      | 0       | 1       |         |
| AL3404   | SLOCOMB                             | 2325       | 18       | 0      | 0      | 0      | 1      | 12      | 4       |         |
|          | GENEVA COUNTY                       |            |          |        |        |        |        |         |         |         |
|          | GRAND TOTAL                         | 24055      | 282      | 4      | 3      | 0      | 35     | 107     | 119     | 1       |
|          | PER/100,000                         |            | 1172.30  | 16.60  | 12.50  | .00    | 145.50 | 444.80  | 494.70  | 58.2    |
| AL3500   | GREENE COUNTY                       | \$605      | 204      | 0      | 1      | 7      | 45     | 76      | 70      |         |
| AL3501   | EUTAW                               | 2412       | 123      | 0      | ò      | 1      | 23     | 47      | 48      |         |
| ALUGUI   | GREENE COUNTY                       | 2412       | 125      | 0      | 0      | 1      | 23     | 47      | 48      | 3       |
|          |                                     |            |          |        |        |        |        |         |         |         |
|          | GRAND TOTAL                         | 11017      | 327      | 0      | 1      | 8      | 68     | 123     | 118     |         |
|          | PER/100,000                         |            | 2968.10  | .00    | 9.10   | 72.60  | 617.20 | 1116.50 | 1071.10 | 81.7    |
| AL3600   | HALE COUNTY                         | 11200      | 53       | 0      | 0      | 0      | 1      | 32      | 19      |         |
| AL3601   | GREENSBORO                          | 3155       | 53       | 2      | 2      | 0      | 7      | 28      | 13      |         |
| AL3602   | MOUNDVILLE                          | 1210       | 20       | ō      | ō      | ŏ      | 4      | 5       | 11      | (       |
| Decises. | HALE COUNTY                         |            |          | U      | 0      | v      |        | 5       |         |         |
|          | GRAND TOTAL                         | 15565      | 126      | 2      | 2      | 0      | 12     | 65      | 43      |         |
|          | PER/100,000                         | 10000      | 809.50   | 12.80  | 12.80  | .00    | 77.10  | 417.60  | 276.30  | 12.80   |
|          | 1 210/ 100,000                      |            | 005.50   | 12.00  | 12.00  | .00    | 17.10  | 417.00  | 270.30  | 12.00   |
| AL3700   | HENRY COUNTY                        | 8892       | 62       | 0      | 0      | 1      | 1      | 29      | 28      | :       |
| AL3701   | ABBEVILLE                           | 2899       | 41       | 0      | 0      | 1      | 4      | 14      | 21      |         |
| AL3702   | HEADLAND                            | 3370       | 119      | 0      | 0      | 2      | 10     | 17      | 88      | 2       |
|          | HENRY COUNTY                        |            |          |        |        |        |        |         |         |         |
|          | GRAND TOTAL                         | 15161      | 222      | 0      | 0      | 4      | 15     | 60      | 137     | e       |
|          | and the second second second second | ,          |          | -      | -      |        |        |         |         |         |

| ******  | ******               | ******      | ******** | ******* | RAPE     | ROBB   | ASSLT  | BURG    | LARC    | AUTO   |
|---------|----------------------|-------------|----------|---------|----------|--------|--------|---------|---------|--------|
| RI      | TANNE                | JLATION     | INDEX    | HOMI    | RAPE     | ****** |        |         | ******  | ****   |
| *****   | ********             | *****       | *******  | ******* | ******** | ****** |        |         |         |        |
|         | PER/100,000          |             | 1464.30  | .00     | .00      | 26.40  | 98.90  | 395.80  | 903.60  | 39.60  |
|         | CONTRACTOR OF THE TY | 23812       | 454      | 0       | 3        | 4      | 55     | 162     | 211     | 19     |
| L3800   | HOUSTON COUNTY       | 53882       | 5097     | 5       | 14       | 67     | 442    | 1025    | 3417    | 127    |
| L3801   | DOTHAN               |             | 85       | 0       | 1        | 0      | 3      | 29      | 50      | 2      |
| L3802   | ASHFORD              | 2093        |          | 0       | o        | . 0    | 0      | 4       | 2       | .0     |
| L3805   | COTTONWOOD           | 1374        | 6        | U       | 0        | U      |        |         |         |        |
|         | HOUSTON COUNTY       |             | 5010     | 5       | 18       | 71     | 500    | 1220    | 3680    | 148    |
|         | GRAND TOTAL          | 81161       | 5642     |         | 22.20    | 87.50  | 616.10 | 1503.20 | 4534.20 | 182.40 |
|         | PER/100,000          |             | 6951.60  | 6.20    | 22.20    | 87.50  | 010.10 | 1000.20 |         |        |
|         |                      | 00007       | 399      | 6       | 6        | 3      | 48     | 163     | 132     | 41     |
| L3900   | JACKSON COUNTY       | 30067       | 609      | 1       | 3        | 7      | 47     | 72      | 440     | 39     |
| L3901   | SCOTTSBORD           | 14164       |          | ò       | 0        | Ó      | 1      | 1       | 7       | 2      |
| L3903   | STEVENSON            | 2674        | 11       |         | o        | õ      | 3      | 8       | 8       | 1      |
| L3904   | HOLLYWOOD            | 966         | 20       | 0       | 0        | 0      | 0      | 0       |         |        |
|         | JACKSON COUNTY       |             | 1        | -       |          | 10     | 99     | 244     | 587     | 83     |
|         | GRAND TOTAL          | 47871       | 1039     | 7       | 9        |        | 206.80 | 509.70  | 1226.20 | 173.40 |
|         | PER/100,000          |             | 2170.40  | 14.60   | 18.80    | 20.90  | 206.80 | 509.70  | 1220.20 |        |
|         |                      | 20.000      |          |         | 0        | 0      | 0      | 1       | 1       | 1      |
| L4001   | SULLIGENT            | 2121        | 3        | 0       | U        | 0      | 0      |         |         |        |
|         | LAMAR COUNTY         | Constant of |          | -       | 0        | 0      | 0      | 1       | 1       | 1      |
|         | GRAND TOTAL          | 2121        | 3        | 0       |          | .00    | .00    | 47.10   | 47.10   | 47.10  |
|         | PER/100,000          |             | 141.40   | .00     | .00      | .00    | .00    | 47.10   |         |        |
| . Local | LUISEBBLUE COUNTY    | 46127       | 524      | 0       | 0        | 2      | 15     | 247     | 221     | 39     |
| L4100   | LAUDERDALE COUNTY    | 36136       | 2068     | 3       | 9        | 31     | 118    | 376     | 1401    | 130    |
| L4101   | FLORENCE             |             | 2088     | 0       | õ        | 1      | 0      | 15      | 21      | (      |
| L4107   | KILLEN               | 1021        | 57       | 0       | 0        |        |        |         |         |        |
|         | LAUDERDALE COUNTY    | 00004       | 2629     | 3       | 9        | 34     | 133    | 638     | 1643    | 16     |
|         | GRAND TOTAL          | 83284       | 3156.70  | 3.60    | 10.80    | 40.80  | 159.70 | 766.10  | 1972.80 | 202.9  |
|         | PER/100,000          |             | 3156.70  | 3.00    | 10.00    | 40.00  |        |         |         |        |
|         | LAWRENCE COUNTY      | 26306       | 190      | 0       | 4        | 0      | 43     | 68      | 64      | 1      |
| L4200   |                      | 3365        | 98       | 0       | 0        | 2      | 12     | 20      | 58      |        |
| L4201   | MOULTON              | 1290        | 0        | Ö       | 0        | 0      | 0      | 0       | 0       |        |
| L4202   | TOWNCREEK            | 514         | 15       | õ       | 0        | 0      | 0      | 4       | 11      |        |
| L4203   | COURTLAND            | 514         | 15       | 0       | •        |        |        |         |         |        |
|         | LAWRENCE COUNTY      | 31475       | 303      | 0       | 4        | 2      | 55     | 92      | 133     | 1      |
|         | GRAND TOTAL          | 31475       | 962.70   | .00     | 12.70    | 6.40   | 174.70 | 292.30  | 422.60  | 54.0   |
|         | PER/100,000          |             | 502.70   | .00     | 12.10    |        |        |         |         |        |
|         |                      | 27024       | 569      | 2       | 3        | 5      | 43     | 280     | 220     | 1      |
| L4300   | LEE COUNTY           | 30302       | 2043     | 3       | 8        | 21     | 89     | 345     | 1525    | 5      |
| L4301   | AUBURN               | 24947       | 2312     | 1       | 16       | 36     | 156    | 511     | 1553    | 3      |
| L4302   | OPELIKA              |             | 458      | Ó       | 0        | 2      | 10     | 43      | 398     |        |
| L4303   | AUBURN UNIVERITY     | 0           | 400      | U       | U        | -      |        |         |         |        |
|         | LEE COUNTY           | 00070       | 5382     | 6       | 27       | 64     | 298    | 1179    | 3696    | 11     |
|         | GRAND TOTAL          | 82273       |          |         | 32.80    | 77.80  | 362.20 | 1433.00 | 4492.40 | 136.1  |
|         | PER/100,000          |             | 6541.60  | 7.30    | 32.80    | 11.00  | 302.20 |         |         |        |
|         | LINESTONE COUNTY     | 34682       | 248      | 1       | 0        | 3      | 31     | 97      | 96      | 2      |
| L4400   | LIMESTONE COUNTY     | 16009       | 622      | 1       | 4        | 8      | 76     | 124     | 385     | 2      |
| AL4401  | ATHENS               |             | 18       | ò       | 0        | 1      | 1      | 6       | 10      |        |
| AL4402  | ARDMORE              | 1564        | 18       | 0       | 0        |        |        |         |         |        |
|         | LIMESTONE COUNTY     |             |          |         |          |        |        |         |         |        |

-

| ****   | *******                            | ******* | ******  | ******* | ****** | *****  | *****                                 | ******  | ******                                   | ****** |
|--------|------------------------------------|---------|---------|---------|--------|--------|---------------------------------------|---------|--|--------|
|        |                                    |         |         |         |        | 1.0    | · · · · · · · · · · · · · · · · · · · |         | 1. |        |
|        | GRAND TOTAL                        | 52255   | 888     | 2       | 4      | 12     | 108                                   | 227     | 491                                      | 44     |
|        | PER/100,000                        |         | 1699.40 | 3.80    | 7.70   | 23.00  | 206.70                                | 434.40  | 939.60                                   | 84.20  |
| AL4500 | LOWNDES COUNTY                     | 13342   | 176     | 3       | 1      | 3      | 6                                     | 82      | 78                                       | 3      |
|        | LOWNDES COUNTY                     |         |         |         |        |        |                                       |         |  |        |
|        | GRAND TOTAL                        | 13342   | 176     | 3       | 1      | 3      | 6                                     | 82      | 78                                       | 3      |
|        | PER/100,000                        |         | 1319.10 | 22.50   | 7.50   | 22.50  | 45.00                                 | 614.60  | 584.60                                   | 22.50  |
| AL4600 | MACON COUNTY                       | 12681   | 302     | 2       | 2      | 8      | 48                                    | 150     | 81                                       | 11     |
| AL4601 | TUSKEGEE                           | 12957   | 1434    | ō       | 13     | 15     | 204                                   | 440     | 696                                      | 66     |
| AL4602 | NOTASULGA                          | 944     | 20      | 0       | 0      | 0      | 1                                     | 15      | 3  | 1      |
|        | MACON COUNTY                       |         |         |         |        |        |                                       |         |  |        |
|        | GRAND TOTAL                        | 26582   | 1756    | 2       | 15     | 23     | 253                                   | 605     | 780                                      | 78     |
|        | PER/100,000                        |         | 6606.00 | 7.50    | 56.40  | 86.50  | 951.80                                | 2276.00 | 2934.30                                  | 293.40 |
| AL4700 | MADISON COUNTY                     | 60862   | 560     | 4       | 5      | 6      | 59                                    | 176     | 282                                      | 28     |
| AL4701 | HUNTSVILLE                         | 163618  | 13868   | 15      | 83     | 225    | 587                                   | 2447    | 9999                                     | 512    |
| AL4702 | MADISON                            | 5877    | 465     | 0       | 2      | 3      | 17                                    | 97      | 323                                      | 23     |
| AL4703 | GURLEY                             | 862     | 25      | 0       | 0      | 0      | 7                                     | 8       | 9  | 1      |
| AL4704 | NEW HOPE                           | 1762    | 39      | 0       | 0      | 0      | 10                                    | 16      | 12                                       | 1      |
| AL4705 | OWENS CRSRDS                       | 1002    | 9       | 0       | 0      | 0      | 2                                     | 2       | 4  | 1      |
| AL4707 | UAH CAMPUS                         | 0       | 8       | 0       | 0      | 0      | 0                                     | 1       | 7  | 0      |
| L4709  | HUNT/MAD AIRPORT<br>MADISON COUNTY | 0       | 1       | 0       | 0      | 0      | 0                                     | 0       | 1  | 0      |
|        | GRAND TOTAL                        | 233983  | 14975   | 19      | 90     | 234    | 682                                   | 2747    | 10637                                    | 566    |
|        | PER/100,000                        |         | 6400.00 | 8.10    | 38.50  | 100.00 | 291.50                                | 1174.00 | 4546.10                                  | 241.90 |
| AL4800 | MARENGO COUNTY                     | 13730   | 108     | 2       | 2      | 1      | 12                                    | 51      | 34                                       | 6      |
| AL4801 | DEMOPOLIS                          | 7767    | 439     | 1       | 4      | 3      | 66                                    | 94      | 264                                      | 7      |
| AL4802 | LINDEN                             | 2641    | 49      | 0       | 0      | 0      | 9                                     | 6       | 33                                       | 1      |
| AL4803 | THOMASTON<br>MARENGO COUNTY        | 625     | 6       | 0       | 0      | 0      | 0                                     | 4       | 2  | 0      |
|        | GRAND TOTAL                        | 24763   | 602     | 3       | 6      | 4      | 87                                    | 155     | 333                                      | 14     |
|        | PER/100,000                        |         | 2431.00 | 12.10   | 24.20  | 16.20  | 351.30                                | 625.90  | 1344.70                                  | 56.50  |
| AL4900 | MARION COUNTY                      | 17910   | 32      | 0       | 0      | 1      | 0                                     | 14      | 12                                       | 5      |
| AL4901 | HAMILTON                           | 5539    | 110     | Ö       | Ō      | 2      | 4                                     | 26      | 70                                       | 8      |
| AL4902 | WINFIELD                           | 3779    | 64      | 0       | 0      | 0      | 1                                     | 23      | 35                                       | 5      |
| AL4903 | GUIN                               | 2536    | 19      | 0       | 0      | 0      | 0                                     | 7       | 11                                       | 1      |
|        | MARION COUNTY                      |         |         |         |        |        |                                       |         |  |        |
|        | GRAND TOTAL                        | 29764   | 225     | 0       | 0      | 3      | 5                                     | 70      | 128                                      | 19     |
|        | PER/100,000                        |         | 755.90  | .00     | .00    | 10.10  | 16.80                                 | 235.20  | 430.00                                   | 63.80  |
| AL5000 | MARSHALL COUNTY                    | 37517   | 419     | 1       | 3      | 0      | 17                                    | 203     | 160                                      | 35     |
| AL5001 | ALBERTVILLE                        | 14524   | 344     | 0       | 2      | 3      | 37                                    | 78      | 174                                      | 50     |
| AL5002 | GUNTERSVILLE                       | 7185    | 512     | 1       | 2      | 2      | 29                                    | 105     | 333                                      | 40     |
| AL5003 | ARAB                               | 6727    | 214     | 1       | 0      | 0      | 12                                    | 52      | 116                                      | 33     |
| AL5004 | BOAZ                               | 6920    | 355     | 1       | 2      | 0      | 30                                    | 79      | 226                                      | 17     |
|        | MARSHALL COUNTY<br>GRAND TOTAL     | 72873   | 1844    | 4       | 9      | 5      | 125                                   | 517     | 1009                                     | 175    |

| ORI    |                              | PULATION | INDEX    | HOMI    | RAPE   | ROBB    | ASSLT   | BURG    | LARC      | AUTO     |
|--------|------------------------------|----------|----------|---------|--------|---------|---------|---------|-----------|----------|
| ****** | *******                      | ******** | ******** | ******* | ****** | ******* | ******* | ******* | ********* | ******** |
|        | PER/100,000                  |          | 2530.40  | 5.50    | 12.40  | 6.90    | 171.50  | 709.50  | 1384.60   | 240.10   |
| AL5100 | MONROE COUNTY                | 17381    | 150      | 2       | 2      | 5       | 13      | 41      | 85        | 2        |
| AL5101 | MONROEVILLE<br>MONROE COUNTY | 5765     | 367      | 2       | 6      | 3       | 75      | 66      | 208       | 7        |
|        | GRAND TOTAL                  | 23146    | 517      | 4       | 8      | 8       | 88      | 107     | 293       | 9        |
|        | PER/100,000                  | 20140    | 2233.60  | 17.30   | 34.60  | 34.60   | 380.20  | 462.30  | 1265.90   | 38.90    |
| AL5200 | MORGAN COUNTY                | 40234    | 610      | 2       | 2      | 3       | 87      | 186     | 296       | 34       |
| AL5201 | DECATUR                      | 45989    | 3267     | 4       | 10     | 62      | 124     | 660     | 2231      | 176      |
| AL5202 | HARTSELLE                    | 9903     | 297      | 0       | 0      | 4       | 25      | 61      | 195       | 12       |
| AL5204 | FALKVILLE                    | 1196     | 16       | 0       | 0      | 0       | 1       | 4       | 10        | 1        |
| AL5205 | FLINT                        | 900      | 35       | 0       | 0      | 0       | 4       | 12      | 17        | 2        |
| AL5207 | TRINITY                      | 1564     | 29       | 0       | 0      | 0       | 4       | 10      | 15        | C        |
| AL5209 | PRICEVILLE<br>MORGAN COUNTY  | 1186     | 46       | 0       | 0      | 0       | 1       | 13      | 28        | 4        |
|        | GRAND TOTAL                  | 100972   | 4300     | 6       | 12     | 69      | 246     | 946     | 2792      | 229      |
|        | PER/100,000                  | 100272   | 4258.60  | 5.90    | 11.90  | 68.30   | 243.60  | 936.90  | 2765.10   | 226.80   |
| AL5300 | PERRY COUNTY                 | 8329     | 42       | 1       | 0      | 0       | 0       | 18      | 20        | 3        |
| AL5301 | MARION                       | 4714     | 274      | 2       | 1      | 2       | 68      | 62      | 133       | e        |
| AL5302 | UNION TOWN<br>PERRY COUNTY   | 2118     | 26       | 0       | 0      | 0       | 26      | 0       | 0         | C        |
|        | GRAND TOTAL                  | 15161    | 342      | 3       | 1      | 2       | 94      | 80      | 153       | 9        |
|        | PER/100.000                  |          | 2255.80  | 19.80   | 6.60   | 13.20   | 620.00  | 527.70  | 1009.20   | 59.40    |
| AL5400 | PICKENS COUNTY               | 14564    | 147      | 1       | 3      | 2       | 23      | 61      | 50        | 7        |
| AL5401 | ALICEVILLE                   | 3206     | 135      | 0       | 3      | 1       | 35      | 23      | 68        | 5        |
| AL5402 | GORDO                        | 2121     | 18       | 0       | 0      | 0       | 0       | 7       | 11        | C        |
| AL5403 | REFORM<br>PICKENS COUNTY     | 2244     | 40       | 0       | 0      | 1       | 2       | 11      | 26        | C        |
|        | GRAND TOTAL                  | 22135    | 340      | 1       | 6      | 4       | 60      | 102     | 155       | 12       |
|        | PER/100.000                  |          | 1536.00  | 4.50    | 27.10  | 18.10   | 271.10  | 460.80  | 700.20    | 54.20    |
| AL5500 | PIKE COUNTY                  | 12045    | 149      | 2       | 2      | 4       | 21      | 62      | 51        | 7        |
| AL5501 | TROY                         | 12904    | 794      | 2       | 9      | 17      | 113     | 140     | 499       | 14       |
| AL5502 | BRUNDIDGE                    | 3351     | 140      | 0       | 3      | 0       | 22      | 48      | 65        | 2        |
| AL5503 | TROY STATE<br>PIKE COUNTY    | 0        | 11       | 0       | 0      | 0       | 0       | 2       | 9         | C        |
|        | GRAND TOTAL                  | 28300    | 1094     | 4       | 14     | 21      | 156     | 252     | 624       | 23       |
|        | PER/100,000                  |          | 3865.70  | 14.10   | 49.50  | 74.20   | 551.20  | 890.50  | 2204.90   | 81.30    |
| AL5600 | RANDOLPH COUNTY              | 14690    | 184      | 1       | 3      | 1       | 51      | 72      | 50        | e        |
| AL5601 | ROANOKE<br>RANDOLPH COUNTY   | 6131     | 99       | 0       | 1      | 2       | 9       | 29      | 54        | 4        |
|        | GRAND TOTAL                  | 20821    | 283      | 1       | 4      | 3       | 60      | 101     | 104       | 10       |
|        | PER/100,000                  |          | 1359.20  | 4.80    | 19.20  | 14.40   | 288.20  | 485.10  | 499.50    | 48.00    |
| AL5700 | RUSSELL COUNTY               | 21726    | 390      | 2       | 9      | 6       | 98      | 131     | 124       | 20       |
| AL5701 | PHENIX CITY                  | 28550    | 2101     | 5       | 17     | 44      | 275     | 493     | 1140      | 127      |

-

.

| ******       | ******          | e contra contra a series |        |       |       |       |         |       |                                   |        |
|--------------|-----------------|--------------------------|--------|-------|-------|-------|---------|-------|-----------------------------------|--------|
|              | 4               | 24                       | 2      | 0     | 0     | 0     | 31      | 766   | HURTSBORD<br>RUSSELL COUNTY       | AL5702 |
|              | 1000            | 648                      | 375    | 50    | 26    | 7     | 2522    | 51042 | GRAND TOTAL                       |        |
| 14:<br>290.0 | 1268<br>2484.20 | 1269.50                  | 734.70 | 98.00 | 50.90 | 13.70 | 4941.00 | 01042 | PER/100,000                       |        |
| 2            | 137             | 120                      | 24     | 5     | 4     | 2     | 319     | 34383 | ST CLAIR COUNTY                   | AL5800 |
| 2            | 287             | 40                       | 45     | 3     | 5     | 0     | 402     | 8123  | PELL CITY                         | AL5801 |
| 2.           | 15              | 16                       | 4      | 0     | õ     | 0     | 35      | 1809  | SPRINGVILLE                       | AL5804 |
| 1            | 82              | 45                       | 52     | 2     | 1     | 1     | 200     | 2179  | MOODY                             | AL5806 |
| 1            | 82              | 45                       | 52     | 2     |       |       |         | 211.5 | ST CLAIR COUNTY                   |        |
| 66           | 521             | 221                      | 125    | 10    | 10    | 3     | 956     | 46494 | GRAND TOTAL                       |        |
| 142.00       | 1120.60         | 475.30                   | 268.90 | 21.50 | 21.50 | 6.50  | 2056.20 |       | PER/100,000                       |        |
| 29           | 143             | 254                      | 4      | 10    | 7     | 5     | 452     | 47332 | SHELBY COUNTY                     | AL5900 |
| -            | 24              | 13                       | 4      | 0     | 0     | 1     | 46      | 0     | CALERA                            | AL5901 |
|              | 105             | 43                       | 11     | 1     | 0     | 0     | 165     | 4294  | MONTEVALLO                        | AL5903 |
| 8            | 114             | 35                       | 28     | 5     | 1     | 1     | 192     | 13371 | ALABASTER                         | AL5904 |
| 26           | 225             | 71                       | 13     | 4     | 2     | 0     | 341     | 9221  | PELHAM                            | AL5906 |
| 20           | 32              | 10                       | 4      | Ó     | 2     | Ō     | 52      | 3620  | HELENA                            | AL5907 |
| Ċ            | 31              | 1                        | o      | õ     | 0     | 0     | 32      | 0     | U. OF MONTEVALLO<br>SHELBY COUNTY | AL5911 |
|              |                 | 427                      | 64     | 20    | 12    | 7     | 1280    | 77838 | GRAND TOTAL                       |        |
| 76<br>97.60  | 674<br>865.90   | 548.60                   | 82.20  | 25.70 | 15.40 | 9.00  | 1644.40 | 11000 | PER/100,000                       |        |
|              | 34              | 44                       | 4      | 0     | 0     | 0     | 83      | 10244 | SUMTER COUNTY                     | AL6000 |
|              | 6               | 9                        | 3      | 0     | õ     | 0     | 20      | 3249  | YORK                              | AL6001 |
| 3            | 69              | 23                       | 9      | 1     | õ     | 0     | 105     | 3386  | LIVINGSTON                        | AL6002 |
| C            | 1               | 0                        | 0      | o     | 0     | ō     | 1       | 0     | LIVINGSTON UNIV<br>SUMTER COUNTY  | AL6005 |
| e            | 110             | 76                       | 16     | 1     | 0     | 0     | 209     | 16879 | GRAND TOTAL                       |        |
| 35.50        | 651.70          | 450.30                   | 94.80  | 5.90  | .00   | .00   | 1238.20 |       | PER/100,000                       |        |
| 23           | 208             | 125                      | 40     | 2     | 0     | 0     | 398     | 35948 | TALLADEGA COUNTY                  | AL6100 |
| 17           | 363             | 76                       | 41     | 11    | 4     | 1     | 513     | 12885 | SYLACAUGA                         | AL6101 |
| 45           | 504             | 170                      | 159    | 9     | 7     | 5     | 899     | 19607 | TALLADEGA                         | L6102  |
| 11           | 109             | 17                       | 2      | 4     | 1     | 0     | 144     | 5184  | CHILDERSBURG                      | L6103  |
| 13           | 70              | 27                       | 15     | 0     | 0     | 0     | 125     | 2787  | LINCOLN<br>TALLADEGA COUNTY       | AL6104 |
| 109          | 1254            | 415                      | 257    | 26    | 12    | 6     | 2079    | 76411 | GRAND TOTAL                       |        |
| 142.60       | 1641.10         | 543.10                   | 336.30 | 34.00 | 15.70 | 7.90  | 2720.80 |       | PER/100,000                       |        |
| 6            | 66              | 118                      | 14     | 0     | 2     | 1     | 207     | 17903 | TALLAPOOSA COUNTY                 | L6200  |
| 16           | 432             | 113                      | 97     | 8     | 8     | 2     | 676     | 14379 | ALEX CITY                         | L6201  |
| 2            | 4               | 15                       | 4      | 0     | 0     | 0     | 25      | 3161  | DADEVILLE                         | L6202  |
| 0            | 6               | 8                        | 2      | 3     | 0     | 0     | 19      | 1478  | CAMP HILL<br>TALLAPOOSA COUNTY    | L6203  |
| 24           | 508             | 254                      | 117    | 11    | 10    | 3     | 927     | 36921 | GRAND TOTAL                       |        |
| 65.00        | 1375.90         | 688.00                   | 316.90 | 29.80 | 27.10 | 8.10  | 2510.80 |       | PER/100.000                       |        |
| 77           | 570             | 386                      | 321    | 16    | 1     | 2     | 1373    | 53338 | TUSCALOOSA COUNTY                 | L6300  |

ę

X

| ****  | 50 159     |        | 12 12            | 080               |             | 30 192.20   | 42 32 |              | 27 7   | 36 4    | 48 13  | 2       |               | 20 230.00   | 0       | 0                 |             | 17 0          | 17 0<br>90 .00                              | 36 3           | 36 38<br>50 18 90             |
|---|------------|--------|------------------|-------------------|-------------|-------------|-------|--------------|--------|---------|--------|---------|---------------|-------------|---------|-------------------|-------------|---------------|---|----------------|-------------------------------|
| *******                                     | 2460       | 99     | ŋ                | LUCK              | 44          | 2887.30     |       |              |        |         |        |         | 7             | 1182.20     |         |                   | •           |               | 139.90                                      |                | 906                           |
| ********                                    | 1061       | 150    | 54               |                   | 1091        | 1133.10     | 200   | 124          | 27     | 32      | 35     | 0       | 418           | 636.80      | 0       | 0                 | 00.         | 17            | 139.90                                      | 30             | 30                            |
| - 1005<br>*****                             | 311        | 111    | 9                |                   | 149         | 514.00      | D     | 73           | 15     | 15      | 0      | 0       | 117           | 178.20      | 0       | 0                 | .00         | 29            | 238.70                                      | 0              | 0 8                           |
| *******                                     | 16         | 19     | 2                |                   | 134         | 92.00       | 7     | 16           | 0      | -       | ო      | 0       | 20            | 41.10       | 0       | 0                 | 00.         | 0             | 00.   | 0              | 00                            |
| X471  | 28         | F      | 1                |                   | 31          | 21.30       | -     | A            | C      | 0       | 0      | 0       | u             | 7.60        | 0       | 0                 | 00.         | ო             | 3 24.70                                     | 0              | 00                            |
| 1.************************************      | 4          | 0      | 0                |                   | 9           | 4.10        |       |              | 10     | C       | 00     | 0       | c             | 4.60        | 0       | 0                 | 00.         | F             | 1<br>8.20                                   | 0              | 0                             |
| INDEA<br>*********                          | 4120       | 978    | 587              |                   | 7058        | 4844.00     | 488   | 1001         | 26     |         | 801    | 000     | LOFT          | 2280.70     | 0       | C                 | 00.         | 67            | 67<br>551.40                                | 69             | 69                            |
| POPULA I I UN<br>**********                 | 76153      | 16215  | 0                |                   | 145706      |             | 22021 |              | 1007   | VICC    | LEUE   | 175     |               | 62639       | 1239    |                   |             | 12151         | 12151                                       | 15896          | 15896                         |
| ORI NAME<br>******************************* | THECALODSA |        | TINTY DE ALARAMA | TUSCALODSA COUNTY | GRAND TOTAL | PER/100.000 |       | WALKER COUNT | UASPER | CURDUVA | DUKA   | NULTMUS | WALKER COUNTY | PER/100,000 | CHATOM  | WASHINGTON COUNTY | PER/100,000 | WILCDX COUNTY | WILCOX COUNTY<br>GRAND TOTAL<br>DEP/100 000 | WINSTON COUNTY | WINSTON COUNTY<br>GRAND TOTAL |
| ORI   | 100011     | ALDSUI | AL6302           | ALOSUS            |             |             |       | AL6400       | AL6401 | AL6403  | AL6404 | AL6405  | ALOTOS        |             | AI 6503 |                   |             | AL6600        |   | AL6700         |                               |

10340 261.50 97068 2454.60 15634 47982 395.30 1213.30 1159 4586 29.30 116.00 382 9.70 177151 4479.60 3954597 STATE GRAND TOTAL PER/100,000

1.1

14

# APPENDIX B

Appendix B contains Part I and Part II arrest data by agency. The arrest data is broken down into adult and juvenile arrests.

| POLICE                     | Pa  | art I | P   | art II | POLICE       | Pa  | rt I  | Part II |      |
|----------------------------|-----|-------|-----|--------|--------------|-----|-------|---------|------|
| DEPARTMENT                 | Juv | Adult | Juv | Adult  | DEPARTMENT   | Juv | Adult | Juv     | Adul |
| Abbeville                  | 1   | 8     | 2   | 85     | Clanton      | 1   | 33    | 16      | 387  |
| Adamsville                 | 2   | 48    | 3   | 191    | Coosada      | 0   | 1     | 1       | 12   |
| Alabaster                  | 1   | 48    | 1   | 258    | Cordova      | 0   | 0     | 0       | 20   |
| Albertville                | 9   | 87    | 19  | 888    | Cottonwood   | 0   | 0     | 0       | 16   |
| Alex City                  | 32  | 137   | 31  | 918    | Courtland    | 0   | 6     | 0       | 115  |
| Aliceville                 | 8   | 16    | 3   | 73     | Creola       | 0   | 0     | 5       | 117  |
| Andalusia                  | 25  | 66    | 17  | 382    | Cullman      | 25  | 79    | 54      | 786  |
| Anniston                   | 223 | 802   | 130 | 2613   | Dadeville    | 0   | 13    | 4       | 113  |
| Arab                       | 1   | 17    | 4   | 307    | Daleville    | 15  | 46    | 8       | 595  |
| Ardmore                    | 0   | 3     | 0   | 58     | Daphne       | 7   | 81    | 16      | 612  |
| Ashford                    | 9   | 4     | 14  | 68     | Decatur      | 129 | 364   | 131     | 3602 |
| Ashland                    | 0   | 3     | 0   | 61     | Demopolis    | 13  | 78    | 18      | 293  |
| Athens                     | 15  | 98    | 29  | 596    | Dora         | 0   | 9     | 0       | 93   |
| Atmore                     | 0   | 51    | 4   | 422    | Dothan       | 0   | 301   | 7       | 1374 |
| Attalla                    | 0   | 42    | 8   | 675    | East Brewton | 0   | 9     | 0       | 40   |
| Auburn                     | 80  | 234   | 117 | 1436   | Eclectic     | 0   | 12    | 1       | 29   |
| Bay Minette                | 0   | 65    | 5   | 374    | Elba         | 0   | 28    | ī       | 142  |
| Bayou La Batre             | 1   | 37    | 2   | 191    | Enterprise   | 60  | 174   | 40      | 805  |
| Bear Creek                 | Ō   | 0     | ō   | 34     | Eufaula      | 35  | 70    | 24      | 383  |
| Bessemer                   | 105 | 256   | 121 | 1569   | Eutaw        | 0   | 31    | 3       | 133  |
| Birmingham                 | 591 | 1510  | 520 | 17976  | Evergreen    | 0   | 17    | 0       | 115  |
| Blountsville               | 0   | 2     | 0   | 145    | Fairfield    | 42  | 103   | 23      | 723  |
| Boaz                       | 12  | 45    | 17  | 574    | Fairhope     | 23  | 53    | 72      | 463  |
| Brewton                    | 36  | 77    | 55  | 326    | Falkville    | 0   | 6     | 2       | 115  |
| Brighton                   | 0   | 0     | 0   | 1      | Fayette      | õ   | 69    | 0       | 333  |
| Brilliant                  | 0   | 0     | 0   | 34     | Flint City   | Ő   | 10    | 25      | 434  |
| Brundidge                  | Ő   | 6     | 1   | 26     | Flomaton     | ŏ   | 16    | 0       | 100  |
| Butler                     | 0   | 0     | Ō   | 0      | Florala      | Ő   | 0     | 0       | 26   |
| Calera                     | 1   | 8     | 1   | 67     | Florence     | 132 | 354   | 87      | 1515 |
| Camp Hill                  | 0   | 1     | ō   | 0      | Foley        | 5   | 34    | 3       | 234  |
| Carbon Hill                | Ő   | 1     | Ő   | 23     | Fort Payne   | 4   | 95    | 6       | 512  |
| Cedar Bluff                | 3   | 1     | 0   | 25     | Fultondale   | 3   | 6     | 1       | 176  |
| Centerville                | 0   | 2     | 0   | 1      | Gadsden      | 127 | 588   | 138     | 1366 |
| Centre                     | 1   | 31    | 3   | 216    | Garden City  | 0   | 0     | 0       | 1300 |
| Cherokee                   | 0   | 0     | 0   | 25     | Gardendale   | 13  | 31    | 20      | 462  |
|                            | 0   | 41    | 0   | 356    | Geneva       | 3   | 18    | 5       | 167  |
| Childersburg<br>Citronelle | 8   | 29    | 8   | 212    | Georgiana    | 0   | 3     | 2       | 46   |
| cicionerie                 | 0   | 29    | 0   | 212    | Georgrana    | U   | 2     | 2       | 40   |

ĭ

|              | Part I |       | Pa     | art II | POLICE         | Pa   | art I |      | Part II |  |
|--------------|--------|-------|--------|--------|----------------|------|-------|------|---------|--|
| DEPARIMENT   | Juv    | Adult | Juv    | Adult  | DEPARIMENT     | Juv  | Adult | : Ju | v Aduli |  |
| Glencoe      | 0      | 16    | 0      | 0      | Lipscomb       | 0    | 0     | 0    | 8       |  |
| Goodwater    | 0      | 4     | 0      | 38     | Littleville    | 0    | 0     | õ    | 1       |  |
| Gordo        | 0      | 6     | 1      | 124    | Livingston     | 10   | 29    | 0    | 142     |  |
| Graysville   | 3      | 13    | 6      | 243    | Luverne        | 2    | 30    | 5    | 93      |  |
| Greensboro   | 0      | 26    | 0      | 53     | Madison        | 10   | 29    | 10   | 211     |  |
| Greenville   | 15     | 84    | 7      | 373    | Maplesville    | 0    | 0     | 0    | 2       |  |
| Guin         | 0      | 1     | 0      | 66     | Marion         | 4    | 44    | ĩ    | 102     |  |
| Gulf Shores  | 0      | 30    | 5      | 484    | Midfield       | 11   | 68    | 18   | 842     |  |
| Guntersville | 0      | 43    | 6      | 565    | Millbrook      | 0    | 20    | 0    | 184     |  |
| Gurley       | 0      | 0     | 6      | 67     | Mobile         | 902  | 2482  | 1344 | 13786   |  |
| Haleyville   | 2      | 50    | 7      | 293    | Monroeville    | 16   | 138   | 12   | 214     |  |
| Hamilton     | 2      | 16    | 10     | 281    | Montevallo     | 1    | 19    | 2    | 363     |  |
| Hanceville   | 0      | 4     | 3      | 169    | Montgomery     | 1498 | 1363  | 2515 | 5360    |  |
| Hartford     | 0      | 0     | 0      | 4      | Moody          | 1    | 28    | 2    | 410     |  |
| Hartselle    | 2      | 32    | 7      | 376    | Morris         | ō    | 2     | ĩ    | 52      |  |
| Headland     | 0      | 13    | 5      | 138    | Moulton        | Ő    | 19    | 6    | 284     |  |
| Heflin       | 2      | 5     | 2      | 58     | Moundville     | Ő    | 6     | 4    | 113     |  |
| Helena       | 0      | 0     | 0      | 52     | Mount Vernon   | 0    | 5     | 0    | 34      |  |
| Hokes Bluff  | 0      | 0     | 1      | 35     | Mountain Brook |      | 41    | 2.0  | 233     |  |
| Hollywood    | 0      | 1     | Ō      | 37     | Muscle Shoals  | Ő    | 50    | 5    | 772     |  |
| Homewood     | 64     | 433   | 12     | 1310   | Napier Field   | Ő    | 0     | 0    | 3       |  |
| Hoover       | 127    | 189   | 213    | 1102   | New Brockton   | õ    | 4     | 0    | 25      |  |
| Hueytown     | 14     | 69    | 27     | 420    | New Hope       | 2    | 3     | 0    | 127     |  |
| Huntsville   | 434    | 987   | 504    | 4767   | Newton         | 0    | 11    | 1    | 139     |  |
| Hurtsboro    | 0      | 0     | 0      | 3      | Northport      | Ő    | 90    | 2    | 548     |  |
| Irondale     | 0      | 19    | 3      | 355    | Notasulga      | 1    | 3     | ĩ    | 7       |  |
| Jackson      | 8      | 37    | 12     | 242    | Oneonta        | 6    | 35    | 23   | 272     |  |
| Jacksonville | 20     | 124   | 57     | 567    | Opelika        | 66   | 215   | 134  | 1408    |  |
| Jasper       | 24     | 121   | 65     | 848    | Opp            | 0    | 39    | 2    | 358     |  |
| Jemison      | 0      | 2     | 0      | 40     | Orange Beach   | 5    | 15    | 3    | 124     |  |
| Killen       | 0      | 5     | 8      | 198    | Owens Cross Ro |      | 0     | 0    | 17      |  |
| Kimberly     | 0      | 0     | 0      | 24     | Oxford         | 43   | 137   | 103  | 661     |  |
| LaFayette    | 0      | 42    | 2      | 262    | Ozark          | 53   | 151   | 30   | 673     |  |
| Lanett       | 30     | 118   | 25     | 563    | Parrish        | 0    | 0     | 0    | 6       |  |
| Leeds        | 22     | 84    | 28     | 635    | Pelham         | 2    | 37    | 2    | 236     |  |
| Level Plains | 0      | 1     | 0      | 102    | Pell City      | 3    | 78    | 3    | 282     |  |
| Lincoln      | 0      | 6     | 0      | 126    | Phenix City    | 61   | 260   | 67   | 1483    |  |
| Linden       | 0      | 14    | 1      | 42     | Phil Campbell  | 0    | 200   | 0    | 44      |  |
| Lineville    | 0      | 9     | 0<br>0 | 129    | Piedmont       | 10   | 34    | 10   | 231     |  |

| POLICE         | Pa  | rt I  | Pa  | art II |
|----------------|-----|-------|-----|--------|
| DEPARTMENT     | Juv | Adult | Juv | Adult  |
| Dininganing    |     |       |     |        |
| Pleasant Grove | 4   | 8     | 10  | 65     |
| Prattville     | 55  | 118   | 129 | 1106   |
| Priceville     | 2   | 8     | 1   | 148    |
| Prichard       | 26  | 339   | 20  | 1558   |
| Rainbow City   | 0   | 29    | 0   | 121    |
| Rainsville     | 0   | 21    | 1   | 252    |
| Red Bay        | 0   | 10    | 0   | 175    |
| Reform         | 0   | 7     | 2   | 57     |
| Roanoke        | 0   | 29    | 4   | 275    |
| Robertsdale    | 1   | 18    | 12  | 230    |
| Rockford       | 0   | 0     | 0   | 1      |
| Russellville   | 18  | 34    | 42  | 642    |
| Samson         | 1   | 19    | 1   | 145    |
| Saraland       | 25  | 55    | 24  | 329    |
| Satsuma        | 4   | 19    | 3   | 124    |
| Scottsboro     | 56  | 105   | 87  | 969    |
| Selma          | 102 | 297   | 86  | 675    |
| Sheffield      | 18  | 63    | 25  | 1081   |
| Sipsey         | 0   | 0     | 0   | 3      |
| Slocomb        | 0   | 1     | 1   | 42     |
| Snead          | 0   | 0     | 0   | 22     |
| Southside      | 6   | 4     | 7   | 60     |
| Springville    | 1   | 4     | 4   | 67     |
| Stevenson      | 0   | 3     | 1   | 110    |
| Sulligent      | 0   | 0     | 0   | 68     |
| Sumiton        | 0   | 4     | 3   | 326    |
| Sylacauga      | 0   | 102   | 12  | 1047   |
| Talladega      | 24  | 186   | 81  | 1676   |
| Tallassee      | 7   | 42    | 10  | 2.45   |
| Tarrant City   | 5   | 36    | 19  | 583    |
| Thomaston      | 0   | 2     | 0   | 7      |
| Thomasville    | 2   | 8     | 0   | 1      |
| Thorsby        | 0   | 0     | 1   | 60     |
| Town Creek     | 0   | 2     | 0   | 178    |
| Trinity        | 0   | 3     | 1   | 87     |
| Troy           | 25  | 84    | 29  | 447    |
| Trussville     | 0   | 11    | 0   | 202    |
| Tuscaloosa     | 8   | 620   | 8   | 2438   |
| Tuscumbia      | 0   | 31    | 1   | 338    |

Ŷ

| POLICE         | Pa  | rt I  | Pa  | rt II |
|----------------|-----|-------|-----|-------|
| DEPARIMENT     | Juv | Adult | Juv | Adult |
| Tuskegee       | 93  | 190   | 67  | 536   |
| Union Springs  | 0   | 6     | 0   | 128   |
| Uniontown      | 0   | 18    | 0   | 8     |
| Valley         | 12  | 62    | 19  | 219   |
| Vestavia Hills | 10  | 38    | 39  | 450   |
| Warrior        | 0   | 3     | 1   | 156   |
| Weaver         | 0   | 10    | 1   | 103   |
| Wetumpka       | 4   | 33    | 11  | 271   |
| Wilmer         | 0   | 1     | 0   | 15    |
| Winfield       | 0   | 8     | 0   | 155   |
| York           | 2   | 12    | 1   | 58    |

| SHERIFF'S  | Pa          | art I | Pa  | art II      |
|------------|-------------|-------|-----|-------------|
| DEPARIMENT | Juv         | Adult |     | Adult       |
|            |             |       |     | 1 Joint L C |
| Autauga    | 0           | 0     | 0   | 12          |
| Baldwin    | 0           | 84    | . 3 | 254         |
| Barbour    | 1           | 63    | 1   | 184         |
| Blount     | 7           | 62    | 16  | 437         |
| Butler     | 0           | 69    | 0   | 805         |
| Calhoun    | 5           | 145   | 11  | 969         |
| Chambers   | 2           | 41    | 7   | 584         |
| Cherokee   | 5<br>2<br>2 | 65    | i   | 255         |
| Chilton    | õ           | 61    | 0   | 386         |
| Choctaw    | 10          | 60    | 7   | 268         |
| Clarke     | 0           | 0     | ó   | 200         |
| Clay       | 0           | 0     | 0   | 0           |
| Cleburne   | 0           | 32    | 2   | 170         |
| Coffee     | 0           | 81    | 9   | 519         |
| Colbert    | 2           | 77    | 0   | 358         |
| Coosa      | 0           | 25    | 0   | 106         |
| Covington  | 0           | 0     | 0   | 100         |
| Crenshaw   | 0           | 58    | ı   | 187         |
| Cullman    | 17          | 154   | 68  |             |
| Dale       | 0           | 23    |     | 2445        |
| Dallas     | 0           | 23    | 0   | 117         |
| DeKalb     | 0           |       | 0   | 216         |
| Elmore     | 1           | 90    |     | 306         |
|            |             | 133   | 5   | 577         |
| Escambia   | 0           | 101   | 3   | 384         |
| Etowah     | 2           | 132   | 7   | 1153        |
| Fayette    | 1           | 30    | 0   | 225         |
| Franklin   | 1           | 77    | 0   | 428         |
| Geneva     | 0           | 62    | 0   | 322         |
| Greene     | 0           | 33    | 3   | 21          |
| Henry      | 1           | 37    | 0   | 117         |
| Houston    | 2           | 239   | 1   | 1278        |
| Jackson    | 5           | 151   | 3   | 800         |
| Jefferson  | 83          | 367   | 285 | 2069        |
| Lauderdale | 0           | 118   | 4   | 769         |
| Lawrence   | 0           | 104   | 6   | 690         |
| Lee        | 10          | 93    | 5   | 431         |
| Limestone  | 22          | 131   | 20  | 1093        |
| Lowndes    | 1           | 130   | 0   | 412         |
| Macon      | 0           | 42    | 0   | 98          |
| Madison    | 0           | 201   | 0   | 745         |
| Marengo    | 0           | 53    | 0   | 92          |
|            |             |       |     |             |

| SHERIFF'S  | Pa  | rt I  | Pa  | rt II |
|------------|-----|-------|-----|-------|
| DEPARTMENT | Juv | Adult | Juv | Adult |
| Marion     | 0   | 75    | 0   | 344   |
| Marshall   | 1   | 223   | 0   | 1254  |
| Mobile     | 4   | 375   | 2   | 2571  |
| Monroe     | 1   | 181   | 1   | 451   |
| Montgomery | 1   | 188   | 4   | 1103  |
| Morgan     | 0   | 96    | 10  | 1871  |
| Perry      | 0   | 33    | 0   | 101   |
| Pickens    | 0   | 58    | 1   | 190   |
| Pike       | 4   | 51    | 4   | 197   |
| Randolph   | 1   | 55    | 11  | 314   |
| Russell    | 5   | 121   | 7   | 777   |
| Shelby     | 11  | 268   | 29  | 1561  |
| St. Clair  | 0   | 213   | 0   | 526   |
| Sumter     | 0   | 23    | 1   | 64    |
| Talladega  | 2   | 91    | 1   | 555   |
| Tallapoosa | 0   | 74    | 3   | 454   |
| Tuscaloosa | 1   | 154   | 0   | 446   |
| Walker     | 0   | 28    | 0   | 191   |
| Washington | 0   | 4     | 0   | 12    |
| Wilcox     | 0   | 26    | 0   | 106   |
| Winston    | 0   | 98    | 0   | 233   |

|                                | Pa  | rt I  | Pa  | rt II |
|--------------------------------|-----|-------|-----|-------|
| UNIVERSITY                     | Juv | Adult | Juv | Adult |
| AUM                            | 0   | 0     | 0   | 0     |
| Auburn                         | 2   | 17    | 9   | 176   |
| Jacksonville                   |     |       |     |       |
| State                          | 0   | 16    | 7   | 103   |
| Montevallo                     | 0   | 0     | 0   | 10    |
| Troy State                     | 0   | 0     | 0   | 11    |
| University of<br>Alabama       | 3   | 26    | 1   | 80    |
| University of<br>South Alabama | 0   | 2     |     | 44    |

